Geochemistry of Metavolcanics and Granitic Intrusive from Western Margin of Northern Afar Depression, Dallol, Northern Ethiopia

Miruts Hagos^{1*}, Bheemalingeswara K¹, and Jemal Ahmed²

¹Department of Earth Sciences, Mekelle University, P.O. Box 231 Tigray, Ethiopia ²Department of Earth Sciences, Samara University, Samara, Ethiopia

ABSTRACT

The western margin of northern Afar Depression constitutes various rock units of Neoproterozoic basement complex. Major oxide data of metavolcanic and granitoid rock samples from basement complex indicate significant variation in the concentration of major oxides (e.g. Fe_2O_3 , TiO₂, CaO, MgO). Metavolcanic rocks of Dallol demonstrate heterogeneous nature of magma source. The mafic metavolcanics indicate two distinct groups, (i) CaO-enriched and (ii) tholeiitic composition. Another group of magmatic series, the felsic metavolcanic group, shows a co-genetic relationship with the tholeiitic metavolcanics. Granitoids on the other hand have a wider range of SiO_2 (61.5 – 76.65 wt %) and are peraluminous to metaluminous in nature.

Keywords: Geochemistry, Metavolcanics, Granitioids, Dallol, Northern Afar Depression, Ethiopia.

1. INTRODUCTION

The northern tip of Afar Depression/ Dallol area is interestingly comprised of the Neoproterozoic basement complex, Mesozoic sedimentary succession and thick Miocene to Quaternary evaporite deposits (Redfield et al., 2003). The Afar Stratoid and Aden series basalts though are absent in the area are present in the form of dykes and sills (Pagli et al., 2012). The Neoproterozoic basement, which represents part of the Arabian-Nubian Shield, is prevalent on the periphery of the Afar Depression. The Arabian-Nubian Shield covers vast terrain to the north and northwest of the Afar Depression and in eastern Eritrea (Beyene and Abdelsalam, 2005 and references therein). The nearly N-S or NNE-SSW strike direction of the regional penetrative foliation suggests that it was formed during D1 deformation by E-W compression (Alene et al., 1998). Generally, the fabric and nature of deformation of the metamorphic rocks at northern Afar is similar to the 850 Ma Tsaliet and 800-735 Ma Tambien Group rocks of Tigray region (Beyth, 1972; Teklay, 1997; Alene et al., 2006).

1.2. The Western Margin of Dallol Area

Dallol area is always considered as hostile environment. Many people named the area as, awful, hot, and barren desert region. However, the physiographic feature of Dallol area is one of the

Momona Ethiopian Journal of Science (MEJS), V8(2):213-224, 2016 ©CNCS, Mekelle University, ISSN:2220-184X

world's unique terrains consisting of highlands standing well beyond 2500m above sea level and deep water-free basin subsiding to ~146 m below sea level. The plateaus are built on the Neoproterozoic basement complexes with daily temperature ranging from 20-35°C, and average annual rainfall of ~500 mm/year. This environment is a home of many wild animals and birds. On the other hand, the lowland area is filled with more than 1400 m thick encrusted evaporite deposits. It is thought as one of the deepest and hottest spots in Africa with an average daily temperature of ~37°C; during summer (June- August) the temperatures reaches above 52°C on its floor.

1.2.1. Geology of the Dallol Area

Although the northern Afar Depression has been one of few places on earth that imprint a complete record of the volcano-tectonic evolution of a young ocean basin; it, however, lacks extensive geological investigations due to extremely difficult field conditions that have prevented access to the region. Despite the difficulties, few authors (e.g., Abbate et al., 1995; Barberi and Varet 1970, 1975, 1977; Barberi et al., 1972a &b, 1975,1980; Beyene and Abdeselam, 2005, Hagos 2011 and others) have tried to constrain the volcano-tectonic evolution of northern Afar and to lesser extent the geochemical and isotopic signatures of the rift volcanics; but surprisingly, none of the authors addressed the nature of the basement complexes and sedimentary successions of the marginal areas of Dallol Depression.

Most of the geological makeup of northern Ethiopian is represented from the old to the young by the low-grade metavolcano-sedimentary sequences, Paleo-Mesozoic sedimentary successions and Cenozoic volcano-sedimentary sequences. However, these rocks are found spatially distributed/isolated throughout the regions. It is only in the western Afar margin where most of these successions found one overlying the other. The geology of the western Afar margins is of great interest because it may represent the complete sequence of rocks spanning from the Late Proterozoic to the present (Hagos 2011). The ~3000 m-thick fault-scarps constitute the three genetically distinct and tectonically disturbed rock families. The upper part of the scarp constitutes the basement rocks. The lower part on the other hand is covered by the Mesozoic sedimentary rocks and in places the older basement rocks.

The geological formations of the western Afar margin and surrounding plateaus can be therefore, divided into two broad divisions (Barberi et al., 1972a): (1) Pre-rift complexes and (2) Syn-rift volcano-sedimentary rocks.

1.2.1.1. Pre-rift complexes

These complexes consist of the Neoproterozoic crystalline basement rocks (Arabian-Nubian Shield), and the Paleozoic–Mesozoic sedimentary sequences, which are exposed along the peripheries and plateaus surrounding the northern Afar Depression (Kazmin et al., 1978; Vail, 1985) (Fig 1). The Arabian–Nubian Shield (ANS) also called the 'low-grade basement complex' covers a wide zone to the western and central parts of the marginal areas. The ANS are overlain by thick successions of Mesozoic and in some places by Paleozoic sedimentary rocks and Tertiary volcanic rocks. The oldest clastic sediments (Lower Sandstone) are generally early Triassic or possibly Permian overlying the basement complexes, with younger formations (Upper Sandstone) extending into the early Cretaceous (Bosworth et al., 2005). These Mesozoic sedimentary successions correspond to a major transgressive–regressive cycle, which has been assigned to the Adigrat–Amba-Aradom formations. The Mesozoic sedimentary rocks of the western (Ethiopian) Plateau comprise early Jurassic Adigrat Sandstone, middle–late Jurassic Antalo Supersequence and Agulae shale, and early–middle Cretaceous Amba-Aradom Formation (Varet and Gasse, 1978; Tefera et al., 1996; Bosellini et al., 1997).

1.2.1.2. Syn-rift volcano-sedimentary successions

Following the southward propagation of the Red Sea rift to the Nubian plate, Series of syn-rift volcano-sedimentary sequences are deposited along the newly developing basins (Fig 1). Because of the unique physiographic feature, the western margin of northern Afar Depression hosts lacustrine deposits of Quaternary - Miocene volcano-sedimentary rocks. Significant shallow water sedimentary rocks were deposited along the newly developed grabens (i.e., Dallol Depression) between ~12 and 1 Ma (Beyene and Abdelsalam, 2005, and references therein). Evaporites and lacustrine sedimentary rocks of several hundred m thick cover the Dallol Depression in the north (Varet and Gasse, 1978).

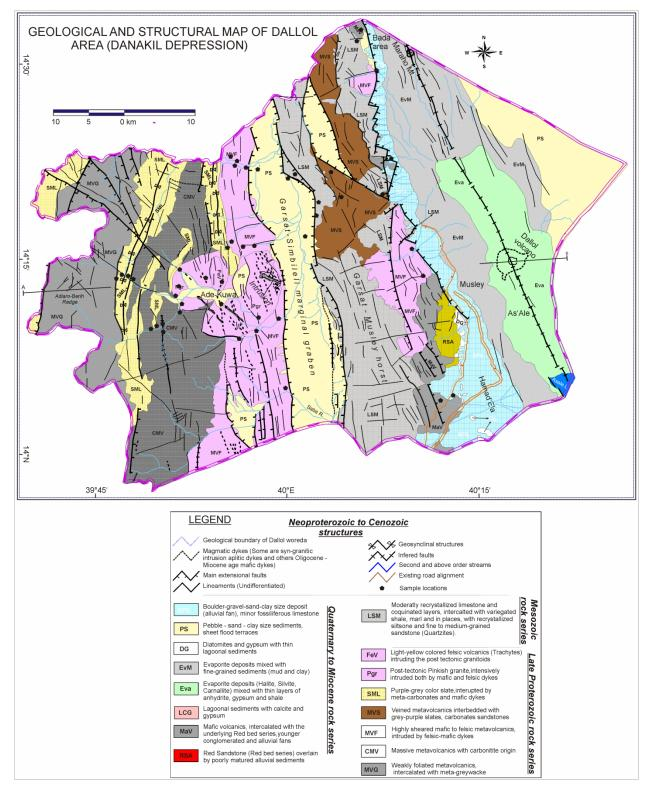


Figure 1. Detailed geological, structural and rock sample location map of Dallol area. Rock samples are indicated by the solid circles (After Hagos et al., 2016).

2. METHODOLGY

Out of 45 rock samples were collected from metavolcanics, metavolcaniclasts, phyllites, slates, laterites, basalts, and rhyolites, 32 from metavolcanics, volcanics and granite were selected for the study and geochemical analysis. Among the 32 samples, 15 belong to metavolcanics, 6 from younger volcanics, and 11 samples from the granitic plutons. Rock samples were crushed and milled at the Department of Earth Sciences, Mekelle University, to produce fine powders for the purpose of geochemical analysis. 32 rock powders, each weighing about 50 gm, were sent to Johannesburg University, South Africa, for major and minor oxide analysis (SiO₂, TiO₂, Al₂O₃, Fe₂O₃, MnO, MgO, CaO, Na₂O, K₂O, and P₂O₅) using wavelength-dispersive X-Ray Fluorescence (XRF) Spectrometer (Philips PW 2400). All the sample powders were calcined/ heated and borate fused. 1.2 g of powdered rock was mixed with 6 g of lithium tetra-borate to prepare fused pellets for the major oxides analyses. Internationally certified rock reference materials of different compositions (i.e., Serpentine UB-N, Granite GSR-1, Andesite GSR-2, Basalt GSR-3, Sandstone GSR-4, Shale GSR-5, Limestone GSR-6) were used as control samples. The geochemical data is presented in table 1.

3. RESULTS AND DISCUSSION

3.1. Geochemistry of Metavolcanics and Granitoids

The general characteristics of the Dallol metavolcanic and granitoids are illustrated in the total alkali-silica (TAS) classifications of Le Bas et al. (1986) and Cox et al. (1979) (Fig 2). In this classification, the rocks with the exception of few samples are sub-alkaline in nature. All the analyzed rocks have SiO₂ contents ranging from 36.9 to 76.65 wt% and also show a wide range in concentrations of other major and minor element oxides. Some of the Dallol mafic metavolcanics have exceptionally very high CaO (4.79 to 19.92 wt%) and low TiO₂, MgO and Fe₂O₃ contents (Fig 3).

The Dallol granitoides on the other hand are subalkaline in nature and plotted on the granite and granodiorite fields (Fig 2b). They all display a bulk medium to high-K calc alkaline trend and strong affinity towards the metaluminous and to some extent peraluminous character with SiO_2 contents ranging from 61.5 – 76.65 wt% (Fig 4a &b, Table 1). They show mild Fe-enrichment, similar to calc-alkaline volcanic rocks. As Asrat (2003) indicated, most of the northern Ethiopian granitoids are characterized by highly peraluminous with some affinity towards metaluminous

Metavolcanic rocks Number of the second	Sample	Rock type	Latitude	Longitude	SiO ₂	TiO ₂	Al ₂ O ₃	(Fe ₂ O ₃) ^T	MnO	MgO	CaO	Na ₂ O	K ₂ O	P2O5	LOI	SUM
$ \begin{array}{c c c c c c c c c c c c c c c c c c c $	no		(N)	(E)												
$ \begin{array}{cccccccccccccccccccccccccccccccccccc$	Metavolcanic rocks															
DL-03a Mafic MV 14°13'10" 39°46'52" 48.17 1.01 16.84 9.09 0.16 8.14 4.79 5.56 0.08 0.17 6.78 100.79 DL-04 Tuff 14°13'10" 39°46'56" 65.18 0.63 1.44 1.577 0.05 1.66 3.28 1.19 3.15 0.13 4.99 100.43 DL-11 Carb. MV 14°09'34" 39°50'15" 38.62 0.63 16.00 7.98 0.16 2.03 19.92 2.49 0.48 0.15 11.84 100.29 DL-13 Mafic MV 14°0'149" 39°51'49" 48.97 0.70 20.45 9.74 0.17 3.53 7.78 5.52 0.61 0.37 1.66 100.13 DL-19 Mafic MV 14°12'45" 39°55'57" 36.90 0.70 12.78 9.31 0.36 5.59 17.23 2.01 0.53 1.04 0.11 2.28 100.43 DL-350 fixt Mafic MV 14°15'44" 39°56'57" 36.90 0.52 12.53 7.98 0.22 <td>DL-01a</td> <td>Felsic MV</td> <td></td> <td>39°48'6"</td> <td></td> <td>0.65</td> <td></td> <td>3.22</td> <td>-</td> <td>1.15</td> <td></td> <td>5.61</td> <td>1.81</td> <td>0.21</td> <td></td> <td>100.41</td>	DL-01a	Felsic MV		39°48'6"		0.65		3.22	-	1.15		5.61	1.81	0.21		100.41
$ \begin{array}{cccccccccccccccccccccccccccccccccccc$	DL-02	Int. MV	14°12'58"	39°46'45"	54.78	0.97	15.83	6.83	0.10	4.21	5.66	5.47	0.68	0.20	5.92	100.65
$ \begin{array}{c c c c c c c c c c c c c c c c c c c $	DL-03a	Mafic MV	14°13'7"	39°46'52"	48.17	1.01	16.84	9.09	0.16	8.14	4.79	5.56	0.08	0.17	6.78	100.79
DL-11 Carb. MV 14°09°34" 39°69°15" 38.62 0.63 16.00 7.98 0.16 2.03 19.92 2.49 0.48 0.15 11.84 100.29 DL-13 Mafic MV 14°09°11" 39°49°26" 52.76 1.02 17.84 8.86 0.17 3.53 7.78 5.52 0.61 0.37 1.66 100.13 DL-15 Mafic MV 14°10'49" 39°55'6" 49.45 0.70 13.78 9.31 0.36 5.59 17.23 2.01 0.53 0.20 2.18 100.35 DL-30 Garko MV 14°15'34" 39°55'73" 36.90 0.50 12.53 7.98 0.22 3.63 19.76 2.63 0.29 0.13 14.60 9.15 DL-30 Mafic MV 14°15'34" 39°55'32" 48.61 0.59 12.76 9.26 0.15 8.42 12.77 3.10 0.31 0.22 3.08 99.28 DL-35 Int MV 14°18'55" 39°56'16" 59.74 0.60 15.26 6.40 0.15 2.26 4.96 <td>DL-04a</td> <td>Tuff</td> <td>14°13'10"</td> <td>39°46'56"</td> <td>65.18</td> <td>0.63</td> <td>14.41</td> <td>5.77</td> <td>0.05</td> <td></td> <td>3.28</td> <td></td> <td></td> <td>0.13</td> <td>4.99</td> <td>100.43</td>	DL-04a	Tuff	14°13'10"	39°46'56"	65.18	0.63	14.41	5.77	0.05		3.28			0.13	4.99	100.43
DL-13 Mafic MV 14'09'11" 39'49'26" 52.76 1.02 17.84 8.86 0.17 3.53 7.78 5.52 0.61 0.37 1.66 100.13 DL-13 Mafic MV 14'10'49" 39'51'49" 48.97 0.70 20.45 9.74 0.17 3.69 12.12 2.55 0.54 0.33 0.20 2.18 100.23 DL-19d Mafic MV 14'012'43" 39'55'6" 49.45 0.70 1.378 9.31 0.36 5.59 17.13 3.63 0.20 1.31 14.00 99.15 DL-30 Mafic MV 14'01'34" 39'56'57" 61.90 0.59 1.276 9.26 0.15 8.42 1.277 3.10 0.31 0.22 3.08 9.928 DL-35 Int. MV 14'212'4" 39'56'16" 59.74 0.60 15.26 6.40 0.15 2.26 4.96 3.41 1.21 0.14 5.76 9.88 DL-30 Mafic MV 14'9'18'14" 40'0'30'1" 74.08 0.35 12.28 2.68 0.13 2.17<	DL-09	Tuff	14°13'14"	39°47'17"	61.37	0.71	18.12	4.49	-	2.35		1.91	7.25	0.37	3.06	100.49
DL-15 Mafic MV 14*10*49" 39*51*49" 48.97 0.70 20.45 9.74 0.17 3.69 12.21 2.55 0.54 0.32 0.89 100.23 DL-19 Mafic MV 14*12*45" 39*55'6" 49.45 0.70 13.78 9.31 0.36 5.59 17.23 2.01 0.53 0.20 2.18 101.35 DL-20 Felsic MV 14*015'34" 39*55'57" 36.90 0.50 12.53 7.98 0.22 3.63 19.76 2.63 0.29 0.13 14.60 99.15 DL-35b Int. MV 14*15'34" 39*55'32" 48.61 0.59 12.76 9.26 0.15 8.42 12.77 3.10 0.31 0.22 3.08 99.28 DL-35b Int. MV 14*18*35" 40*03'01" 74.48 0.35 12.28 2.68 0.13 2.17 1.17 4.01 2.40 0.08 1.02 100.36 DL-39 Felsic MV 14*18*18" 4007'39" 47.01 1.18 14.11 8.83 0.17 3.95 1.08	DL-11	Carb. MV	14°09'34"	39°50'15"	38.62	0.63	16.00	7.98	0.16	2.03	19.92	2.49	0.48	0.15	11.84	100.29
DL-19d Mafic MV 14*12*45" 39*55*6" 49.45 0.70 13.78 9.31 0.36 5.59 17.23 2.01 0.53 0.20 2.18 101.35 DL-20 Felsic MV 14*015*4" 39*55*57" 61.98 0.52 17.11 6.32 0.12 2.06 5.14 3.80 1.04 0.11 2.28 100.48 DL-30 Mafic MV 14*15*4" 39*55*32" 48.61 0.59 12.76 9.26 0.15 8.42 12.77 3.10 0.31 0.22 3.08 99.28 DL-35 Int.MV 14*15*4" 39*56*16" 59.74 0.60 15.26 6.40 0.15 2.26 4.96 3.41 1.21 0.14 5.76 9.88 DL-30 Mafic MV 14*12*18" 40*07*39" 47.01 1.18 14.11 8.83 0.17 3.96 10.88 1.98 0.31 1.02 100.60 DL-40 Mafic MV 14*12*48" 39*6*6* <	DL-13	Mafic MV	14°09'11"	39°49'26"	52.76	1.02	17.84	8.86	0.17	3.53	7.78	5.52	0.61	0.37	1.66	100.13
DL-20 Felsic MV 14°04'38" 39°50'59" 61.98 0.52 17.11 6.32 0.12 2.06 5.14 3.80 1.04 0.11 2.28 100.48 DL-31b Carb. MV 14°15'34" 39°56'57" 36.90 0.50 12.76 9.26 0.15 8.42 12.77 3.10 0.31 0.22 3.08 9.28 DL-35b Int. MV 14°15'44" 39°56'16" 59.74 0.60 15.26 6.40 0.15 2.26 4.96 3.41 1.21 0.14 5.76 9.988 DL-39 Felsic MV 14°19'18" 40°07'39" 47.01 1.18 14.11 8.83 0.17 3.96 1.88 1.98 0.81 0.21 11.61 100.75 Mafic sill 14°12'13" 39°47'6" 52.09 2.25 14.20 13.61 0.21 4.84 8.39 3.00 0.54 0.37 1.09 100.60 DL-40 Mafic Sill 14°12'48" 39°55'6"	DL-15	Mafic MV	14°10'49"	39°51'49"	48.97	0.70	20.45	9.74	0.17	3.69	12.21	2.55	0.54	0.32	0.89	100.23
DL-31b Carb. MV 14°15'34" 39°56'57" 36.90 0.50 12.53 7.98 0.22 3.63 19.76 2.63 0.29 0.13 14.60 99.15 DL-33 Mafic MV 14°15'44" 39°55'32" 48.61 0.59 12.76 9.26 0.15 8.42 12.77 3.10 0.31 0.22 3.08 99.28 DL-35b Int. MV 14°22'4" 39°56'16" 59.74 0.60 15.26 6.40 0.15 2.26 4.96 3.41 1.21 0.14 5.76 99.88 DL-30 Felsic MV 14°18'13" 40°07'39" 47.01 1.18 14.11 8.83 0.17 3.96 10.88 1.98 0.81 0.21 11.61 100.75 Mafic MV 14°13'13" 39°47'6" 52.09 2.25 14.20 13.61 0.21 4.84 8.39 3.00 0.54 0.37 1.09 100.60 DL-10 Basalt 14°12'48" 39°48'13" 48.41 3.70 14.10 16.03 0.24 5.71 9.53 2.98 <td>DL-19d</td> <td>Mafic MV</td> <td>14°12'45"</td> <td>39°55'6"</td> <td>49.45</td> <td>0.70</td> <td>13.78</td> <td>9.31</td> <td>0.36</td> <td>5.59</td> <td>17.23</td> <td>2.01</td> <td>0.53</td> <td>0.20</td> <td>2.18</td> <td>101.35</td>	DL-19d	Mafic MV	14°12'45"	39°55'6"	49.45	0.70	13.78	9.31	0.36	5.59	17.23	2.01	0.53	0.20	2.18	101.35
DL-33 Mafic MV 14°15'44" 39°55'32" 48.61 0.59 12.76 9.26 0.15 8.42 12.77 3.10 0.31 0.22 3.08 99.28 DL-35 Int. MV 14°22'4" 39°56'16" 59.74 0.60 15.26 6.40 0.15 2.26 4.96 3.41 1.21 0.14 5.76 99.88 DL-39 Felsic MV 14°18'55" 40°07'39" 47.01 1.18 14.11 8.83 0.17 3.96 10.88 1.98 0.81 0.21 11.61 100.75 Mafic sill 14°13'13" 39°47'6" 52.09 2.25 14.20 13.61 0.21 4.84 8.39 3.00 0.54 0.37 1.09 100.60 DL-10 Basalt 14°12'48" 39°55'6" 50.49 2.98 12.91 14.74 0.22 4.65 7.87 3.67 0.68 0.36 1.90 100.47 DL-20 Mafic Dyke 14°10'5" 39°55'6" 50.49 2.98 12.91 14.74 0.22 4.65 1.787 3.67 <td>DL-20</td> <td>Felsic MV</td> <td>14°04'38"</td> <td>39°59'59"</td> <td>61.98</td> <td>0.52</td> <td>17.11</td> <td>6.32</td> <td>0.12</td> <td>2.06</td> <td>5.14</td> <td>3.80</td> <td>1.04</td> <td>0.11</td> <td>2.28</td> <td>100.48</td>	DL-20	Felsic MV	14°04'38"	39°59'59"	61.98	0.52	17.11	6.32	0.12	2.06	5.14	3.80	1.04	0.11	2.28	100.48
$ \begin{array}{cccccccccccccccccccccccccccccccccccc$	DL-31b	Carb. MV	14°15'34"	39°56'57"	36.90	0.50	12.53	7.98	0.22	3.63	19.76	2.63	0.29	0.13	14.60	99.15
$ \begin{array}{c ccccccccccccccccccccccccccccccccccc$	DL-33	Mafic MV	14°15'44"	39°55'32"	48.61	0.59	12.76	9.26	0.15	8.42	12.77	3.10	0.31	0.22	3.08	99.28
DL-40a Mafic MV 14°19'18" 40°07'39" 47.01 1.18 14.11 8.83 0.17 3.96 10.88 1.98 0.81 0.21 11.61 100.75 Mafic sill-dyke DL-07 Mafic sill 14°13'13" 39°47'6" 52.09 2.25 14.20 13.61 0.21 4.84 8.39 3.00 0.54 0.37 1.09 100.60 DL-10 Basalt 14°12'48" 39°47'6" 52.09 2.25 14.20 13.61 0.21 4.84 8.39 3.00 0.54 0.37 1.09 100.60 DL-19a Mafic Dyke 14°12'48" 39°55'6" 50.49 2.98 12.91 14.74 0.22 4.65 7.87 3.67 0.68 0.36 1.90 100.47 DL-22 Mafic Dyke 14°13'6" 40°10'52" 44.26 3.10 14.14 12.58 0.15 4.27 10.79 1.71 0.15 0.44 8.10 99.70 DL-46 Mafic Dyke	DL-35b	Int. MV	14°22'4"	39°56'16"	59.74	0.60	15.26	6.40	0.15	2.26	4.96	3.41	1.21	0.14	5.76	99.88
Mafic sill-dyke Level Level <thlevel< th=""> Level <thlevel< th=""></thlevel<></thlevel<>	DL-39	Felsic MV	14°18'55"	40°03'01"	74.08	0.35	12.28	2.68	0.13	2.17	1.17	4.01	2.40	0.08	1.02	100.36
$ \begin{array}{c ccccccccccccccccccccccccccccccccccc$	DL-40a	Mafic MV	14°19'18"	40°07'39"	47.01	1.18	14.11	8.83	0.17	3.96	10.88	1.98	0.81	0.21	11.61	100.75
$ \begin{array}{c ccccccccccccccccccccccccccccccccccc$	Mafic sil	ll-dyke														
$ \begin{array}{c ccccccccccccccccccccccccccccccccccc$	DL-07	Mafic sill	14°13'13"	39°47'6"	52.09	2.25	14.20	13.61	0.21	4.84	8.39	3.00	0.54	0.37	1.09	100.60
DL-22 Mafic Dyke 14°10'5" 39°59'43" 46.74 3.55 12.73 18.06 0.23 5.21 8.96 2.71 0.89 0.34 1.24 100.65 DL-45 Mafic Dyke 14°13'6" 40°10'52" 44.26 3.10 14.14 12.58 0.15 4.27 10.79 1.71 0.15 0.44 8.10 99.70 DL-46 Mafic Dyke 14°04'1" 40°13'10" 48.99 1.97 14.93 15.34 0.24 5.56 10.58 2.67 0.35 0.27 0.26 101.16 Granitoids 14°11'23" 39°51'45" 69.87 0.30 17.02 1.96 - 0.57 1.73 3.17 4.18 0.14 1.44 100.37 DL-16 Fine Granite 14°11'23" 39°51'50" 66.84 0.62 15.66 3.56 0.05 1.38 2.84 4.08 4.19 0.21 0.54 99.96 DL-19b Apilitic Dyke 14°02'45" 39°55'6" 76.65 - 14.35 0.49 - 0.06	DL-10	Basalt	14°12'48"	39°48'13"	48.41	3.70	14.10	16.03	0.24	5.71	9.53	2.98	0.58	0.53	0.08	101.88
DL-45 Mafic Dyke 14°13'6" 40°10'52" 44.26 3.10 14.14 12.58 0.15 4.27 10.79 1.71 0.15 0.44 8.10 99.70 DL-46 Mafic Dyke 14°04'1" 40°13'10" 48.99 1.97 14.93 15.34 0.24 5.56 10.58 2.67 0.35 0.27 0.26 101.16 Granitoids DL-16 Fine Granite 14°11'5" 39°51'45" 69.87 0.30 17.02 1.96 - 0.57 1.73 3.17 4.18 0.14 1.44 100.37 DL-16 Fine Granite 14°11'23" 39°51'45" 69.87 0.30 17.02 1.96 - 0.57 1.73 3.17 4.18 0.14 1.44 100.37 DL-17 Coarse Granite 14°11'23" 39°55'6" 76.65 - 14.35 0.49 - 0.06 0.71 7.02 0.88 - 0.33 100.48 DL-19c Granodiorite 14°12'45" 39°55'6" 63.61 0.89 15.41 4.75 0.04	DL-19a	Mafic Dyke	14°12'45"	39°55'6"	50.49	2.98	12.91	14.74	0.22	4.65	7.87	3.67	0.68	0.36	1.90	100.47
DL-46 Mafic Dyke 14°04'1" 40°13'10" 48.99 1.97 14.93 15.34 0.24 5.56 10.58 2.67 0.35 0.27 0.26 101.16 Granitoids DL-16 Fine Granite 14°11'5" 39°51'45" 69.87 0.30 17.02 1.96 - 0.57 1.73 3.17 4.18 0.14 1.44 100.37 DL-16 Fine Granite 14°11'23" 39°51'50" 66.84 0.62 15.66 3.56 0.05 1.38 2.84 4.08 4.19 0.21 0.54 99.96 DL-19b Apilitic Dyke 14°12'45" 39°55'6" 76.65 - 14.35 0.49 - 0.06 0.71 7.02 0.88 - 0.33 100.48 DL-19c Granodiorite 14°12'45" 39°55'6" 63.61 0.89 15.41 4.75 0.04 2.30 3.73 4.10 3.21 0.43 0.69 99.17 DL-23 Apilitic Dyke 14°09'56" 39°57'55" 68.34 0.43 16.36 2.53 -	DL-22	Mafic Dyke	14°10'5"	39°59'43"	46.74	3.55	12.73	18.06	0.23	5.21	8.96	2.71	0.89	0.34	1.24	100.65
GranitoidsDL-16Fine Granite $14^{\circ}11^{\circ}5^{\circ}$ $39^{\circ}51^{\circ}45^{\circ}$ 69.87 0.30 17.02 1.96 $ 0.57$ 1.73 3.17 4.18 0.14 1.44 100.37 DL-17Coarse Granite $14^{\circ}11^{\circ}23^{\circ}$ $39^{\circ}51^{\circ}50^{\circ}$ 66.84 0.62 15.66 3.56 0.05 1.38 2.84 4.08 4.19 0.21 0.54 99.96 DL-19bApilitic Dyke $14^{\circ}12^{\circ}45^{\circ}$ $39^{\circ}55^{\circ}6^{\circ}$ 76.65 $ 14.35$ 0.49 $ 0.06$ 0.71 7.02 0.88 $ 0.33$ 100.48 DL-19bApilitic Dyke $14^{\circ}02^{\circ}45^{\circ}$ $39^{\circ}55^{\circ}6^{\circ}$ 63.61 0.89 15.41 4.75 0.04 2.30 3.73 4.10 3.21 0.43 0.69 99.17 DL-23Apilitic Dyke $14^{\circ}09^{\circ}56^{\circ}$ $39^{\circ}57^{\circ}5^{\circ}$ 63.61 0.89 15.41 4.75 0.04 2.30 3.73 4.10 3.21 0.43 0.69 99.17 DL-23Apilitic Dyke $14^{\circ}09^{\circ}56^{\circ}$ $39^{\circ}57^{\circ}5^{\circ}$ 68.34 0.43 16.36 2.53 $ 0.17$ 1.09 5.15 3.49 $ 0.90$ 100.03 DL-24aCoarse Granite $14^{\circ}10^{\circ}4^{\circ}$ $39^{\circ}57^{\circ}5^{\circ}$ 64.26 0.91 15.65 4.21 1.92 3.66 4.19 <td>DL-45</td> <td>Mafic Dyke</td> <td>14°13'6"</td> <td>40°10'52"</td> <td>44.26</td> <td>3.10</td> <td>14.14</td> <td>12.58</td> <td>0.15</td> <td>4.27</td> <td>10.79</td> <td>1.71</td> <td>0.15</td> <td>0.44</td> <td>8.10</td> <td>99.70</td>	DL-45	Mafic Dyke	14°13'6"	40°10'52"	44.26	3.10	14.14	12.58	0.15	4.27	10.79	1.71	0.15	0.44	8.10	99.70
DL-16Fine Granite $14^{\circ}11^{\circ}5^{\circ}$ $39^{\circ}51^{\circ}45^{\circ}$ 69.87 0.30 17.02 1.96 $ 0.57$ 1.73 3.17 4.18 0.14 1.44 100.37 DL-17Coarse Granite $14^{\circ}11^{\circ}23^{\circ}$ $39^{\circ}51^{\circ}50^{\circ}$ 66.84 0.62 15.66 3.56 0.05 1.38 2.84 4.08 4.19 0.21 0.54 99.96 DL-19bApilitic Dyke $14^{\circ}12^{\circ}45^{\circ\circ}$ $39^{\circ}55^{\circ}6^{\circ\circ}$ 76.65 $ 14.35$ 0.49 $ 0.06$ 0.71 7.02 0.88 $ 0.33$ 100.48 DL-19cGranodiorite $14^{\circ}02^{\circ}45^{\circ\circ}$ $39^{\circ}55^{\circ}6^{\circ\circ}$ 63.61 0.89 15.41 4.75 0.04 2.30 3.73 4.10 3.21 0.43 0.69 99.17 DL-23Apilitic Dyke $14^{\circ}09^{\circ}56^{\circ\circ}$ $39^{\circ}57^{\circ}57^{\circ}$ 63.61 0.89 15.41 4.75 0.04 2.30 3.73 4.10 3.21 0.43 0.69 99.17 DL-23Apilitic Dyke $14^{\circ}09^{\circ}56^{\circ\circ}$ $39^{\circ}57^{\circ}57^{\circ}$ 68.34 0.43 16.36 2.53 $ 0.17$ 1.09 5.15 3.49 $ 0.90$ 100.03 DL-24aCoarse Granite $14^{\circ}10^{\circ}4^{\circ}$ $39^{\circ}57^{\circ}57^{\circ}$ 64.26 0.91 15.65 4.21 1.92 3.66 4.19 3.50 0.32 0.88 99.48 DL-25Fine Granite $14^{\circ}11^{\circ}6^{\circ$	DL-46	Mafic Dyke	14°04'1"	40°13'10"	48.99	1.97	14.93	15.34	0.24	5.56	10.58	2.67	0.35	0.27	0.26	101.16
DL-17Coarse Granite $14^{\circ}11^{\circ}23^{\circ}$ $39^{\circ}51^{\circ}50^{\circ}$ 66.84 0.62 15.66 3.56 0.05 1.38 2.84 4.08 4.19 0.21 0.54 99.96 DL-19bApilitic Dyke $14^{\circ}12^{\circ}45^{\circ}$ $39^{\circ}55^{\circ}6^{\circ}$ 76.65 - 14.35 0.49 - 0.06 0.71 7.02 0.88 - 0.33 100.48 DL-19cGranodiorite $14^{\circ}12^{\circ}45^{\circ}$ $39^{\circ}55^{\circ}6^{\circ}$ 63.61 0.89 15.41 4.75 0.04 2.30 3.73 4.10 3.21 0.43 0.69 99.17 DL-23Apilitic Dyke $14^{\circ}09^{\circ}56^{\circ}$ $39^{\circ}59^{\circ}28^{\circ}$ 73.24 0.14 14.21 1.65 - 0.17 1.09 5.15 3.49 - 0.90 100.03 DL-24aCoarse Granite $14^{\circ}10^{\circ}4^{\circ}$ $39^{\circ}57^{\circ}55^{\circ}$ 68.34 0.43 16.36 2.53 - 0.83 2.58 4.60 3.93 0.12 0.59 100.31 DL-24bGranodiorite $14^{\circ}10^{\circ}4^{\circ}$ $39^{\circ}57^{\circ}55^{\circ}$ 64.26 0.91 15.65 4.21 1.92 3.66 4.19 3.50 0.32 0.88 99.48 DL-25Fine Granite $14^{\circ}11^{\circ}6^{\circ}$ $39^{\circ}57^{\circ}57^{\circ}$ 61.47 1.08 15.46 5.65 0.08 2.89 4.41 4.01 2.93 0.54 0.60 99.12 DL-26Granodiorite $14^{\circ}13^{\circ}44^{\circ}$ 39°	Granitoio	ds														
DL-19b Apilitic Dyke 14°12'45" 39°55'6" 76.65 - 14.35 0.49 - 0.06 0.71 7.02 0.88 - 0.33 100.48 DL-19c Granodiorite 14°12'45" 39°55'6" 63.61 0.89 15.41 4.75 0.04 2.30 3.73 4.10 3.21 0.43 0.69 99.17 DL-23 Apilitic Dyke 14°09'56" 39°59'28" 73.24 0.14 14.21 1.65 - 0.17 1.09 5.15 3.49 - 0.90 100.03 DL-24a Coarse Granite 14°10'4" 39°57'55" 68.34 0.43 16.36 2.53 - 0.83 2.58 4.60 3.93 0.12 0.59 100.31 DL-24b Granodiorite 14°10'4" 39°57'55" 64.26 0.91 15.65 4.21 1.92 3.66 4.19 3.50 0.32 0.88 99.48 DL-25 Fine Granite 14°11'6" 39°57'37" 61.47 1.08 15.46 5.65 0.08 2.89 4.41 4	DL-16	Fine Granite	14°11'5"	39°51'45"	69.87	0.30	17.02	1.96	-	0.57	1.73	3.17	4.18	0.14	1.44	100.37
DL-19c Granodiorite 14°12'45" 39°55'6" 63.61 0.89 15.41 4.75 0.04 2.30 3.73 4.10 3.21 0.43 0.69 99.17 DL-23 Apilitic Dyke 14°09'56" 39°59'28" 73.24 0.14 14.21 1.65 - 0.17 1.09 5.15 3.49 - 0.90 100.03 DL-24a Coarse Granite 14°10'4" 39°57'55" 68.34 0.43 16.36 2.53 - 0.83 2.58 4.60 3.93 0.12 0.59 100.03 DL-24b Granodiorite 14°10'4" 39°57'55" 64.26 0.91 15.65 4.21 1.92 3.66 4.19 3.50 0.32 0.88 99.48 DL-25 Fine Granite 14°11'6" 39°57'37" 61.47 1.08 15.46 5.65 0.08 2.89 4.41 4.01 2.93 0.54 0.60 99.12 DL-26 Granodiorite 14°13'44" 39°51'43" 70.04 0.35 15.24 2.06 - 0.54 1.70 <	DL-17	Coarse Granite	14°11'23"	39°51'50"	66.84	0.62	15.66	3.56	0.05	1.38	2.84	4.08	4.19	0.21	0.54	99.96
DL-23Apilitic Dyke14°09'56"39°59'28"73.240.1414.211.65-0.171.095.153.49-0.90100.03DL-24aCoarse Granite14°10'4"39°57'55"68.340.4316.362.53-0.832.584.603.930.120.59100.31DL-24bGranodiorite14°10'4"39°57'55"64.260.9115.654.211.923.664.193.500.320.8899.48DL-25Fine Granite14°11'6"39°55'2"70.810.3212.503.670.100.171.463.295.03-1.7999.14DL-26Granodiorite14°12'25"39°51'37"61.471.0815.465.650.082.894.414.012.930.540.6099.12DL-27aFine Granite14°13'44"39°51'43"70.040.3515.242.06-0.541.704.374.060.100.9599.42	DL-19b	Apilitic Dyke	14°12'45"	39°55'6"	76.65	-	14.35	0.49	-	0.06	0.71	7.02	0.88	-	0.33	100.48
DL-24a Coarse Granite 14°10'4" 39°57'55" 68.34 0.43 16.36 2.53 - 0.83 2.58 4.60 3.93 0.12 0.59 100.31 DL-24b Granodiorite 14°10'4" 39°57'55" 64.26 0.91 15.65 4.21 1.92 3.66 4.19 3.50 0.32 0.88 99.48 DL-25 Fine Granite 14°11'6" 39°57'55" 64.26 0.91 15.65 4.21 1.92 3.66 4.19 3.50 0.32 0.88 99.48 DL-25 Fine Granite 14°11'6" 39°55'2" 70.81 0.32 12.50 3.67 0.10 0.17 1.46 3.29 5.03 - 1.79 99.14 DL-26 Granodiorite 14°12'25" 39°51'37" 61.47 1.08 15.46 5.65 0.08 2.89 4.41 4.01 2.93 0.54 0.60 99.12 DL-27a Fine Granite 14°13'44" 39°51'43"	DL-19c	Granodiorite	14°12'45"	39°55'6"	63.61	0.89	15.41	4.75	0.04	2.30	3.73	4.10	3.21	0.43	0.69	99.17
DL-24b Granodiorite 14°10'4" 39°57'55" 64.26 0.91 15.65 4.21 1.92 3.66 4.19 3.50 0.32 0.88 99.48 DL-25 Fine Granite 14°11'6" 39°55'2" 70.81 0.32 12.50 3.67 0.10 0.17 1.46 3.29 5.03 - 1.79 99.14 DL-26 Granodiorite 14°12'25" 39°51'37" 61.47 1.08 15.46 5.65 0.08 2.89 4.41 4.01 2.93 0.54 0.60 99.12 DL-27a Fine Granite 14°13'44" 39°51'43" 70.04 0.35 15.24 2.06 - 0.54 1.70 4.37 4.06 0.10 0.95 99.42	DL-23	Apilitic Dyke	14°09'56"	39°59'28"	73.24	0.14	14.21	1.65	-	0.17	1.09	5.15	3.49	-	0.90	100.03
DL-25 Fine Granite 14°11'6" 39°55'2" 70.81 0.32 12.50 3.67 0.10 0.17 1.46 3.29 5.03 - 1.79 99.14 DL-26 Granodiorite 14°12'25" 39°51'37" 61.47 1.08 15.46 5.65 0.08 2.89 4.41 4.01 2.93 0.54 0.60 99.12 DL-27a Fine Granite 14°13'44" 39°51'43" 70.04 0.35 15.24 2.06 - 0.54 1.70 4.37 4.06 0.10 0.95 99.42	DL-24a	Coarse Granite	14°10'4"	39°57'55"	68.34	0.43	16.36	2.53	-	0.83	2.58	4.60	3.93	0.12	0.59	100.31
DL-26 Granodiorite 14°12'25'' 39°51'37'' 61.47 1.08 15.46 5.65 0.08 2.89 4.41 4.01 2.93 0.54 0.60 99.12 DL-27a Fine Granite 14°13'44'' 39°51'43'' 70.04 0.35 15.24 2.06 - 0.54 1.70 4.37 4.06 0.10 0.95 99.42	DL-24b	Granodiorite	14°10'4"	39°57'55"	64.26	0.91	15.65	4.21		1.92	3.66	4.19	3.50	0.32	0.88	99.48
DL-27a Fine Granite 14°13'44" 39°51'43" 70.04 0.35 15.24 2.06 - 0.54 1.70 4.37 4.06 0.10 0.95 99.42	DL-25	Fine Granite	14°11'6"	39°55'2"	70.81	0.32	12.50	3.67	0.10	0.17	1.46	3.29	5.03	-	1.79	99.14
	DL-26	Granodiorite	14°12'25"	39°51'37"	61.47	1.08	15.46	5.65	0.08	2.89	4.41	4.01	2.93	0.54	0.60	99.12
DL-28 Coarse Granite 14°13'41" 39°51'46" 68.61 0.47 15.15 2.91 - 0.94 2.23 4.12 4.20 0.19 0.44 99.26	DL-27a	Fine Granite	14°13'44"	39°51'43"	70.04	0.35	15.24	2.06	-	0.54	1.70	4.37	4.06	0.10	0.95	99.42
	DL-28	Coarse Granite	14°13'41"	39°51'46"	68.61	0.47	15.15	2.91	-	0.94	2.23	4.12	4.20	0.19	0.44	99.26

Table 1. Major element	contents of the volcanic,	metavolcanic and	felsic intrusives	from the we	estern margin of Dallol ar	ea, Northern
Ethiopia.						

© CNCS, Mekelle University

ISSN: 2220-184X

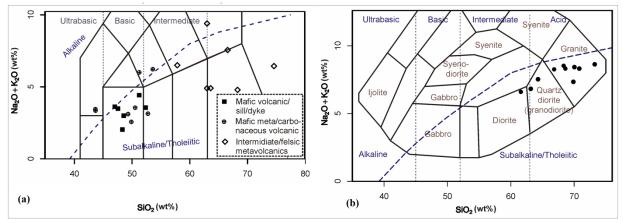


Figure 2. Total alkalis (Na₂O + K₂O) versus silica (SiO₂) variations in the western margin of Danakil Depression. Oxides are recalculated (LOI-free) using the SINCLAS program of Verma et al. (2002) for obtaining the TAS names. (a) Volcanic and metavolcanic rocks; (b) Dallol granitoids. The dashed lines distinguishes alkaline from subalkaline basalts (after Le Bas et al., 1986 and Cox et al., 1979).

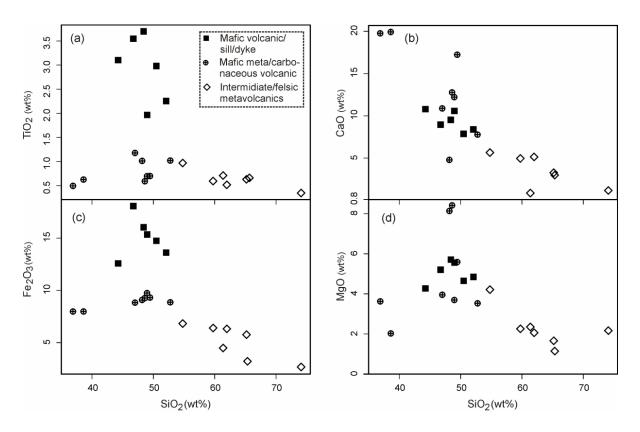


Figure 3. Harker variation diagrams for the volcanic metavolcanic rocks of Dallol area. All the major oxides are characterized by their own pattern as SiO₂ progress from 35–75 wt%.

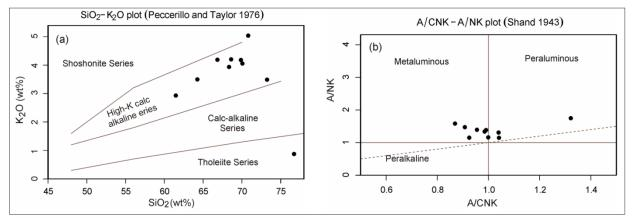


Figure 4. (a) K₂O vs. SiO₂ diagram illustrating the character of the Dallol granitoids; (b) Classic A/CNK vs A/NK plot for discriminating metaluminous, peraluminous and peralkaline compositions. (A/CNK vs A/NK → Al₂O₃/CaO+Na₂O+K₂O vs. Al₂O₃/Na₂O+K₂O).

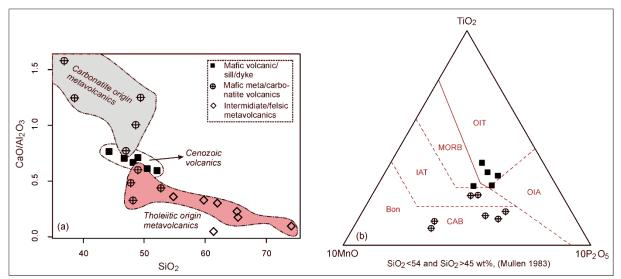


Figure 5. (a) Plot of CaO/Al₂O₃ ratio against SiO₂ (Hagos et al., 2010), showing the two apparent evolution trends for the metavolcanic rocks of Dallol area. Most of the mafic/ultramafic metavolcanics plot at higher ratios and some of the mafic/ultramafic and all the felsic metavolcanics plot at lower ratios; (b) MnO—TiO₂—P₂O₅ discriminant plot (after Mullen, 1983) for non-boninitic Lushs Bight Group lavas and dykes (A—lavas, B—dykes). OIT—ocean-island tholeiites; OIA—ocean-island basalts; MORB—mid-ocean ridge tholeiites; IAT—island-arc tholeiites; CAB—calcalkalic basalts. (Note: Plots were screened for samples with silica content between 45 and 54 percent).

nature, but the granitoids of western margin of northern Afar Depression are highly metaluminous in nature (Fig 4b). The Dallol area mafic volcanic rocks commonly exist as dykes and sills within the basement rocks and as lava flows along the Dallol rift floor are tholeiitic in

nature and are indistinguishable with the Stratoid and axial volcanics of the Erta'Ale range (Hagos, 2011). These volcanic/hypabyssal rocks have similar petrological and geochemical characteristics. They are enriched by TiO_2 and Fe_2O_3 and depleted in MgO showing early fractionation of olivine from the magma (Figs 3a, c & d).

Though, many studies have already been conducted on ANS with integrated approaches of radiometric, isotopic and geochemical investigations, the nature and genesis of the juvenile crust of northeastern Africa is not still well constrained. Based on the geochemical results of samples collected from the western margin of northern Afar, two distinct magma series exist within the metavolcanic rocks of the area. The distinct geochemical and geotectonic signatures for the samples from Dallol area indicate that the petrogenetic processes of the provenance that formed these rock types were different (Fig 5). One of the major element binary plots that can show differences in the petrogenetic processes is the CaO/Al₂O₃ vs. SiO₂ (Hagos et al., 2010).

5. CONCLUSIONS

In this study some genetic variations on the metavolcanic rocks of the western margin have been roughly constrained. Two well-defined metavolcanic rocks exist. The first group of metavolcanics have tendencies of mildly alkaline to tholeiitic nature and comprise differentiated rocks of mafic – felsic compositions; whereas, the second group of metavolcanics have extremely higher contents of CaO and consequently higher values of loss-on-ignition (LOI) indicating the presence of carbonatitic lava as provenance. The presence of metaluminous-peraluminous granite in the area indicated that the granitic magma producing these rocks might come from the melt of the volcano-sedimentary assemblages of volcanic arc terrains.

6. ACKNOWLEDGMENTS

The authors are very grateful to Dr. Barbara Cavalazzi, Bologna University, Italy, for XRF analyses. We are also too much indebted to the Mines and Energy office of Afar Regional state for financing the whole study and providing the necessary support during the entire fieldwork.

7. REFERENCE

Abbate, E., Passerini, P & Zan, L. 1995. Strike-slip faults in a rift area: A transect in the Afar Triangle, east Africa. *Tectonophysics*, **241**: 67–97.

- Alene, M. 1998. Tectonomagmatic evolution of Neoproterozoic rocks of the Maikenetal- Negash area, Tigray, Northern Ethiopia. PhD thesis, University of Turin, Italy (unpubl.).
- Alene, M., Jenkin, G.R.T., Leng, M. J & Darbyshire, F.D.P. 2006. The Tambien Group, Ethiopia: An early Cryogenian (ca. 800-735 Ma) Neoproterozoic sequence in the Arabian-Nubian Schield. *Precambrian Research*, 147: 79-99.
- Asrat, A., Barley, P., Ludden, J.N., Reisberg, L., Gleizes, G & Ayalew, D. 2003. Petrology and Isotope geochemstry of the Pan African Negash Pluton, Northern Ethiopia: Mafic-felsic magam interactions during the Construction of shallow-level Calc-alkaline plutons. *Journal of Petrology*, 45: 1147-1179.
- Barberi, F & Varet J. 1970. The Erta'Ale Volcanic Range (Danakil Depression, Northern Afar, Ethiopia). Bulletin Volcanologique, 34: 848–917.
- Barberi, F., Tazieff, H & Varet, J. 1972a. Volcanism in the Afar depression: its tectonic and magmatic significance, in Girdler, R.W., ed. East African rifts. *Tectonophysics*, 15: 19-29.
- Barberi, F., Borsi, S., Ferrara, G., Marinelli, G., Santacroce, R., Tazieff, H & Varet, J. 1972b. Evolution of the Danakil Depression (Afar, Ethiopia) in light of radiometric age determination. *Journal of Geology*, 80: 720-729.
- Barberi, F & Varet, J. 1975. Recent volcanic units of Afar and their structural significance. *In*:
 Pilger A. and Rösler A. (Eds.), Afar Depression of Ethiopia. Schweizerbart, (Inter-Union Commission on Geodynamics Scientific Report 14), Stuttgart, Germany, pp.174–178.
- Barberi, F., Ferrara, G., Santacroce, R & Varet, J. 1975. Structural evolution of the Afar triple junction. In: Pilger A. and Rösler A. (Eds.), Afar Depression of Ethiopia. Schweizerbart, (Inter-Union Commission on Geodynamics Scientific Report 14), Stuttgart, Germany, pp.38–54.
- Barberi, F & Varet, J. 1977. Volcanism of Afar: small-scale plate tectonics implication. *Geological Society of America Bulletin*, **88**: 1251–1266.
- Barberi, F., Civetta, L & Varet, J. 1980. Sr- isotopic composition of Afar volcanics and its implication for mantle evolution. *Earth and Planetary Science Letters*, **50**: 247–259.
- Beyene, A & Abdelsalam, M.G. 2005. Tectonics of the Afar Depression: A review and synthesis. *Journal of African Earth Sciences*, **41**: 41–59.

- Beyth, M. 1972. The Geology of Central-Western Tigre. Ph.D. Thesis, Rheinische Friedrich-Wilhems Universität, Bonn, Germany, pp.159.
- Bossellini, A., Russo, A., Fantozzi, P.L., Getaneh, A & Solomon, T. 1997. The Mesozoic succession of the Mekele Outlier (Tigre Province, Ethiopia). *Mem. Sci. Geol.*, **49**: 95-116.
- Bosworth, W., Huchon, P & McClay, K. 2005. The Red Sea and Gulf of Aden Basins. *Journal of African Earth Sciences*, **43**: 334–378.
- Cox, K. G., Bell, J. D & Pankhurst, R. J. 1979. *The Interpretation of Igneous Rocks*. George Allen & Unwin, UK, 445p.
- Hagos, M., Bheemalingeswara, K & Ahmed, J. 2016. A preliminary Geological and Generalized Stratigraphy of Western margin of Northern Afar Depression, Dallol Area, Northern Ethiopia. *Momona Ethiopian Journal of Science*, 8(1): 1 – 22.
- Hagos, M., 2011. Geochemical and Petrographic Studies of the Volcano-Tectonic Evolution of Northern Afar: Implications for the Structural Setup of the Actively Expanding Erta'Ale Depression. Ph.D thesis, University of Vienna, Vienna, Austria 239p.
- Hagos, M., Koeberl, C., Kabeto, K & Koller, F. 2010. Geology, petrology and geochemistry of the basaltic rocks of the Axum area, Northern Ethiopia. *In*: Ray J., Sen G and Ghosh, B. (Eds.), Topics in Igneous Petrology. Springer, Netherlands, pp.69–93.
- Kazmin, V., Alemu, S & Tilahun, B. 1978. The Ethiopian basement: stratigraphy and possible manner of evolution. *Geologische Rundschau*, **67**: 531–546.
- Le Bas, M.L., Le Maitre, R.W., Streckeisen, A & Zanettin, B. 1986. A chemical classification of volcanic rocks based on the total alkali – silica diagram. *Journal of Petrology*, 27: 745– 750.
- Pagli, C., Wright, T.J., Ebinger, C.J., Yun, S., Cann, J.R., Barnie, T & Ayele, A. 2012. Shallow axial magma chamber at the slow spreading Erta Ale Ridge. *Nature Geoscience*, Doi: 10.1038/NGEO1414.
- Peccerillo, A & Taylor, S. R. 1976. Geochemistry of Eocene calc-alkaline volcanic rocks from the Kastamonu area, Northern Turkey. *Contributions to Mineralogy and Petrology*, 58: 63–81.
- Redfield, T.F., Wheeler, W.H & Often, M. 2003. Kinematic model for the development of the Afar Depression and its paleogeographic implications. *Earth and Planetary Science Letters*, **216**: 383–398.

- Shand, S. J. 1943. Eruptive Rocks. Their Genesis, Composition, Classification, and Their Relation to Ore-Deposits with a Chapter on Meteorite. New York: John Wiley & Sons.
- Teklay, M. 1997. Petrology, Geochemistry, and Geochronology of Neoproterzoic Magmatic Arc Rocks from Eritrea: Implications for Crustal Evolution in the southern Nubian Shield. *Eritrea Department of Mines Memoir*, 1:125.
- Tefera, M., Chernet, T & Haro, W. 1996. Explanation of the Geological Map of Ethiopia. Ethiopian Institute of Geological Survey Addis Ababa, **3**: 79.
- Vail, J.R. 1985. Pan-African (late Precambrian) tectonic terrains and the reconstruction of the Arabian-Nubian Shield. *Geology*, **13**: 839-842.
- Varet, J & Gasse, F. 1978. Geology of Central and Southern Afar (Ethiopia and Djibouti Republic). *Editions de Centre National de la Recherche Scientifique Report*, Paris, 124p.
- Verma, S.P., Torres-Alvarado, I. S & Sotelo-Rodriguez, Z.T. 2002. SINCLAS: Standard igneous norm and volcanic rock classification system. *Computers and Geosciences*, 28: 71–715.