ICT Implementation Framework for Integrated National Security, Emergency and Disaster Management for Nigeria

E. J. Garba¹, and A. S. Ahmadu²

Department of Computer Science, Federal University of Technology (Modibbo Adama University of Technology) P.M.B. 2076 Yola, Adamawa State, Nigeria.

E-mail: <u>¹e.j.garba@mautech.edu.ng</u>, <u>²asabeahmadu@mautech.edu.ng</u> Tel.e: ¹0803 694 38 81, ²08038171818

Abstract

The role of Information, Communication and Multimedia Technology in the management of national security, emergency and disasters can never be overemphasized. In its goodwill, the Federal Government of Nigeria (FGN) has made concerted efforts by formulating deliberate policies on national security, emergency and disaster management. The implementation of these policies brought about the establishment of agencies and parastatals, which have been working efficiently and impressively – in isolation, though. This paper will demonstrate the role of Information, Communication and Multimedia Technology in synergizing the activities of the various stakeholders of national security, emergency and disaster management. Consequently, the paper will propose a new Integrated National Security, Emergency and Disaster Management Information System (iNSEDMIS) – a repository of data and information that is of public concern. This system is intended to play a central role of a clearinghouse in providing the enabling environment for the stakeholders to work in synergy – in order to ensure responsible and responsive collection and dissemination of information.

Keywords: Information and Communication Technology (ICT), Multimedia Technology, Information System, Security, Emergency and Disaster.

Introduction

Emergency management generally refers to activities associated with avoiding and responding to natural and human-caused hazards [2]. An emergency is a routine and is part of the day-to-day life of a public safety. Organizations face new and unforeseen challenges. There are far more organizations involved than in an emergency and it is not always clear what are the dependencies between them [1].

It is an accepted practice to from time-totime to review the goals of the organizations depending on the evolution of the disaster response. New plans have to be made and integrated with other plans and activities within and without an organization.

Kruger, Drevin and Steyn [3] have opined that the ICT and security fields are dynamic and are constantly influenced by new developments and technologies. It poses ongoing challenges to both researchers and practitioners and by applying the proposed framework.

According to Franke and Charoy [1], current practices for managing activities without or only with unsophisticated ICT support, such as e-mail, have several flaws and current practices are criticized by all stake holders.

Multimedia Technologies ICTs and include a heterogeneous series of products and services. The ICT sector itself includes semiconductors. voice telephony technologies, and technologies supporting high-speed data and audio-visual/multimedia systems as well as computers and packaged and customised software. There is no single technological pathway that must be followed by countries that are seeking to enhance and extend their national infrastructures or to connect them to global information networks [5].

Using ICT devices to communicate and interact will increasingly become a key imperative to getting information, real-time alerts, performance dashboards and access to information systems which are based on multimedia content [4].

Background

Besides the armed forces, the FGN has also in the recent past established other agencies and parastatals responsible for ensuring information sharing, national security, emergency and disaster management. Some of them include: NAFDAC, NIMET, NEMA, FRSC, NITDA, NASRDA, NCS, etc.

It is the duty of the government to protect the health of the citizens; and in Nigeria, this is the responsibility of the Federal Ministry of Health. This led to the birth of NAFDAC as a parastatal of the Federal Ministry of Health. NAFDAC was thus established by Decree No. 15 of 1993 to register, regulate and control the exportation. importation. manufacture. advertisement, distribution, sale, use, quality and safety of drugs, cosmetics, medical devices, bottled water and chemicals. In addition, it is responsible for compiling and publishing relevant data resulting from the performance of the functions of the Agency or from other sources [6].

The National Emergency Management Agency (NEMA) was established via Act 12 as amended by Act 50 of 1999, to manage Nigeria. disasters in Therefore, from inception, NEMA has been tackling disaster related issues through the establishment of concrete structures and measures. Such measures, for instance, include educating the public in order to raise their level of awareness and reduce the effects of disasters in the country. The Agency has also put in place structures that enable it detect, respond and combat disasters in a timely manner [7].

Meteorological The Nigerian Agency (NIMET) came into existence in June 17. 2003 by an act of parliament. Before its enactment, the agency had operated as a department in the Federal Ministry of and rendered meteorological Aviation services principally in the areas of Aviation, Resources, Marine, Water Education, Healthcare, Agriculture and Construction Industries. NIMET is committed to effective prescription and efficient of climatic requirements for all sectoral activities in Nigeria [8].

NITDA is the clearinghouse for IT projects in the public sector. The Agency is committed to the drive to bring government and its services closer to the people through IT. Entrusted with the implementation of the National IT policy, which seeks to make Nigeria an IT capable country in no distant future, NITDA has been mandated to supervise the management of the country code Top Level Domain as a national resource [9].

Public Service Information Network (PSnet) – Psnet, under the auspices of NITDA, involves the development of a National Information Backbone (NIB) for IT development in Nigeria. It will form the bedrock of other technology initiatives in the The deliverables of the PSnet country. Internet messaging, include: access, collaboration and Virtual Private Network (VPN) [10].

NASRDA is tasked with implementing the National Space Policy. Some of the focus areas of the National Space Programme (NSP) include [11]:

1. The establishment of a national earth observation station for remote sensing and meteorological data acquisition to help understand and manage our environment (atmospheric and weather conditions) and natural resources using space-acquired information.

2. Information and Communication Technology – Provision of efficient and reliable telecommunications services for Nigeria in order to enhance the growth of the industrial, commercial and administrative sectors of the economy.

3. Defence and Security – The establishment of a Defence Space Command in the Ministry of Defence. The Command shall comprise representatives of the defence, intelligence, security and law enforcement services and report through the Ministry of Defence to the National Space Council.

The NigComSat-1 is a Nigerian communication satellite. It became the first African geosynchronous communication satellite, when it was launched on 13 May 2007. The spacecraft is operated by NigComSat and NASRDA [12].

Trends in ICT in Nigeria

There is no doubt that a number of measures have been taken by the Federal Government of Nigeria (FGN) [26] to improve the presence of ICT. Some of such policies include:

National policy on telecommunications (2000)a.Deregulationofthetelecommunications industry.The reform sawtheemergenceofMobile

Telecommunications Network (MTN) and the ECONET complementing the Nigerian Telecommunications Limited (NITEL).

b. Government waived payment of tax and import duties on telecommunications equipment coming into the country.

National policy on information technology (2001)

a. To ensure that Information Technology (IT) resources are readily available for efficient national development.

b. To guarantee that the country benefits maximally and to contribute meaningfully to the global solutions of the information age challenges.

c. To establish an awareness and ensure universal access in order to promote IT diffusion in all sectors of national life.

d. To build a mass pool of IT literate manpower.

e. To establish an IT infrastructure and maximize its use nationwide.

The Nigerian telecommunications sector was deregulated under the military regime in 1992 with the establishment of a regulatory body, the Nigerian Communication Commission (NCC). Since then, the NCC has issued various licences to private telephone operators. These licences allow private telephone operators (PTOS) to roll out both fixed wireless telephone lines and analogue mobile phones. The return of democracy in 1999 however paved the way for the granting system for of the global mobile communication (GSM) licences to three service providers, MTN, ECONET and M-TEL in 2001; with GLOBACOM joining in 2003 [13].

The initial release of GSM was called GSM Phase I, and it is commonly referred to as the 1st generation. This release made provision for the basic voice, SMS and circuit switched data (CSD) services. CSD allow a maximum data rate of 9.6kbs and was capable of fax transmission as well. Supplementary services at that point were very basic consisting of call forward and called barring capabilities [13].

The second generation (GSM Phase 2) was released in 1995 and provided enhanced supplementary services, amongst which were calling line identity (CLI), all waiting and multiparty services. Data services however remained limited to 9.6kbs. GSM Phase 2+ was an enhancement to GSM Phase 2 and was released two years later in 1997. Realizing the need for enhanced data service, Phase 2+ address this requirement by making provision for high-speed circuit switched data (HSCSD) and General Packet Radio Services (GPRS). HSCSD and GPRS allowed maximum data

rates of 48kbs and 177kbs respectively [13]. (Universal UMTS Mobile Telecommunications System) is a so-called "third-generation (3G)," broadband, packetbased transmission of text, digitized voice, video, and multimedia at data rates up to and possibly higher than 2 megabits per second (Mbps), offering a consistent set of services to mobile computer and phone users no matter where they are located in the world. Based on the GSM communication standard, UMTS is the planned standard for mobile users, computer and phone users to be constantly attached to the Internet through a combination terrestrial wireless and satellite of transmissions [14].

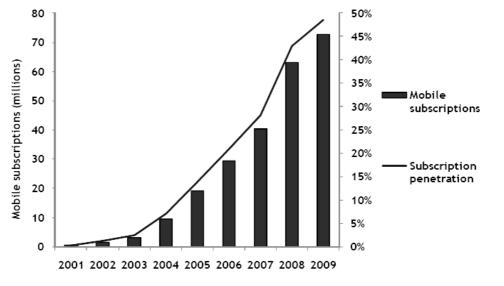
Country	Compute	Cell	Fax	Telephon	TV	Radio	ISP
Nigeria	4.1	197	0.1	NA	3.6	25	30.67
Source: World Bank and UNESCO as report to by computer in African (2000) P8-9							

*NB: (1) Internet service provider per 10,000 persons (2) Others per 1000 persons.

Country	Fixed lines	Penetration		Penetration	Public phones
Year 2001	000s	% Population		% Population	000s
Nigeria	500	0.43	330	0.28	1.6

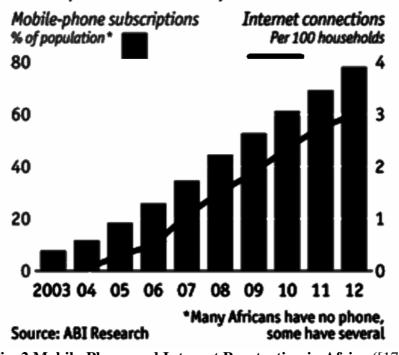
Table II: Telecommunications usage 2001 (Source: [15])

Table III: African Internet Statistics 2002 (Source: [15])							
Country	Dialup	International	Population	GDP/Capita	Cities with		
_	Internet	Outgoing	Millions	USD	POPs		
	Subscribers	Bandwidth	2000	1999	(Points of Presence)		
		Kbps					
Nigeria	60000	15000	113,5	551	2		



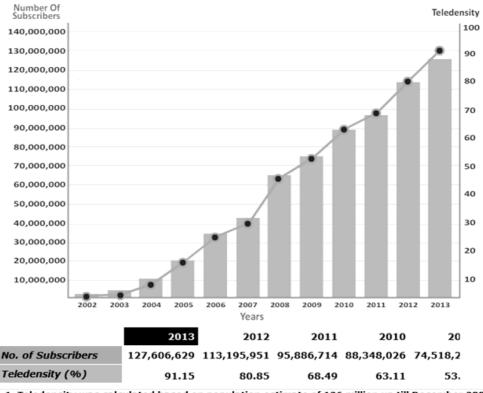
Source: Pyramid Research Mobile Data Forecast, 2009





Mobile-phone and internet penetration in Africa

Fig. 2 Mobile-Phone and Internet Penetration in Africa ([17]).



1. Teledensity was calculated based on population estimate of 126 million up till December 2005; from December 2006, teledensity was based on a population estimate of 140 million.

2. Teledensity from December 2007 is based on active subscribers.

3. Teledensity from December 2001 to 2006 was based on connected subscribers.

Source: [18] Nigerian Communications Commission, 2014 Fig. 3 Subscriber/Teledensity Data 2002 - 2013

According to Iboma [19], the current global revolution created by mobile telephony use has been predicted to continue with over 50 per cent global penetration expected in 2008. A report from a United Kingdom-based research firm, Portio Research, indicated a further 1.5 billion mobile phones users are expected over the next four years to bring the overall penetration rate to75 per cent by 2011. The report entitled, "The Next Billion: Strategies for driving growth and making profits in low-Average Revenue Per User Mobile markets", noted that there would be rapid rise in mobile owners in emerging markets, such as Nigeria, Ghana and Pakistan. According to figures released by the Nigerian Communications Commission (NCC). Nigerian subscriber base has reached an alltime high of 46.2 million users at the end of the third quarter of 2007. The report also said that Nigeria's teledensity, considered the number of telephones to 100 people, is 27.1. The figures represented some of the fastest growth rates anywhere in the world, considering that mobile telephony started in Nigeria 2001. Furthermore, the total connected lines at the end of the third quarter of 2007 stood at 46.2 million lines with GSM users dominating with 43.6 million lines (94 per cent) [19].

Recent statistics (in Figs. 1, 2, and 3) show a drastic improvement of the penetration of ICT in Africa and in Nigeria in particular. As at the end of 2013 there are about 127 million connected lines – representing about 91% teledensity. So far, the trend in ICT in Nigeria is very promising; considering the fact, that it provides the backbone and serve as the nerve centre for the implementation of the iNSEDMIS.

Synergetic Implementational Framework of iNSEDMIS

The applications of iNSEDMIS range from emergency response planning to short-range early warning to long-range mitigation and disaster prevention planning. This system will enable leaders and administrators to make sound security and disaster management decisions – to analyze risks and decide upon

West African Journal of Industrial & Academic Research Vol.15 No.1 December 2015

appropriate counter-measures, which, according to Rego [20], can be greatly enhanced by the cross-sectoral integration of information.

It is a well known fact that natural disasters (such as flood, earthquake, cyclone, landslide, wildfire, famine, epidemics, pandemics and so forth) strike countries, both developed and developing, causing enormous destruction and creating human sufferings and producing negative impacts on national economies [21]. Therefore, access to information is crucial for the effective management of disasters. All those who are concerned with managing disasters necessarily have the need to access timely and accurate information. Normally, a considerable amount of money is spent on just finding the relevant information. This happens because the information is stored redundantly in several places and in several formats [22].

Therefore, iNSEDMIS shall provide an enabling environment for effective disaster management, which requires assimilation and dissemination of preplanned, historical and real-time information to many sources. This information must be relayed and understood in the shortest amount of time possible to carry out the required activities. Police agencies, for instance, must communicate with government departments, which in turn notify emergency medical professionals and paramilitary forces. The channels of communication must be open at all times hostile under extremely conditions: earthquakes, tornadoes, hurricanes, floods and other events are time sensitive and don't leave delay much for room or faulty communications [22].

According to [23], security, emergency and natural disaster management can be supported by using various information sources. The methods of mapping and image analysis (via Synthetic Aperture Radar (SAR)) make it possible to provide up-to-date and accurate near real-time satellite information for the early warning, mitigation, and management of natural disasters. Thus, iNSEDMIS in collaboration with NIMET is responsible for integrating earth observation data analysis and modern information, communication and multimedia technology (including mobile communication and web

technology) into the operative disaster management process. The objective of iNSEDMIS here is to make use of remote sensing data in the operative process of early warning, mitigation and management of natural disasters. The system is aimed to be the base for future development of automated real-time information dissemination.

Advancement in Information Technology Internet, Geographic the form of in Information System (GIS), Remote Sensing, satellite communication, etc. can help a great deal in planning and implementation of hazards reduction measures. For instance, GIS can improve the quality and power of analysis of natural hazards assessments, guide development activities and assist planners in the selection of mitigation measures and in the implementation of emergency preparedness and response action [21]. GIS provides a tool for effective and efficient storage and manipulation of remotely sensed data and other spatial and non-spatial data types for both scientific management and policy oriented information. This can be used to facilitate measurement, mapping, monitoring and modeling of variety of data types related to natural phenomenon [24].

Remote sensing makes observation of any object from a distance and without coming into actual contact. Therefore, remote sensing can gather data much faster than ground based observation, can cover large area at one time to give a synoptic view. Remote sensing comprises Aerial Remote Sensing which is the process of recording information, such as photographs and images from sensor on aircrafts and Satellite Remote Sensing which consists of several satellite remote sensing system which can be used to integrate natural development hazard assessments into planning studies [21].

Remote Sensing as a tool can very effectively contribute towards identification of hazardous areas, monitor the planet for its changes on a real-time basis and give early warning to many impending disasters. Communication satellites have become vital for providing emergency communication and timely relief measures. Integration of space technology inputs into natural disaster monitoring and mitigation mechanisms is critical for hazard reduction [24].

era the present of electronic In communication, the Internet provides a useful platform for disaster mitigation communications. Launching of a well defined web site is a very cost-effective means of making an intra-national and international presence felt. It provides a new and potentially revolutionary option for the rapid, automatic, and global dissemination of information.

For instance, iNSEDMIS in collaboration with NIMET could provide national meteorological services via the Internet for real-time dissemination of weather observation, forecasts, satellite and other data. In the most critical phase of natural disasters, electronic communication have provided the most effective and in some instances perhaps the only means of communication with the outside world.

Internet-based GIS can play a key role in aspect by providing cost-effective this information at various stages of the disaster life cycle, with a much wider reach. The World Wide Web is an effective tool for communication. It provides a platform for people across the world to exchange ideas, knowledge and technology. Furthermore, there is a move towards globalization of disaster networks to provide speedy assistance to every disaster victim, irrespective of the national boundary and geographical location. This globalization will have far-reaching impacts, and hopefully, the catastrophic events will become less disastrous with the increasing use of the World Wide Web and networks [22].

iNSEDMIS allows several agencies operating on different technology platforms

and using different communication channels to use the Internet and Virtual Private Networks (VPN) to collaborate while managing the natural disasters like floods, wildfires, cyclones, earthquakes etc. It provides a platform for exchanging ideas, knowledge and the latest update during the event of any disaster, which is of utmost importance.

Fig. 4 shows the synergetic implementational framework of the iNSEDMIS with the various stakeholders. ICT tools (hardware and software). Multimedia Technology and the general public. Based on this, therefore, the various stakeholders (using the iNSEDMIS) could gather facts, process such data and disseminate them (various multimedia contents) to the public in different formats via several technological means. For instance, NAFDAC could use the iNSEDMIS to publish a list of fake drugs; and the public could use either the conventional media (TV, Radio, Print media) or the Cellular network (mobile phones, mobile TV, mobile Internet, etc.) or Internet on their Computers to get access to such vital information. Here, the various stakeholders could create a mailing list, where members of the public could receive breaking news, alerts and emergencyrelated information.

In the same vein, the public through the iNSEDMIS could supply very vital information to the various stakeholders. For instance, any patriotic citizen can use the iNSEDMIS to perform his civic duty (while preserving his anonymity – for security reasons) by furnishing the security agencies with any information that could help in protecting the lives of the people.

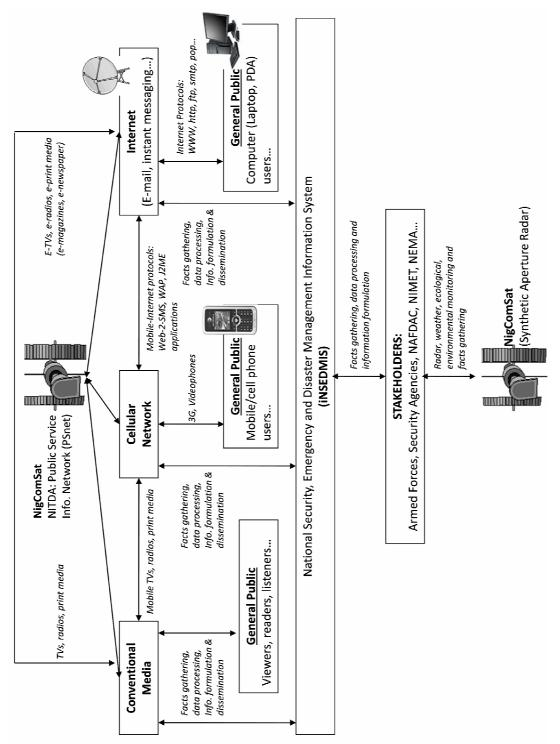


Fig. 4 The Implementational Framework of iNSEDMIS

Conclusion and Recommendations

It may be observed that the advancement in Information, Communication and Multimedia Technology in the form of Internet, GIS, Remote Sensing, Satellite communication, etc. can help a great deal in planning and implementation of hazards reduction, security, emergencies and disasters management. Communication satellites have become vital for providing emergency communication and timely relief measures. Integration of space technology inputs into natural disaster monitoring and mitigation mechanisms is critical for hazard reduction. It is absolutely necessary to create awareness amongst the public as well decision makers for as allocating resources for appropriate investments in information technology. Awareness and training in Information, Communication and Multimedia Technology in a much greater measure is required to develop human resources, particularly in the developing countries, such as Nigeria.

National ICT strategies are required to provide much needed support for introducing new security, emergency and disaster management frameworks, which promote the selective production and use of ICTs. Such strategies can also be helpful in securing new financing ICT investment, means of indigenous strengthening scientific and technological research capabilities, and helping to improve the capacity to formulate and assess the impact of the new international

governance regimes for ICT services and technologies.

According to Mansell [5], the UNCSTD (United Nations Commission on Science and Technology for Development) suggested that developing countries would be in a stronger position to maximise the potential benefits of the new applications if they establish national or regional ICT strategies.

Bell and Pavitt [25] have opined that rapid innovations in ICT applications and the availability of high-speed networks are creating opportunities for generating and managing increasing amounts of information that can be tailored to security, emergency and disaster management

References

- [1] Franke, J. and Charoy, F. (2010). Design of a Collaborative Disaster Response Process Management System. 9th International Conference on the Design of Cooperative Systems (COOP'2010), May 2010, Aix-En-Provence, France. 2010, http://www.coopsys.org/>.
- [2] Lindsay, B. R. (2012). Federal Emergency Management: A Brief Introduction. Analyst in American National Government. November 30, 2012. Congressional Research Service 7-5700.
- [3] Kruger, H., Drevin, L. and Steyn, T. (2006). A framework for evaluating ICT security awareness. North-West University (Potchefstroom Campus). This work was presented at the International Information Security South African Conference in Johannesburg (5-7 July 2006) and published in the conference proceedings. ISBN:1-86854-636-5.
- [4] Kumar, R. and Anbuoli, P. (2013). Impact of Information Technology in the Service Delivery of Indian Insurance SectorManagement. IJSR - International Journal of Scientific Research, 2(7), ISSN No 2277 – 8179. P 253-255.
- [5] Mansell, R. (1999). Information and communication technologies for development: assessing the potential and the risks. Telecommunications Policy, 23 (1). pp. 35-50. DOI: 10.1016/S0308-5961(98)00074-3.
- [6] National Agency for Food, Drug Administration and Control (NAFDAC). (2008). Abuja, Nigeria. Retrieved February 22, 2008 from http://www.nafdacnigeria.org/dg.html.
- [7] National Emergency Management Agency (NEMA). (2008). Abuja, Nigeria. Retrieved February 22, 2008 from http://www.nema.gov.ng/
- [8] Nigerian Meteorological Agency (NIMET). (2008). Abuja, Nigeria. Retrieved February 22,
 2008 from www.nimet.gov.ng, Nigerian Meteorological Agency (NIMET), Plot 507 Pope
 John Paul II Street, Off Gana Street, Maitama District, P.M.B. 615, Garki, Abuja, Nigeria.
- [9] National Information Technology Development Agency (NITDA). (2007). Abuja, Nigeria. Retrieved February 22, 2008 from http://www.nitda.gov.ng/
- [10] Federal Ministry of Information and National Orientation (FMI and NO). (2006). The Obasanjo Reforms – Information Technology. Abuja, Nigeria: Production, Publication and Documentation Department Radio House.
- [11] National Space Research and Development Agency (NASRDA). (2008). Abuja, Nigeria.

Retrieved February 22, 2008 from http://www.nasrda.org/

- [12] NigComSat (Nigerian Communications Satellite). (2008). Wikipedia (the free encyclopedia). Retrieved February 22, 2008 from <u>http://en.wikipedia.org/wiki/NigComSat-1</u>
- [13] Ajiboye J. O., Tella A., Adu E. O. and Wojuade J. I. (2007). Stakeholders' Perceptions of the Impact of GSM on Nigeria Rural Economy: Implication for an Emerging Communication Industry. *Journal of Information Technology Impact*, 7(2), 131-144.
- [14] NTT DOCOMO, (2008). 3G: Dive into the Multimedia Wave!. Retrieved February 22, 2008 from http://www.nttdocomo.com
- [15] Jensen, M. (2002). Information and Communication Technologies (ICTs) in Africa A Status Report, UN ICT Task Force "Bridging the Digital Divide in the 21st Century". New York, USA: Presented to the Third Task Force Meeting United Nations Headquarters.
- [16] Pyramid Research, (2010). The Impact of Mobile Services in Nigeria: How Mobile Technologies Are Transforming Economic and Social Activities. Retrieved September 24, 2014from <u>http://www.pyramidresearch.com/documents/</u>IMPACTofMobile ServicesInNIGERIA.pdf
- [17] The Economist, (2014). Information technology in Africa: The next frontier. Retrieved September 24, 2014 from http://www.economist.com/news/business/21571889-technologycompanies-have-their-eye-africa-ibm-leading-way-next-frontier
- [18] Nigerian Communications Commission, (2014). Subscriber/Teledensity Data 2002 2013. Retrieved September 24, 2014 from http://www.ncc.gov.ng/index.php?option=com_content&view=article&id=68:industryoverview&catid=65:industry-information&Itemid=70
- [19] Iboma, J. (2007, Tuesday December 4). 'Half of the world's population will have mobile phones by 2008'. *The Punch Newspaper*, p.3.
- [20] Rego, A. J. (2001). National Disaster Management Information Systems & Networks: An Asian Overview. Noida (U.P) India: R. M. Software India Pvt. Ltd.
- [21] Gupta, A. (1999). Information Technology and Natural Disaster Management in India. New Delhi, India: National Centre for Disaster Management (NCDM) Indian Institute of Public Administration.
- [22] Raheja, N., Ojha, R., Mallik, S. R. (2007). *Role of Internet-Based GIS in Effective Natural Disaster Management*. Noida (U.P) India: R. M. Software India Pvt. Ltd.
- [23] Veijonen T., Louhisuo M., Ahola J., Timonen M. and Morohoshi T. (2006). ENVIMON Disaster Monitoring System. Davos Switzerland: International Disaster Reduction Conference.
- [24] Sinha, A. (1999). *Relief Administration and Capacity Building for Coping Mechanism towards Disaster Reduction*. India: Shelter.
- [25] Bell, M. and Pavitt, K. (1993). Technological Accumulation and Industrial Growth: Contrasts between developed and developing countries. Industrial and Corporate Change, 2(2): 157-210.[26] Federal Government of Nigeria (FGN). (2001). *National Policy on Information Technology*. Abuja: Federal Government Press.

Abbreviations

FGN - Federal Government of Nigeria

FRSC – Federal Road Safety Commission

ICT - Information and Communication Technology

NAFDAC - National Agency for Food, Drug Administration and Control

iNSEDMIS - Integrated National Security, Emergency and Disaster Management Information System

NASRDA - National Space Research and Development Agency

NCS – Nigeria Customs Service

NDLEA – National Drug Law Enforcement Agency

NEMA – National Emergency Management Agency

NigComSat – Nigerian Communications Satellite

NIMET – Nigerian Meteorological Agency NITDA – National Information Technology Development Agency