Full Length Research Paper

Mineralogical and geochemical study of mud volcanoes in north Moroccan atlantic margin

N. Alaoui Mhammedi¹, B. El Moumni¹, A. El Hmaidi², A. Raissouni¹, and A. El Arrim¹

¹Laboratory of Environment, Natural Resources and Ocean (LEORN), Department of Earth Sciences, Faculty of Science and Technology, University Abdelmalek Essaadi, P. O. BOX 416, Tangier, Morocco.

²Faculty of Sciences, University My Ismail, P. O.BOX 11201, Meknes Morocco.

Accepted 18 August, 2008

The gulf of Cadiz is one of the most interesting areas to study mud volcanoes and structures related to cold fluid seeps since their discovery in 1999. In this study, we present results from gravity cores collected from Ginsburg and Meknes mud volcanoes and from circular structure located in the gulf of Cadiz (North Atlantic Moroccan margin) during the cruise TTR14 in 2004 on board of the R/V *Logachev*. The clay mineralogical analysis by XRD shows a difference in clay mineral amounts mainly in smectite between the different studied structures. Ginsburg MV shows high percentage of smectite with an average of 44% whereas Meknes MV displays illite rich clay association, smectite average percentage is about 16%. In circular structure, amount of smectite is about 13%. This variation in clay mineralogy association between the mud volcanoes suggests different nature and depth of parent layers and fluids feeding the mud volcanoes in gulf of Cadiz.

Key word: Mud volcano, clay mineralogy, geochemistry, mud breccias, North Moroccan Atlantic margin.

INTRODUCTION

The study of marine mud volcanoes is of large interest for several reasons: (i) they provide precious information about deeper units inaccessible by coring; (ii) they constitute a probable source of energy by accumulation of gas hydrates and (iii) for their contribution in climate changes by liberation of greenhouse gases like methane.

The mud volcanoes results from the extrusion of argillaceous material on the earth's surface or the sea floor (Dimitrov, 2002). The material extruded (mud breccias) consists of fine-grained sediments, water, gases and by rock fragments from the deeper units (Cita et al., 1981).

Since 1999, many mud volcanoes and diapirs were discovered in the gulf of Cadiz and North Atlantic Moroccan margin. In July 2004, several cores were extracted from the gulf of Cadiz and collected during the TTR14 (Training Through Research) on board R\V Professor Logashev. In the framework of a large cooperation including several teams and laboratories, we worked on five cores: two were recovered from the crater of Ginsburg mud volcano 521G and 522G. One core 535G from

the slope of Meknes mud volcano, and two cores 531 and 532G from the top of the diapiric ridge near the Kidd mud volcano (Table 1, Figure 1).

We develop in this study two aspects: mineralogical and geochemical study in order to determine the source of the organo-mineral material.

Study area

The gulf of Cadiz is a tectonically active area, situated in front of the betic rifain arc. It is bounded by the Iberian Peninsula to the North and the African continent to the south (Figure 1). It is characterized by a very intricate geological history linked to the Africa Eurasia convergence directed NW-SE since the Cenozoic (Ribeiro et al., 1996).

This region underwent several episodes of rifting since the Mesozoic (Maldonado et al, 1999). The emplacement of the olistostrome complex occurred in the Miocene, following the west ward migration of the Gibraltar arc into the gulf of Cadiz (Bonnin et al., 1975). According to Lonergan and White, (1997) and Maldonado et al. (1999) this westward movement ceased before the Pliocene. This olistostrome body includes a tremendous volume of mud and salt diaparism of Triassic salts units under com-

| Cores | Site | Latitude(°N) | Longitude(°E) | Water depth(m) | Recovery(cm) |
|-------|-----------------------|--------------|---------------|----------------|--------------|
| 521G | Carter of Ginsburg MV | 35°22.284 | 7℃5.276 | 919 | 216 |
| 522G | | 35°22.417 | 7℃5.299 | 912 | 202 |
| 531G | | 35°26.078 | 6°46.485 | 518 | 80 |
| 523G | Circuler Structures | 35°26.130 | 6°46.832 | 518 | 107 |
| 535G | Slone of Meknes MV | 34°59 034 | 7904 552 | 718 | 281 |

Table 1. Data of gravity cores (Kenyon et al. IOC- UNESCO, 2006)

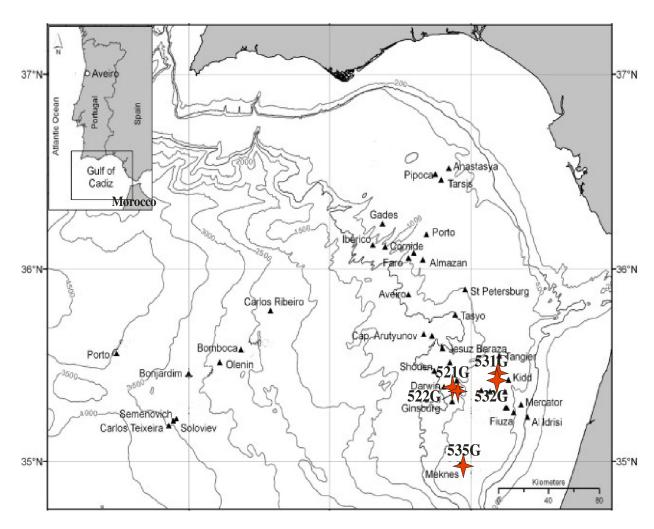


Figure 1. Location of gravity cores (map after Mieiro et al., 2007). Triangles mud volcanoes, stars gravity cores.

pacted early middle Miocene plastics marl (Maldonado et al, 1999). Presently the dominant tectonic in this area is characterized by moderate tectonic subsidence and local transpressive tectonics (Maldonado et al, 1999).

In the last years, several extensive mud volcanoes were discovered in the gulf of Cadiz (Gardner, 2000, 2001) and were intensively investigated and studied. Most of them are located in the shallowest part of the accretionary wedge (Gutscher et al., 2007), and they result from neotectonism (Garàcia et al., 2003).

MATERIALS AND METHODS

The clay minerals were identified by X- ray diffraction. After removal carbonate, every sample was washed with distilled water and centrifuged several times. The clay fraction under 2 μm was separated by centrifuging and deposited onto glass slide. The oriented clay aggregates were dried under air condition and analyzed, then treated with ethylene-glycol for 24 h in a desiccator and reanalyzed.

The geochemical analysis was carried out only on four samples (fraction <63 $\mu m)$ of each core: sampling from the top, the base and the middle only. The hot acid extraction under reflux method was used to determine the amount of metals in sediments. The diges-

tion procedure was applied to 0.5 g of grinded sediments, a solution of HNO $_3$ and H $_2$ O $_2$ was added to each sample on the vigreux tube, and was inserted in the digester at 120 °C for 2 h. After centrifugation the supernatant was transferred in polyethylene bottles and analyzed using Inductively Coupled Plasma Atomic Emission Spectrography (ICP, AES)

Clay minerals and geochemical results

The results of the clay mineral analysis of sediments of the five cores along with the granulometry analysis's are listed in Figures 2, 3 and 4. The geochemical analyses of the four samples of every core are shown in Table 2.

Meknes mud volcano

The Meknes mud volcano was newly discovered during this survey. Its crater is at a depth of approximately 650 m and the base is at 710 m. The width of the volcano is about 1 km. Core 535G was sampled from the slope of the mud volcano. It presents an intercalation of brownish grey, light grey dark greenish grey, and dark greenish clayey silt with shell fragments, corals and foraminifera (Kozlova et al., 2006). A thin layer of brown clayey sand covers the core (Figure 2).

The clay content ranges from 20 to 60%, silts from 8 to 20% and sand from 10 to 50% (Figure 2). The three fractions show a strong fluctuation along the core without a systematic trend.

The clay mineral association consists of smectite, illite, kaolinite and chlorite. It is dominated by illite with an average of 70%. In the interval 0 – 105 cm all the clay minerals are relatively constant, illite 68%, smectite 14%, chlorite10% and kaolinite 8%. At the lower part of core (105-257cm), the values of clay minerals are strongly variable (Figure2).

The geochemical analysis of the metals shows a high Ti ratio, around 120 μ g/g, and an increasing trend for As, Mo, Cd, Ag and U at the lower part of the core. The Arsenic and Manganese have a high ratio at the top of the core 10 μ and 400 μ g/g respectively (Table 2).

Ginsburg mud volcano

This mud volcano, discovered during the TTR-9 cruise in 1999, is among the largest and active volcanoes of this area. It has one central dome, over 200 m high and about 4 km in diameter in a water depth of about 1200 m (Gardner, 2000; 2001).

The Ginsburg mud volcano was broadly studied since its discovery: the chemical composition of pore water, the gas hydrate, the petrography of clasts and micropaleon-tological studies (León et al., 2006; Mazurenko et al., 2003; Niemann et al., 2006; Pinheiro et al., 2003).

Both cores, 521G and 522G, were collected from the crater of the mud volcano. The core 521G is composed by intercalation of grey, greenish and grey greenish mud

breccia with clasts of different lithology mixed with clayey matrix. Core 522G is composed only of sequences of grey mud breccia witch has a strong smell of H2S at the sampling (Kozlova et al., 2006). A veneer of hemipelagic sediments covers both cores (Figure 3).

The granulometry percentage of both cores is similar: the clay dominant fraction varies between 45 and 70%. The sand ranges from 3 to 40%. It is abundant at the top of both cores (0 - 4 cm) for core 521G and 0 - 44 cm for core 522G) and at70 cm at the core 521G. The silt occurs in percentage of 26 to 37% (Figure 3).

Ginsburg mud volcano presents the same clay mineral association as at Meknes mud volcano, but their relative percentage is completely different. Both cores 521 and 522G show a clear increase of smectite in favor of illite in comparison with 535G (Figures 2 and 3).

The distribution pattern of clay minerals at the upper part of both cores (hemipelagic unit) is different from the lower part (mud breccia unit). In hemipelagic unit of both cores illite show an increasing trend from > 30 to 52%, while the smectite shows a slight decreasing trend from 42 to 29%. The kaolinite and chlorite ratio are relatively constant around 10 and 7% respectively (Figure 3).

At the lower part of both cores (mud breccia unit), smectite has fluctuating concentrations between 40 and 50%, the illite show a slight increasing trend from 38 to 42% for 521G and from 30 to 42% for 522G. The kaolinite and chlorite show the same amount as the upper part except at 522G between 63 and 108 cm both minerals have strongly fluctuating concentrations (Figure 3).

The metals contents show a decrease in the Ti ratio, about 50 μ g/g. A difference in the rate of some elements between the two cores was noticed: core 522G presents a high composition of Zn and As at the top, 230 and 14 μ g/g respectively, an increase in the rate of Mo and U at 41cm depth 12 and 4 μ g/g respectively. Whereas in core 521G there is an increase of Cu 42 μ g/g and Mn at 34 cm depth and high concentrations of As 11 μ g/g at the top of the core (Table 2).

The circular structures near Kidd mud volcano

Two highs structures which possibly are tops of mud diapirs were identified on the crest of Vernadsky ridge by sides can sonar (Kozlova et al., 2006) (Figure 4). The south easternmost one rise 60 m above the sea floor, its base has a width of 2.4 km (Kozlova et al., 2006). The top is nearly flat and shows only moderate to low reflectivity. The northwesternmost feature is a highly reflective area made up of linear to lobate ridges up to 20 m high (Kozlova et al, 2006).

Two cores were sampled from a high backscatter area on the top of the ridge (Figure 4). The core 531G consists of an upper interval of brown sand (0-20 cm) overlying an interval of light grey clayey sand (20-30 cm) and below which is a thick interval of stiff light grey clay (30-80 cm) (Figure 5). The core 532G consists of an upper

Table 2. The major and trace element concentration at Ginsburg and Meknes mud volcano and the circular structure.

| | | Depth | Ti | V | Cr | Mn | Fe | Со | Ni | Cu | Zn | As | Мо | Ag | Cd | Sb | TI | Pb | U |
|---|-------|---------|--------|--------|-------|--------|---------|-------|-------|-------|--------|-------|-------|-------|-------|-------|------|-------|------|
| | Cores | (cm) | μg/g | μg/g | μg/g | μg/g | μg/g | μg/g | μg/g | μg/g | μg/g | μg/g | μg/g | μg/g | μg/g | μg/g | μg/g | μg/g | μg/g |
| | | 0-2 | 56,25 | 102,92 | 82,63 | 364,52 | 31276,8 | 11,33 | 28,23 | 26,48 | 64,98 | 11,83 | 0,58 | 0,106 | 0,128 | 0,177 | 0,29 | 14,11 | 1,71 |
| | 521G | 33-35 | 52,51 | 90,65 | 102,3 | 735,94 | 34026,1 | 17,28 | 40,63 | 42,82 | 68,27 | 2,41 | 0,48 | 0,152 | 0,140 | 0,185 | 0,32 | 9,59 | 1,54 |
| _ | | 100-101 | 51,84 | 85,45 | 98,48 | 749,40 | 32360,0 | 16,66 | 41,65 | 41,83 | 58,89 | 2,25 | 0,38 | 0,111 | 0,115 | 0,173 | 0,27 | 10,50 | 1,45 |
| pnw | | 160-170 | 35,80 | 76,24 | 91,47 | 732,88 | 30303,3 | 15,50 | 36,54 | 38,09 | 66,56 | 2,15 | 0,32 | 0,143 | 0,113 | 0,168 | 0,26 | 9,45 | 1,41 |
| | | 0-4 | 58,64 | 104,66 | 85,14 | 520,10 | 33371,1 | 12,93 | 30,86 | 29,77 | 232,99 | 14,14 | 0,75 | 0,109 | 0,132 | 0,187 | 0,30 | 17,50 | 1,58 |
| Ginsburg volcano | | 42-44 | 50,63 | 97,20 | 90,79 | 648,44 | 33906,3 | 13,89 | 34,65 | 39,88 | 73,64 | 10,18 | 12,61 | 0,092 | 0,191 | 0,174 | 0,33 | 9,99 | 4,03 |
| Ginsbur volcano | 522G | 82-84 | 45,35 | 84,13 | 99,62 | 744,34 | 33113,4 | 17,27 | 41,14 | 44,53 | 68,84 | 2,38 | 0,38 | 0,130 | 0,123 | 0,182 | 0,29 | 9,58 | 1,46 |
| <u>.</u> <u>6</u> | | 184-186 | 42,00 | 79,41 | 90,81 | 661,90 | 30060,0 | 15,58 | 37,00 | 38,25 | 63,74 | 2,14 | 0,33 | 0,132 | 0,093 | 0,172 | 0,27 | 8,69 | 1,36 |
| | | 0-2 | 114,17 | 80,43 | 65,97 | 605,24 | 31067,2 | 13,08 | 37,08 | 26,29 | 128,66 | 8,34 | 0,55 | 0,160 | 0,173 | 0,184 | 0,28 | 18,44 | 1,51 |
| <u>e</u> | 531G | 26-27 | 92,19 | 95,17 | 69,35 | 305,89 | 27654,4 | 10,70 | 34,38 | 21,58 | 85,74 | 5,27 | 1,22 | 0,157 | 0,398 | 0,188 | 0,57 | 12,41 | 5.47 |
| structure | | 50-52 | 38,34 | 87,97 | 68,40 | 299,13 | 24874,0 | 9,09 | 26,82 | 16,33 | 45,86 | 4,11 | 4.41 | 0,083 | 0,174 | 0,175 | 0,24 | 8.86 | 2.81 |
| str. | | 60-62 | 40,72 | 84,68 | 68,57 | 298,73 | 24266,1 | 8,97 | 26,27 | 16,30 | 50,02 | 3,79 | 5.58 | 0,205 | 0,144 | 0,173 | 0,23 | 8.69 | 2.34 |
| | | 0-3 | 128,04 | 83,24 | 65,71 | 446,28 | 31346,2 | 12,21 | 34,35 | 28,92 | 190,86 | 9,69 | 0,74 | 0,231 | 0,199 | 0,242 | 0,30 | 18,44 | 2.42 |
| circular | | 30-32 | 44,82 | 94,26 | 76,81 | 304,86 | 23283,7 | 9,57 | 28,91 | 16,15 | 47,50 | 3,33 | 2.85 | 0,062 | 0,190 | 0,176 | 0,25 | 12,41 | 3.26 |
| Ġ | 532G | 57-59 | 40,42 | 91,40 | 73,75 | 280,74 | 26487,0 | 10,66 | 33,50 | 17,07 | 52,13 | 5,34 | 1.92 | 0,052 | 0,159 | 0,175 | 0,26 | 8,86 | 2,15 |
| | | 92-94 | 41,38 | 87,00 | 72,37 | 252,97 | 22719,8 | 9,35 | 27,59 | 16,68 | 49,61 | 3,10 | 3.20 | 0,098 | 0,164 | 0,174 | 0,23 | 8,69 | 2,51 |
| S | | 6-8 | 125,31 | 71,75 | 58,29 | 407,16 | 29062,5 | 12,35 | 32,52 | 18,35 | 60,43 | 8,31 | 0,45 | 0,073 | 0,188 | 0.140 | 0,22 | 9.31 | 1.77 |
| Meknes | | 57-61 | 116,81 | 74,04 | 66,09 | 279,88 | 29778,7 | 11,48 | 32,87 | 18,30 | 59,62 | 3,06 | 0.28 | 0,063 | 0,192 | 0,189 | 0,27 | 11.33 | 2.13 |
| \$\delta \delta | 535G | 151-153 | 114,69 | 78,21 | 63,98 | 256,37 | 25547,8 | 9,80 | 31,22 | 19,68 | 71,17 | 3,40 | 0.23 | 0,106 | 0,300 | 0,189 | 0,26 | 9,69 | 2,66 |
| | | 255-257 | 138,44 | 75,27 | 50,88 | 361,49 | 29090,4 | 11,30 | 29,20 | 22,94 | 71,76 | 10,58 | 4.88 | 0,162 | 0,385 | 0,202 | 0,25 | 9,65 | 6.22 |

391

Figure 2. Main lithologic unit, granulometry and clay minerals at Meknes mud volcano. Smectite cryst: smectite crystallinity; illite cryst: illite crystallinity.

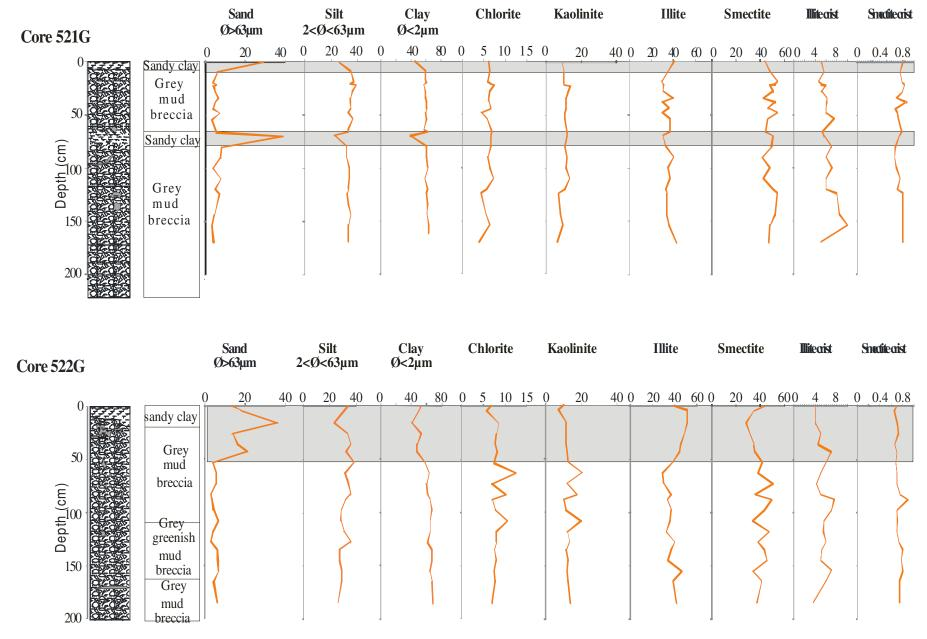


Figure 3. Main lithologic unit, granulometry and clay minerals at Ginsburg mud volcano.




Figure 4. Location of sampling 531G and 532G.

unit of brown sand and a lower unit of grey clay.

The granulometry composition is similar at both cores. At upper part of cores the sand shows a trend of important increasing from 20 to 80%, while the clay and silt present a decreasing trend. At the lower part of cores, the three fractions are relatively constant clay with 78%, silt 20% and sand \leq 2%.

All the clay minerals show the same distribution pattern and same concentrations at 531G and 532G. The illite principal mineral and chlorite are constant along both cores with 60% and 10% respectively. The Kaolinite presents a slight decreasing trend at the upper part of cores from 18 to 10%; at the lower part, it shows slight fluctuation with an average concentration of 20%. While the smectite shows at the upper part a slight increasing trend from 10 to 15%. At the lower part the smectite concentration ranges between 10 and 20%.

At the top of both cores the geochemical analysis shows an elevated concentration of Ti, Zn, As and Mn, and a high concentration of Cu 29 μ g/g and Pb 22 μ g/g at the top of core 532G only.

DISCUSSION AND CONCLUSION

The clay mineral assemblage in all studied structures, include smectite, illite, chlorite and kaolinite, but with dif-

ferent concentrations (Figure 6). The most marked change is perceptible at smectite percentage.

In Ginsburg mud volcano, the dominant mineral is smectite (44 - 53%), while in Meknes mud volcano, illite is the dominant mineral with 66% and smectite varies between 13% and 20%. In circular structure illite is also the dominant mineral with 62%, smectite has low concentration than Meknes mud volcano (10 - 13%) (Figure 6).

Cores 531 and 532G cover only the hemipelagic sequence. The sedimentation is not interrupted by any mud intrusion or extrusion. Hence, the distribution pattern of clay minerals at both cores could be related to climatic variation.

The elevated percentage of smectite found mainly in Ginsburg mud volcano, is unusual compared to the average regional values. High amounts of smectite were also found in mud volcanoes at the Mediterranean (Zitter et al., 2001; Zitter, 2004), in mud volcanoes at the gulf of Cadiz from the Tasyo field in the Spanish margin (Table 3) (Puertas, 2004; Puertas et al., 2004; Puertas et al., 1970).

Analysis of the fluid geochemistry of different mud volcano demonstrate that the origin of the fluid and over pressuring result from the clay mineral dehydration by the transformation of the smectite to illite (Dählmann and De Lange, 2003; Hensen et al., 2007; Sheppard and Gilg, 1996) at depth 5 – 6 km and under temperatures bet-

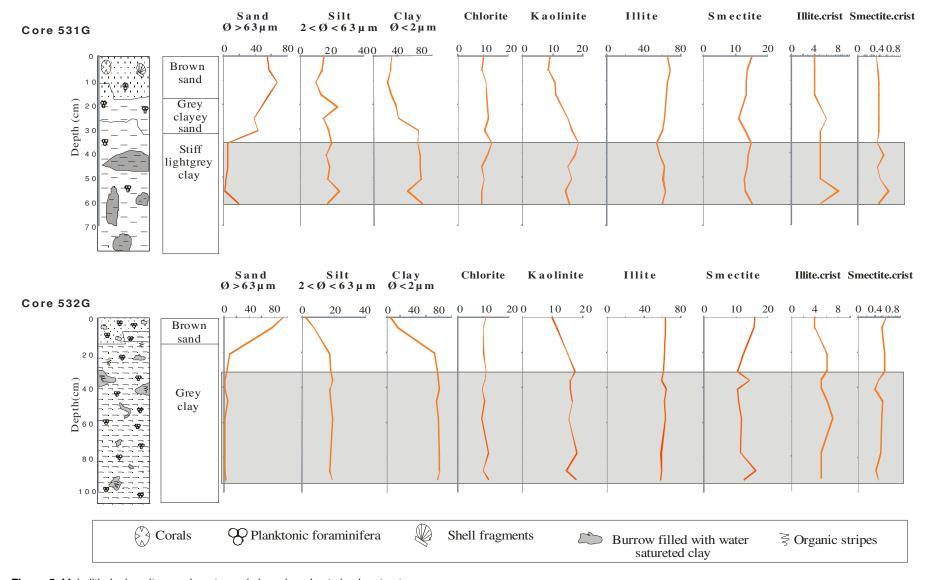


Figure 5. Main lithologic unit, granulometry and clay minerals at circular structure

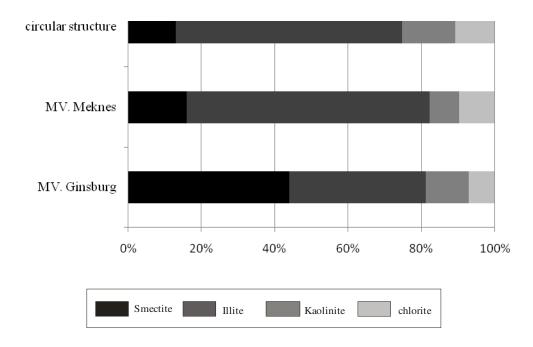


Figure 6. Comparative of average percentages of clay minerals from clay fraction of Ginsburg, Meknes mud volcano and circular structure.

Table 3. Comparative of average percentages of clay minerals from mud volcanoes of Spanish Atlantic margin (after Martin Puertas et al, 2007) and Moroccan Atlantic margin(in this study)

| Clay minerals | Atlantic Moroccan margin (in this study) | Atlantic Spanish margin (Martin Puertas et al., 2007) | | | | | |
|---------------|--|--|--|--|--|--|--|
| smectite | 30 | 18 | | | | | |
| Illite | 52 | 42 | | | | | |
| Kao+ cht | 18 | 40 | | | | | |

ween 60 and 150°C. Hence, the high amount of the smectite and the low amount of illite at the Ginsburg is not opposing the deep smectite-illite transformation. Because the reaction occurs at several kilometers deep and its products are transported along fault system causing the liquefaction of sediments and formation of mud volcanoes (Dählmann and De Lange, 2003). In other words, fluids and parents layers could have different depths and origins. Therefore, the significant difference in clay mineral concentrations between Ginsburg and Meknes mud volcano, essentially in smectite amount, may be related to different depth of source of the original material feeding the both volcanoes.

Considering an average geothermal gradient of 25 - 30 °C at gulf of Cadiz, source material rich in smectite should not exceed a depth of 3km (Merriman and Peacor, 1999). then the clay mineralogy of Ginsburg mud volcano indicate a shallowest source of the material feeding the volcano which don't undergo the burial diagenesis, witch could be reflected by very well crystallinity of smectite

(Figure 3), while for Meknes mud volcano, the clay mineralogy association is illite rich and most smectites and illites are moderately crystalline (Figure 2). It could indicate a deeper source than Ginsburg mud volcano and smectite evolved into an illite, or because the initial source is not rich in smectite.

This dissimilarity in clay mineralogy association between mud volcanoes of same area confirms different origins and depths of diapirs and fluids feeding mud volcanoes.

The geochemistry analysis of the fraction under 63 μ m shows a high content of Ti, Zn, Mn and As at the top of the cores 531 and 532G. A high concentration of Zn and As for core 521G. At Meknes mud volcano high amounts of Ti are observed along the core. As, Mo, Cd, Ag and U present a negative trend. The elements V, Cr, Fe, Co, Ni and Sb are constant at all the cores.

The elements showing an increase at the top of the cores could suggest continental contribution by the wind transport (aerosol) or by suspension. The element show-

ing an increase at the bottom of the cores can be explained by local production.

In conclusion, the high amount of smectite and minor illite content at the Ginsburg mud volcano indicate a shallow source of the matrix that does not undergo the burial diagenesis transformation (from smectite to illite) (Zitter et al., 2001). The source of the original material of Meknes mud volcano could be deeper than the Ginsburg mud volcano witch explain the high amount of illite and low amount of smectite. The geochemical analysis shows that some elements have negative trend, which could be related to local production, and others have positive trend indicating a continental input.

ACKNOWLEDGEMENTS

We thank all the scientific party of RV Logachev during TTR14 (UNESCO), especially to Pr. Micheal Ivanov. Special thanks to Pr. Mauro Frignani, Dr. Luca Bellucci, Dr Silvia Guilliani and to Dr Stefania Romero from ISMAR (CNR Bologna) - Italy. We thank also the Moroccan network of Marine sciences (REMER) and the Research center (CNRST) for the help.

REFERENCES

- Bonnin J, Olivet JL, Auzende JM (1975). Structure en nappe à l'Ouest de Gibraltar. C.R. Acad. Sc. Paris 280: 559–562.
- Cita MB, Ryan WBF, Paggi L (1981). Prometheus mud breccia. An example of shale diapirism in the Western Mediterrranean Ridge. Annales Géologiques des Pays Hélléniques 30: 543-569.
- Dählmann A, De Lange GJ (2003). Fluid-sediment interactions at Eastern Mediterranean mud volcanoes: a stable isotope study from ODP Leg 160, Earth Planet. Sci. Lett. 212: 377–391.
- Dimitrov LI (2002). Mud volcanoes the most important pathway for degassing deeply buried sediments. Earth-Sci. Rev., 59: 49-76
- Hensen C, Nuzzo M, Hornibrook E, Pinheiro LM, Bock B, Magalhães VH, Brückmann W(2007). Sources of mud volcano fluids in the Gulf of Cadiz—indications for hydrothermal imprint, Geochimica et Cosmochimica Acta. 71(5): 1232-1248.
- Kenyon NH, Ivanov MK, Akhmetzhanov AM, Kozlova EV (2006). Interdisciplinary geosciences studies of the Gulf of Cadiz and Western Mediterranean basins Preliminary results of investigations during the TTR- 14 cruise of RV Professor Logachev July-September, 2004 UNESCO Intergovernmental Oceanographic Commission Technical Series, 70.
- Kerr PF, Drew JM, Richardson DS (1970). Mud volcanoes clays, Trinidad, West Indies. Am Assoc Petrol Geol Bull 54:2101–2110
- Kozlova E, Sarantsev E, Bileva E, Blinova V, Korost D, Ovsyannikov A, Logvina E, Shuvalov A, Gurjev I, Golinchik P, Beckstein A, De Boever E, Costas S, Cunha M, Magalhaes V, Nuzzo M, Carvalho A, Rodrigues C, Santos P, Gonçalve C, Duarte J, El Moumni B (2006). Interdisciplinary geosciences studies of the gulf of Cadiz and Western Mediterranean basins Preliminary results of investigations during the TTR- 14 cruise of RV Professor Logachev UNESCO Intergovernmental Oceanographic Commission Technical Series, 70: 31-37.
- León R, Somoza L, Medialdea T, Maestro A, Díaz-del-Río V, Fernández-Puga MC (2006). Classification of sea-floor features associated with methane seeps along the Gulf of Cádiz continental margin Deep Sea Research Part II: Tropical Studies in Oceanography. 53(11-13): 1464-1481.

- Lonergan L, White N (1997). Origin of the Betic-Rif mountain belt, Tectonics 16(3): 504-522.
- Gardner JM (2000). Gulf of Cadiz /Moroccan margin, mud diapirism and mud volcanism study, introduction and geological setting. In Kenyon NH, Ivanov MK, Akhmetzhanov AM and Akhmanov GC: Multidisciplinary Study of the Geological Processes on the North East Atlantic and Western Mediterranean Margins. IOC Technical Series 56, UNESCO, p. 101.
- Gardner JM (2001). Mud volcanoes revealed and sampled on the western Morrocan continental margin, Geophys. Res. Lett. 28 (2):339–342
- Garàcia E, Danobeitia J, Verges J, PARCIFAL-TEAM (2003). Mapping active faults
- offshore Portugal (36 °N-38 °N): implications for seismic hazard assessment along the southwest Iberian margin. Geol. 31(1): 83-86.
- Gutscher MA, Dominguez S, Westbrook G, Gente P, Babonneau N, Miranda T, Mulder E, Gonthier R, Bartolome Luis J, Rosas F (2007). Tectonic shortening and gravitational spreading in the Gulf of Cadiz accretionary wedge: results from bathymetric swath mapping and seismic surveys Geophysical Research, vol. 9.
- Maldonado A, Somoza L, Pallares L (1999). The Betic orogen and the Iberian–African boundary in the Gulf of Cadiz: geological evolution (central North Atlantic), Mar. Geol. 155:9–43.
- Martín Puertas C (2004). Caracterización mineralógica de estructuras ligadas a escapes de metano en el Golfo de Cádiz. Tesis de licenciatura, Universidad de Cádiz
- Martín Puertas C, Mata MP, Díaz del Río V, Somoza L, Pinheiro LM, (2004). Caracterización mineralógica de la brecha fangosa de los volcanes de fango Anastasya y Almazán: talud medio del Golfo de Cádiz. In: VI Congr Geológico de España, 12–15 Julio 2004,Zaragoza, Spain. Geo-Temas: 191–193.
- Martín-Puertas C, Mata MP, Fernández-Puga MC, Díaz del Río V, Vázquez JT, Somoza L (2007). A comparative mineralogical study of gas-related sediments of the Gulf of Cádiz Geo-Mar Lett :223–235
- Mazurenko LL, Soloviev VA, Gardner JM, Ivanov MK (2003). Gas hydrates in the Ginsburg and Yuma mud volcano sediments (Moroccan Margin): results of chemical and isotopic studies of pore water Mar.geol, 195(1-4): 201-210.
- Merriman RJ, Peacor DR (1999): Very low grade metapelites; mineralogy, microfabrics and measuring reaction progress. In:Frey M, Robinson D (eds) Low-grade metamorphism. Blackwell, Oxford, pp. 10–60
- Mieiro CL, Pato P, Pereira E, Mirante F, Coutinho JAP, Pinheiro LM, Magalhães VH and Duarte AC (2007). Total mercury in sediments from mud volcanoes in Gulf of Cadiz Mar. Poll. Bull, 54(9): 1539-1544
- Niemann H, Duarte J, Hensen C, Omoregie E, Magalhães VH, Elvert M, Pinheiro LM, Kopf A, Boetius A (2006): Microbial *methane* turnover at mud volcanoes of the Gulf of Cadiz *Geochimica et Cosmochimica Acta*. 70(21,1): 5336-5355.
- Pinheiro LM, Ivanov MK, Sautkin A, Akhmanov G, Magalhães VH, Volkonskaya A, Monteiro JH, Somoza L, Gardner J, Hamouni N, Cunha MR (2003). Mud volcanism in the Gulf of Cadiz: results from the TTR-10 cruise. Mar. Geol. 195(1-4): 131-151.
- Ribeiro, A, Cabral J, Baptista, R, Matias L (1996). Stress pattern in Portugal mainland and the adjacent Atlantic region, West Iberia, Tectonics **15**(2): 641–659.
- Sheppard SMF, Gilg HA (1996). Stable isotope geochemistry of clay minerals, Clay Miner. 31:1–24.
- Zitter TAC, Van der Gaast SJ, Woodside JM (2001). New informations concerning clay mineral provenance in mud volcanoes, in: 36t CIESM congress, Rapp. Comm. Inter. Mer Médit. 36, Monte Carlo,p. 46.