ISSN:1998-0507 doi: http://dx.doi.org/10.4314/ejesm.v7i2.9S

Submitted: October 14, 2014 Accepted: December 04, 2014

SOCIOECONOMIC IMPACT ASSESSMENT OF INTEGRATED INDUSTRIAL ESTATE PANTNAGAR, INDIA

*ALI SEID MOHAMMED,1 UMA MELKANIA2 AND B. N. KUMAR3

¹*Department of Biology, Bahir Dar University, Ethiopia ^{2& 3}G.B. Pant University of Agriculture & Technology, Pantnagar 263 145, U.S. Nagar (Uttarakhand), India

Abstract

A Socioeconomic Impact Assessment (SIA) of Integrated Industrial Estate (IIE)-SIDCUL Pantnagar was completed in March 2010 after three years of its establishment, based on primary and secondary data collection (survey data, company's reports, websites, library and other related documents). The 276 industries established in the area have created jobs for a total of 27,812 (35% of the district industrial workers) individuals. The general public attitude (72.16% positive), impact distribution (70.56% middle class) and the general wellbeing of society around are significantly good. However, local people also voiced their apprehensions about water quality and quantity, health problems, power interruption. Population of Rudrapur town will be more than double in 20 years. While, house and land values have increased 2 to 3 times, labor force has become farming constraint. These plus the cultural prestige are forcing the local people to sell their farm lands for house building and/or daughters' marital expenditure (dowry). The rapid urbanization, increasing land value and discharge of waste are found to be derivers of the socioeconomic changes. Based on the results some mitigation measures to reduce the pressures are suggested.

Key Words: SIA, Industrial Estate, Pantnagar, India

Introduction

Economic development is the result of the interaction between natural resources and technology supported by and designed for people. Therefore, it is rightly said that all human activity, be it economic, social or anything else, are essentially directed at satisfying "needs" and "wants" of man through "altering" and "using" environmental resources. Worldwide current policy shifts are tending towards eliminating minimizing the continuing trends environmental degradation. Socioeconomic Impact Assessment (SIA) is a valuable tool to

put into effect a key sustainable development principle i.e.: "human beings are at the centre of development" (Asian Development Bank India, 2002).

Because of economic advancement and increasing urban growth, environmental problems in Asia are many and they have attracted attention around the world (Marafa, 2002). These problems are a result of growing population, economic pressures and development processes. In the urban areas of Asia and elsewhere in the world, rapid urbanization affects the state of the environment, and proposed solutions to

*Corresponding Author: Ali Seid Email: alinabiot@yahoo.com perceived environmental problems have become an integral part of the political and economic debate.

Consideration of the social impact of development project generally was until recently not an adjunct of EIAs. It would appear to be very much so even today in India, where more emphasis continues to be placed on the biophysical environment. Nonetheless, social impact analysis is gaining ground and momentum. But even then it poses special problems which make it far more than a methodological shadow of EIA. Socioeconomic Impact Assessment (SIA) represents a novel and far more complex domain.

International Association of **Impact** Assessment (IAIA, 1999) defined SIA to processes the of analyzing, monitoring and managing the intended and social consequences, unintended both positive and negative; of planned interventions (policies, programmers, plans, projects) and any social change processes invoked by those interventions. Its primary purpose is to bring about a more sustainable and equitable biophysical and human environment. While SIA tends to focus on the avoidance of adverse impacts, SIA also provides a forum for planning how to maximize the beneficial impacts of a proposed development.

Communities living in rural areas in general and in the developing countries in particular contend with a number of socioeconomic challenges industrialization and lack of awerness (Kahn, 2000). Some of the socio-economic challenges faced in rural areas include: unemployment, poor housing, ill health, food insecurity, lack of access to land for cultivation, and illiteracy (FAO, 2002; Grinspun, 2003). Furthermore, in many countries, the poverty gap between urban and rural areas has been widening (Khan, 2000) with the former attracting more investments in industries.

Three districts in the plains area of Utrakhand, namely, Dehradun, Haridwar, and Udham Singh Nagar (the study area) together account for 82% of the workers employed in 40% of the total number registered units in the State. Largest numbers of industrial workers are concentrated in Haridwar, followed by Udham Singh Nagar. Haridwar is the industrial hub of the State, and houses the largest industrial estate of the State. Some more Industrial Estates are proposed for this district Udham Singh Nagar (Rudrapur and Pant Nagar in particular) is fast emerging with industrialization of the district.

To ensure that development is managed so that it is both sustainable and contributes to industrial and community stability, major land use shifts have required the proper assessment and understanding of community interests. It is against the foregoing background that this SIA was started. Thus, the objectives of the study objective were: to assess communities' needs and expectations; to identifying people perception and attitude towards the project development activities; and to describe both negative and positive socio-economic consequences IIE- Pantnagar development activities.

Problem Statements and Objectives

The above mentioned industrial estates were established without impact assessment study, IIE Pantnagar one of which made without SIA for the reason that it had fallen in the Land of G.B. Pant University of Agriculture and Technology (GBPUAT) which is part of government land (GBPUAT staffs personal communication For this reason and after conducting reconnaissance survey we hypothesized that the local communities would have been receiving both positive and negative socioeconomic impacts due to the project. Thus, our research questions were: 1) what are the impacts of

the IIE-Pantnagar on the local people? 2) Were there symmetrical the distribution (up and down stream) of socioeconomic impacts? 3) Was there good attitude of local people towards the project? and 4) are there negative impacts that need mitigation measures?

Thus, the major objectives of the study were to: assess communities' needs and expectations; identifying people perception and attitude towards the project; and to describe both negative and positive socioeconomic consequences IIE- Pantnagar development activities.

Description of the Project

Carved out of Uttar Pradesh in 2000, the Uttarakhand (the then Uttranchal) State administration embarked on a comprehensive programme of driving industrial growth in the state. In line with the above vision of economic development of Uttarakhand, state of the art Integrated Industrial Estate (IIE) is envisaged at Sitarganj in Udham Singh Nagar district by State Infrastructure & Industrial Development Corporation of Uttarakhand Limited (SIDCUL), which is the nodal agency for promoting industrial development in the state.

According to (UUDP, 2007) the Government of India has announced a Special Package on January 7, 2003, where under 100% outright Central Excise exemption, 100% Income Tax exemption, for 5 years and at 25/30 percent for 5 years thereafter, and 15 percent capital subsidy,

subject to a ceiling Rupees 3,000,000 have been provided for certain categories of industries, together with incentives pertaining to certain existing schemes of Ministries of Commerce. Industry. SSI and Food Processing, Following etc. this announcement about 300 industrial units with an investment of more than Rs. 50 Billion have expressed their desire to set up industries in the State. Two large-scale and one relatively smaller Integrated Industrial Estates have been identified: among these three, the largest one is located in Pantnagar, near Rudrapur (about 33,000 acres), the second largest in the BHEL campus in Haridwar (about 1500 acre) and the relatively smaller one at Saggadi Growth Centre.

According to GHK Consulting, UK (2007) in 2006 Uttrakhand (the then Uttaranchal) has 300 hundred registered large and medium scale industrial units in operation. Total number of workers employed by these units was 41,777 in 2005. These industrial units, not large in number, and are concentrated mostly in the plains.

Materials and Methods Description of Study Area

The Udham Singh Nagar district is situated at 28 degree south east, 30 degree North latitude, 78 degree and 81 degree east longitude (Figure 1) and altitude is about 550 meter above sea level. The total district is Tarai and water is available at the depth of 10 to 20 meters.

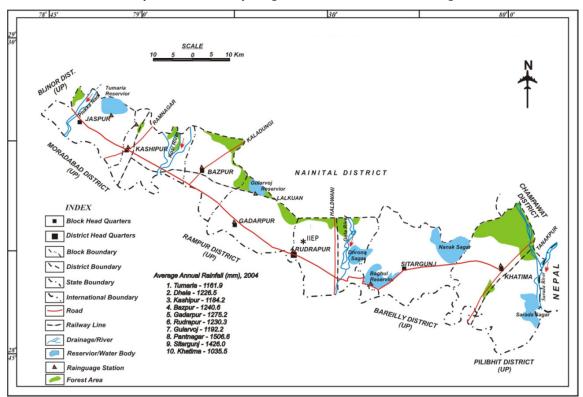


Figure 2: Location Study Site (*) in the Map of District Udham Singh Nagar (MoWR, 2009)

Data Collection

Data were collected mainly from two sources: from people living in the nearby villages and from local officials. The method applied for the data collection comprised of semi-structured questionnaire and in-depth interviews designed based on Arora and Tiwari (2007) and Edwards (2009). First, a total of 120 informants from 12 villages within 5km radius participated. Villages were visited several times at different days to conduct the survey and make observations. Second, focused group discussions (FGDs) were conducted in randomly selected four villages. Each FGDs comprised different groups of Panchayat Members (Village leaders), school teachers, political leaders, leaders of informal/formal organisations, representatives of different castes;

communities, gender and occupations. Each of the FGDs was very extensive lasting for at least 1-2 hours of duration.

Stratified random sampling technique was used to represent villagers from all sides. People mainstay was used for stratification and random numbers were used to select households. Descriptive data analysis was done by excel and analysis of variance done by SPSS software.

Results and Discussion

The area is an agriculture prime area with at least 70% of the population relying on farming and related business for livelihood and famous for its premium quality rice. Table 1 shows the details of development blocks and population as of census 2001.

Table 1: Details of Developmental Blocks and tehsils (sub-blocks) of Udham Singh Nagar District

	District						
No	Name of	Area	Name of	Population	Villages		
	the Block	(Km^2)	Tehsil	Census 2001	Inhabited	Uninhabited	Total
1	Jaspur	232	Jaspur	98279	100	5	105
2	Kashipur	185	Kashipur	86831	75	2	77
3	Bazpur	286	Bazpur	102143	113	3	116
4	Gadarpur	233	Gadarpur	104201	69	-	69
5	Rudrpur	307	Rudrpur	109730	90	-	90
6	Sitargunj	325	Sitargunj	146584	120	2	122
7	Khatima	324	Khatima	161291	89	1	90
Fores	sts	1103			23541		
Urba	n	60			403014		
	Total	3055		1235614	656	13	669

Source: District statistical Diary, 2005, district Udham Singh Nagar

Demography

Based on the 2001 India census, Rudrapur had a population of 88,720. Males constitute 53% of the population and females 47%. Rudrapur has an average literacy rate of 55%, lower than the national average of 59.5%: male literacy is 62%, and female literacy is 47%. In Rudrapur, 16% of the population is under 6 years of age (Rao, and Nandy, According 2001). Consulting, (2007) Rudrapur, the nearest center, already achieved high urban population growth rate of 38.7% in the 1980s and grew further to 43% in the 1990s. However, this trend was changed in 1st decade of the new century in to 31 %. The decline in population growth rate from 2001 did not however indicate that Rudrapur's population growth rate will stabilize at that level. As the economy of the town grows, it will attract more migrant laborers, which will increase the population growth rate. At the present growth rate of 3 - 4% per annum, given the 2001 initial population it will reach 180,000 by the year 2020.

Socio Economic Impacts

Public Perception and Attitude towards the Project

The industrial estate was viewed by the people to be desirable in hastening the development of the two local municipalities (*Rudrapur* and *Lalquan*) and the nation in terms of improved income and employment opportunities. The questionnaire survey result showed that a significant proportion of people (72.16 percent) living around the project have positive attitude (Table 2). The general public attitude analysis also shows highly significant positive volubility and public affection.

Table 2: Pulled Percentage Values of Attitude Assessment

Item	Positive	Negative	Neutral	Response rate	F value	
Valubility	81.19**	16.83	1.98	96.19	.3616657E+02	
Community impact	68.75	19.79	11.46	91.43	.4816605E+01	
Lack of opposition group	60.20	12.24	27.55	93.33	.1256559E+01	
Importance to the community	63.54	31.25	5.21	91.43	.5155259E-06	
Zeal	87.13**	12.87	0.00	96.19	.8312248E+02	
Average	72.16**	18.60	9.24	93.71	.5458685E+02	

^{**} Highly significant at (0.01) and ns= not significant

Impact on Social Group

Villages found in the southern side of the project site (100%) said there is no emerging social group. Though 100 percent of respondents from the southern villages agreed that there is no new social group, but it is not statistically significant because more respondents of the Villages in the Northern and Western side are not experiencing more social transformation due to township which is more towards Rudrapur.

Table 3: Public Response Regarding Emergence New Social Group and Existence of Conflicting

Groups			
Item No. / Villages	Positive	Negative	F value
7. Immergence of new group			
Villages in the North	46.67	53.33	
Villages in the West	39.39	60.61	
Villages in the South	0.00	100.00	
Average	19.35	80.65	.4323229E+01 ns
8. Conflicting group			
Villages in the North	19.35	80.65	
Villages in the West	0.00	100.00	
Villages in the South	8.33	91.67	
Average	9.23	90.77**	.1058799E+03 **

^{**} Highly significant at (0.01) and ns= not significant

As shown in the table above, the significant proportion of respondents also mentioned that there is no conflicting group in the villages of IIE Pantnagar vicinities. This means, the diversity of the native people could help to absorb the limited number of new comers from other states or the tolerant culture of Indian would explain it.

Impact Distribution among Economic Classes

Informants' response in relation to impact distribution is asymmetrical and not well

differentiated (Table 4). As the middle class is significantly dominant group, the southern villages suggest that both positive and negative impacts (good and the bad) are more on the middle class. However, villages in the North and West have opposing views. As it is common psychological response people are expected to say they lost more and received less, the non significant distribution of responses would tell us there is no much difference in impact distribution.

Table 4: Impact distribution on different socioeconomic classes

Dominant Economic Group						
Item				F value		
Villages	Rich	Medium	Poor	(ANOVA)		
Villages in the North	19.35	61.29	19.35			
Villages in the West	6.25	62.50	31.25			
Villages in the South	9.09	87.88	3.03			
Average	11.57	70.56**	17.88	.1993637E+02		

^{**} Highly significant at (0.01) and ns= not significant

Health Impacts

Health related assessment questionnaire response is generally negative (Table 5). The major health complaints are breathing problems (all villages) plus skin diseases in the southern side (downstream). While some informants from the southern side indicated that sometimes, their domestic animals have died drinking contaminated water. Most people said "the river water is completely useless." However, they had been using it for irrigation purposes. Though it was not in the scope of our study a question was raised as to 'why they did so?' during our FGD. Their response was "we do not have other option."

Table 5: Health Related Issues due to IIE Pantnagar

Tuble 5. Health Related 155465 due to HET anthagar					
Item	Highly	Moderately		F value	
	Negative	Negative	Positive		
1. Health problem				.1092640E+02	
-	66.85*	15.21	17.94		
2. Specific Diseases				.4871206E-02 ns	
mentioned		49.44	50.56		

^{*} Significant at (0.05) and ns= not significant

Impact on Social Organizations

Communities around the vicinity of the IIE indicated that there is significant change on their village level social organizations (Table 6). For most of the villages studied their proximity to Rudrapur town had changed their way of life due to growth of the town.

Table 6: Summary of Responses Regarding Village Level Social Organizations

Item			Highly	
	Positive	Negative	negative	
	(%)	(%)	(%)	F Value
				.1551668E+02
Social Organization Change	19.77	31.40	48.83**	
Effect of Change	24.03	13.01	62.96*	.6085888E+01
Social Environment	62.96**	13.01	24.03	.7751263E+02
Security	8.56	31.37	60.07**	.2403683E+02
Absence of Hazard risk	70.53**	29.47	0.00	.1297584E+02

^{**} Highly significant at (0.01), * Significant at (0.05)

Though, it can be considered as direct consequence of urbanization, it is also due to array of external variables associated with population and economic growth due to industrialization. Form responses to open ended questioners few people indicated that there is a tendency of nuclear family formation and community fragmentation do to urbanization and so called 'modern way of life'.

Impact on Basic Natural Resources (Soils and Water)

The summery of closed-ended questionnaire come up with proportional reply for both negative and positive impact on water and soil resources. The open-ended responses, however, indicated that there is asymmetrical impact on these resources. Respondent from the southern village (downstream) indicated the existence of great water pollution and as a result 'Beygul' River has become useless except for irrigation.

While respondents from the western side claim regarding the deepening of ground water table, key informants from villages indicated that a number of farmers were fooled and sold their top fertile soils during the construction phase of IIE. The cost of 100 cm, one hectare top soil was 100,000 Rupees. But, the claim of the two sides diluted by the lack of impact on the north, for most people living in northern side are people working in government jobs (not farmers).

It was just as an exercise that farmers from away from the town were asked: would you like to sell your land for building? On every face there was a look saying something like: "are you fool?" or "what a silly

question!" Then the sole answer was "Of course, I will sell it, who wouldn't?", and some of add "I can buy a larger plot somewhere else, build a house and do so many things that I was not able to do it before.

Economic Impacts Employment

The industrial estate provides employment for 27,812 workers in the fully established industries and a lot more in self established service giving sectors of mainly in the immediate vicinity, Rudrapur and Lalkuan towns. The proportion of employee from the state (18925) is more than twice those from other states (8887) (Figure 2).

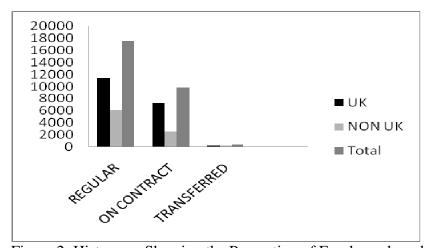


Figure 2: Histogram Showing the Proportion of Employee based on Capacities Classes

Indeed the SIDCUL management has made a good effort to insure that industries gave more chance of employment for local residents. Another fact is that, so far only limited number of new major labor intensive industries entered the area since the start of its operation in 2004. They are also highly capital and/or technology intensive. These can be another explanation for why people view employment is a weak impact or said that many of the workers are outsiders. In this regard, the problem seems beyond the control of SIDCUL management, since the decision for locating an industry in the estate is decided by the investors and not by the management.

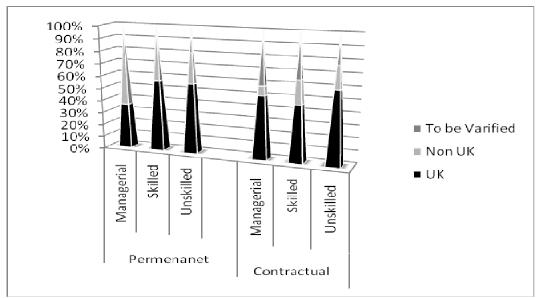


Figure 3: The Proportion of Labor Force from and out of Uttrakahand (UK) State in Different Capacity Classes (Data Source SIDCUL office, 2010)

The direct economic impact IIEPantnagar can be seen in terms of 27812 employee monthly salary and government revenues. The employment figure covers about 35 percent of industrial workers in the state. Regardless of the tax concession, during the first stage of formation (2004/5) the state government gross fixed capital increases 71 percent and profits increased by 97 present (India stat, cited in Mittal et al., 2008). This additional income can be used by local governments to meet the expanding needs of their people.

Impact on Local Business and Housing

Although difficult to quantify, the major indirect economic impact is on the local business and housing. Most of the people interviewed, including the key informants, agreed that one of the most discernible impacts of the project has been the increase in local business activities. Market vendors and small *sari-pari* (clothes) store owner's indicated that when the estate was opened their business volume doubled or tripled because of the influx of new customers. These new customers, according to them, were mostly construction and industries

workers. They noted, however, that once construction was finished the volume of their business activities also went down.

The pressure on housing is shown by the increasing commercial housing in the area and the emergence of a new class of houselords who rent houses (1000 - 2000 Rupees) to the incoming population. This makes the current prices of residential lots (1,000,000 – 2,000,000 Rupees per hectare) is 3 to 4 times higher than it was before and have been increasing fast as Rudrapur is becoming one of the metropolis cities. The "Metropolis City" housing project which is being developed by the Assotech Supertech (JV) is just in front of the IIE Pantnagar. A third floor resident house is priced at about 3,300,000 Rupees per 93 m² (1000 square feet) excluding additional service costs.

Without added resources, the rapid increase in population could be a big headache for the concerned local governments. But, is fortunate that the corresponding increase in local government revenues made possible by the entry of the big industries in the estate and other allied service industries inside and outside the

estate greatly helped the local government officials in meeting the expanding demand for municipal services.

Other Observed Socio-Economic Changes

The data collected from the sample clearly shows that overall living standard of the families has improved due to IIE Pantnagar project implementation. Following positive changes are noteworthy.

There is significant increase in the proportion of workers in the regular employment, especially with contractors as daily wage earners.

Diversification of income and employment avenues through income generation schemes, towards business and other self employment activities, is taking place and there is improvement in the housing standard.

The quality of health care has also improved due to enhancement of diagnostic hospitals with the introduction of new investment opportunities in Rudrapur town. Service giving sector in general and those starting small business were happy with the improvement of the local business climate brought about by the influx of new manufacturing and service industries and by the influx of people into the area. But some are quick to cite the problem of rising cost of housing and consumer products, and the need to provide social services to the increasing number of people.

Although, the Industrial Estate is established on government land, some informants cited displacement of families due to labor and land price increase coupled with culture pressure. Those families who are uprooted from their residences due to the residual impact of the industrial estate development are suffering from the loss of their original means of livelihood, mostly farming. However, the cost of land has increased due to the coming of the IIE and families indirectly affected by the project might not have received full and adequate compensation by selling their land.

With rapid increasing population of both Rudrapur and Lalkuan town the influx of 32 percent of the employee and their families from other states will make its contribution. These towns seem experiencing some of the pains of rapid (unplanned) urbanization and the demand for essential social services such as medicine, education and protective services, as well as water and electricity. Even market vendor's and store owners who expressed their satisfaction by increase local business activities also expressed power frailer as constrain for their businesses.

From our study we can be able to identify major issues as: Drivers, Impacts, Pressures, Status and Response (DIPSR) model (Figure 4) showing the key interlinked close and effect dynamics of socioeconomic environment.

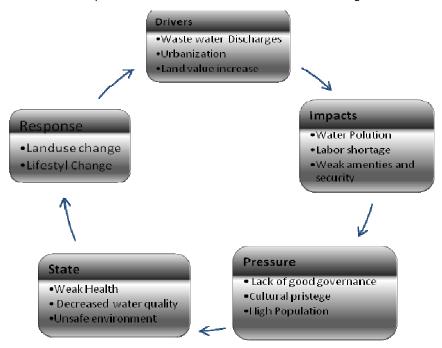


Figure 4: DIPSR diagram of the IIE Pantnagar

As **DIPSR** the diagram reveals appropriate mitigation, to avert the unexpected consequence of unplanned landuse change and environmental pollution, actions must be focused on releasing the pressure. Thus, we recommend monitoring of industrial west disposal; urbanrural land use classification and planning; equitable water and power distribution; and improving infrastructural and security facility, and provision of technical training for the local people.

Conclusions

From the study it can be concluded that even at its present level of development, the Industrial estate brought about some visible beneficial impacts and drawbacks. There is definite increase in local business activities, local government income, and employment opportunities. Potential residual impacts that would result from the development include increase in population, improved public transport services for the local area,

improved landscape and visual amenity, improved recreational opportunities, provision of more varied services and amenities, increased opportunity and scope for future economic investment, and a rise in the value of local land and property. Finally, the proposed mitigations are provision of beneficial infrastructure to the local area, promoting healthier lifestyles, and attracting investment into the local area. This would all contribute to the regeneration of the area.

Acknowledgement

We acknowledge with gratitude the Ethiopian Embassy in India and G.B. Pant University of Agriculture and Technology (GBPUAT) for sponsorship extended to us for undertaking the study; the Infrastructure & Industrial Development Corporation of Uttarakhand Limited (SIDCUL) and Local administrative staff for their assistance and cooperation; and Dr. R. K. Srivastava and Dr. M. E. Ansari of GBPUAT for their professional help.

References

- Arora, A. and Tiwari, G. (2007). A Handbook for Socio-economic Impact Assessment (SIA) of Future Urban Transport (FUT)
 Projects, Transportation Research and Injury Prevention Program (TRIPP),
 Indian Institute of Technology, New Delhi
- Asian Development Bank India, (2002). Social Assessment. http://www.adbindia.org/project/II4SocialAssessment, (Accessed on 10 June, 2010).
- District Statistical Diary, (2005). District *Udham Singh Nagar*. India
- Edwards, M. (2009), Community Guide to Development Impact Analysis. http://www.uwes.edu. (Accessed on 01 May, 2010).
- Food and Agricultural Organization [FAO]. (2002). Rural development: some issues in the context of the WTO negotiations on agriculture. Rome: FAO.
- Grinspun, R. (2003). Exploring the links among global trade, industrial agriculture, and rural underdevelopment. In L.L. North & J. D. Cameron (Eds.), Rural progress rural decay: a neoliberal adjustment policies and local initiatives, pp. 46 56. Bloomfield, CT: Kumarian Press, Inc.
- Khan, M.K. (2000). Rural poverty in developing countries: issues and polices. IMF Working Papers.
- GHK Consulting, UK, (2007), Uttaranchal Urban Development Project (UUDP) Revised Draft Final Report, Volume 6 of 9. Appendices 2–10: Situation Analysis. Asian Development Bank (ADB).

- Indian NGOs Pvt Ltd., (2009). *Brief About Udham Singh Nagar District*. http://www. IndianNGOs.com. (Accessed on 01 May, 2010)
- International Association for Impact Assessment (1999). Inter Organizational Committee on Guidelines and Principles for Social Impacts Assessment. http://www.iaia.org/modx/assets/files/Principles%20of%20IA_web.pdf. (Accessed on July, 2008).
- Marafa, L.M. (2002). Socio-ecological impact and risk assessments in the urban environment: a multidisciplinary concept from Hong Kong. *The Environmentalist*, 22: 377–385.
- Mittal, S., Tripathi, G., Sethi, D. (2008).

 Development Strategy for the Hill

 Districts of Uttarakhand. Indian

 Council for Research on International

 Economic Relations (ICRIER)
- Rao, K.S. and Nandy, S.N. (2001). Land Use Pattern and Population Pressure in Uttaranchal, ENVIS Bulletin: Himalayan Ecology & Development, Volume 9, No. 1.
- State Infrastructure & Industrial Development Corporation of Uttarakhand Ltd. (SIDCUL), (2010a.). *IIE Sitarganj Investors Paradise*. http://www.sidcul.com
- SIDCUL, (2010b), Details of Employment in the industries, IIE-Pantnagar as of January 2010. Unpublished Data.
- Uttaranchal Urban Development Project (UUDP) (2007). Revised Draft Final Report. Volume 6 of 9. Urban Development Department, Government of Uttaranchal, India.