# MINERALOGICAL CHARACTERISTICS OF HARMATTAN DUST IN ILORIN, SUB-SAHARA AFRICA

Falaiye, O. A.<sup>1</sup>, Yakubu, A. T.<sup>1</sup>, Aweda, F. O.<sup>1</sup>, and Abimbola, O. J.<sup>2</sup>

<sup>1</sup>Department of Physics, University of Ilorin, Ilorin, Nigeria,. <sup>2</sup>Physics Department, College of Education, Azare, Nigeria. Corresponding Author: sesantayo2001@yahoo.com or falaiye.oa@unilorin.edu.ng (Received: 11<sup>th</sup> April, 2013; Accepted: 22<sup>nd</sup> April, 2013)

#### ABSTRACT

Mineralogical study was carried out on harmattan dust samples collected over Ilorin (8° 32' N, 4° 34' E) sub-Sahara region of West Africa. Minerals such as quartz  $[SiO_2]$  (76.5%), gibbsite  $[Al(OH)_3]$  (7.1%), rutile  $[TiO_2]$  (5.8%), goethite  $[Fe_2O_3,H_2O]$  (4.6%), halloysite  $[Al_4Si_4O_{10}(OH)_8, 8H_2O]$  (3.9%) and kaolinite  $[Al_4Si_4O_{10}(OH)_8]$  (2.1%) were detected. Quartz, halloysite, microcline and mica were similarly identified in harmattan dust sampled at Ile-Ife. However, gibbsite, rutile, goethite which were identified at Ilorin were not detected at Ile-Ife, while microcline and mica detected in Ile-Ife were not observed at Ilorin. The mineralogical composition of the harmattan dust at a locality is most probably determined by the source and the distance from the source of the harmattan dust.

Keywords: Bodele Depression, Harmattan Dust, Mineralogy, Ilorin.

#### INTRODUCTION

During the period of this study (November to March), the West African region experiences the prevailing north-easterly wind regime known as Harmattan (Falaiye et al., 2003). This dry wind transports and deposits the Saharan dust over the entire region and extends as far as to the Gulf of Guinea. The dust plumes predominantly originate from the Bodele Depression in the Chad Basin (Bertrand et al., 1979) and accounts for the dust particles deposited over the region. According to Balogun (1974), two sources of dust plumes were identified and these include the dust originating from the region around Mauritania, Algeria and Morocco which accounts for most dust observed over the Atlantic extending as far west as the Barbados Island and dust originating from the Chad Basin which accounts for the dust observed over countries around the Gulf of Guinea and as far as South America (Glaccum and Prospero, 1980; Shutz et al., 1981; Prospero et al., 1981; Muhs et al., 1990; Ott et al., 1991; Rognon and Coude'-Gaussen, 1996.

Since the last few decades, the enormous spread of Saharan dust outbreaks can be witnessed using satellite imagery; hence the identification of the Faya Largeau, Chad, as the key source area of north-west African eolian dust (McTainsh and Walker, 1982). This was confirmed using satellite images (Prospero *et al.*, 2002, Stuut *et al.*, 2005). Several selective transport mechanisms were recognized along the pathways of dust: downwind decrease in grain size of the windblown material from ~90 mm on the Cape Verde Islands (Glaccum and Prospero, 1980) to ~5 mm in the Caribbean (Talbot et al., 1986) and downwind depletion of quartz grains and enrichment of clay minerals, related to the relatively larger mass median diameter of quartz, and, consequently, its greater settling velocity in the atmosphere (Glaccum and Prospero, 1980). Since the majority of land-derived sediments in this part of the Atlantic Ocean are of eolian origin, often the terrigenous sediment fraction was taken to be windblown (deMenocal et al., 2000; Moreno et al., 2001; Sarnthein et al., 1982), although admixture of fluvial-transported or laterally adverted sediments were found to play a role as well (Holz et al., 2004; Koopmann, 1981; Ratmeyer et al., 1999; Zabel et al., 1999). Hence the collection of dust sample at a site can also be used to do a reconstruct of the Aeolian origin of the dust and associated environmental changes.

Harmattan dust production in the Chad Basin was estimated to be up to 6.3X10<sup>8</sup> and 7.1 X 10<sup>8</sup> t/yr in 1981 and 1982 respectively (McTanish and Walker, 1982). In Sahelian and Saharan Africa, harmattan dust transport is accomplished by the north-easterly trade winds (Schwarghart, 2007). The effect of this dust is seriously felt on the environment (Falaiye, 2008; Adefolalu, 1984; Adedokun *et al.*, 1989). Health cases such as, cough, catarrh and respiratory related diseases, are mostly reported in the hospitals during the harmattan period (Carlson and Prospero, 1972; Shutz, 1980).

The great sensitivity of dust emissions to climate has been recognized, not only for the potential feedback mechanism of dust production and desertification (Prospero and Lamb, 2003) but also for the various roles eolian material deposited to the ocean surface may potentially have (Stuut *et al*, 2005). In some cases it may be responsible for new production in areas where the iron-rich dust acts as a fertilizer (Martin and Fitzwater, 1988), whereas in other regions it may cause starvation of marine organisms, e.g., because of the fungi carried along with the dust (Shinn *et al.*, 2000).

The Harmattan is influenced largely by the variability in the incursion of air pressure into the Saharan region. This fact has been pointed out by various meteorological observers (Samway, 1975; Adedokun *et al*, 1989). High pressure to the north of Bodele Depressions intensifies the north-easterly trade winds leading to an increase entrainment of dust in the Bodele Depression (Adedokun *et al.*, 1988; Schwanghart and Schutt, 2007).

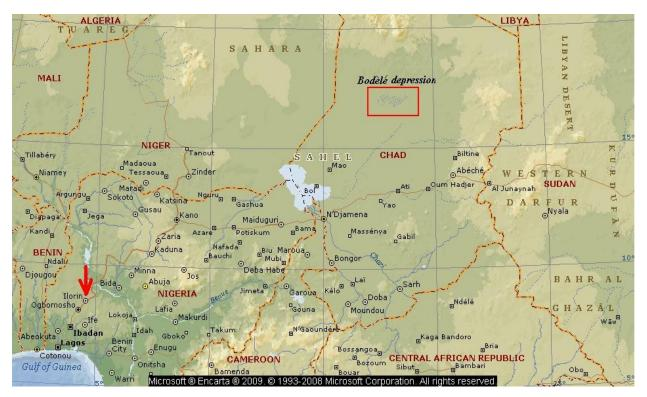
Falaiye (2008) reported that the aerosol optical thickness (AOT) during the Harmattan months can be extremely high and ranges from 1.0 to 4.0. This contributes significantly to the attenuation of incoming solar radiation, thereby leading to reduced visibility (Pinker *et al.*, 1994). The harmattan spells are often accompanied by droplets in the evening and early morning temperatures associated with an oscillation of the

axis of the subtropical high (Adedokun, 1978; Adedayo, 1980; Adedokun *et al.*, 1989). The dust spell may last up to three to five days, but on occasions of advection of dust from a line rather than a point source, the persistence may be longer than ten days (Adedayo, 1980; Adedokun *et al*, 1989).

This paper intends to give a report on the preliminary mineralogical investigation conducted on harmattan dust deposited over Ilorin ( $8^{\circ}32' N$ ,  $4^{\circ}34' E$ ). This study is a follow up to the effort of Adedokun et al. (1989) who conducted a similar study in Ile-Ife (7.29°N, 4.34°E). Earlier studies on atmospheric aerosol optical depth over Ilorin have not included the mineralogical analysis of the harmattan dust. Stuut et al. (2005) conducted a similar study along a transect up the west African coast, between Latitudes 40°N and 20°S and Longitudes 20°E and 20°W. These region falls within the source point of the dust, i.e., Bodele's Depression and Faya Largeau and the trajectories of its motion. Hence, a study of this type at Ilorin  $(8^{\circ}32' N, 4^{\circ}34' E)$  will enhance and add to the understanding of the effect of the harmattan dust on the climatology of the region.

# SITE DESCRIPTION

Ilorin (8°32' N, 4°34' E), a city in the sub-Sahel region of the central state of Nigeria in West Africa, is in the transition zone between the deciduous forest of the south and the savanna of the north. Precisely, Ilorin is located at the upper tip of the guinea-savanna zone with a mean monthly average temperature of about 30.2° C and average annual rainfall of about 873 mm (Olaniran, 1991a&b).



**Figure 1:** Experimental Location (Indicated by the Red Arrow) and the Possible Source of the Harmattan Dust (Indicated by the Red Rectangle)

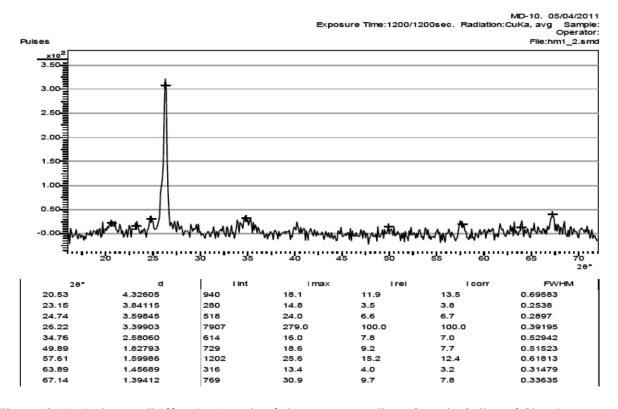
### MATERIALS AND METHODS

Clean Petri-dishes were exposed on an elevated platform in twelve different locations around Ilorin metropolis including the University of Ilorin. Some of the dishes were exposed to collect dust particles for a period of 24 hours, others for a week and some over a period of three months (January-March). A total of 36 samples were collected and stored in desiccators prior to analysis in order to avoid contamination which could influence the results. During the collection process, measures such as keeping the sample containers away from public roads and high ways were taken in order to minimize the input of local dust.

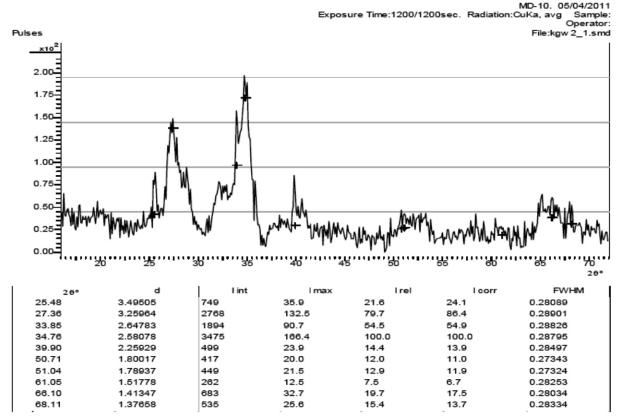
Mineralogical analysis was carried out on the harmattan dust samples collected from each location. Sample from each location stored in a sample bottle was pressed on a sample holder and mounted in the XRD (X-ray diffraction) machine and analysis was conducted on the samples. The XRD machine, model MD-10, installed with an X-ray tube radiating  $C_u K_a$  within a wide range of angles and operating at 25 kV, 0.4 mA. The diffractogram of the samples was interpreted by matching the peaks obtained to those of standard minerals established by Brown (1951), Carrol (1970) and JCPDS (Joint Committee on Powder Diffraction Standard) (1980) mineral powder diffraction file.

# **RESULTS AND DISCUSSION**

Typical diffractograms of the mineralogical analysis of the aerosol samples are presented in Figures 2 and 3. The figures show that quartz, gibbsite, rutile, goethite, halloysite and kaolinite are the major constituent



**Figure 2:** Typical X-ray Diffraction Result of the Harmattan Dust Sample Collected Showing a Single Peak.



**Figure 3:** Typical X-ray Diffraction Result of the Harmattan Dust Sample Collected Showing Multiple Peaks.

minerals present in the harmattan dust that is collected over Ilorin. The results show that quartz is dominant as it constitutes an average of 76.47% of the dust sample while other minerals are present either in small quantities or traces as shown in Table 1. These results are in line with that of Adedokun *et al.* (1989) except that microcline and mica which were detected at Ile-Ife (Adedokun *et al.*, 1989) were not observed in Ilorin.. Results obtained from Ilorin and Ile-Ife are compared in Table 1. Minerals such as gibbsite, rutile and goethite are found at Ilorin but are not present at Ile-Ife. Ile-Ife is situated some 125 km south of Ilorin. Rutile and goethite being relatively heavier minerals (see Table 1) may have been fully deposited before the harmattan dust reaches Ile-Ife. This could account for the nondetection of both minerals at Ile-Ife.

**Table 1:** Percentage Proportion of Minerals Present in Harmattan Dust at Ilorin ComparedTo that of Ile-Ife (Adedokun et al., 1989).

Mineral	Specific Gravity	Ilorin (%)	Ile-Ife (%)
Quartz [SiO <sub>2</sub> ]	2.65	76.47	74.78
Gibbsite [Al(OH) <sub>3</sub> ]	2.35	7.09	-
Rutile [TiO <sub>2</sub> ]	4.2	5.78	-
Goethite [Fe <sub>2</sub> O <sub>3</sub> .H <sub>2</sub> O ]	4-4.2	4.59	-
Halloysite [Al₄Si₄O10(OH)8.8H2O]	2.6	3.93	1.45
Kaolinite [Al $_4$ Si $_4$ O $_{10}$ (OH) $_8$ ]	2.6	2.09	10.29
Microcline [KAlSi <sub>3</sub> O <sub>8</sub> ]	2.56	-	17.63
Mica $[Si_4O_{10} Sheet Structure]$	2.7-3.1	-	2.54

(Source of Specific Gravity: Read, 1973)

However, microcline and mica have specific gravity values that are in the range of that of quartz, halloysite and kaolinite. The non detection of microcline and mica at Ilorin could not be explained on the basis of specific gravity. Perhaps the microcline and mica may have been lifted and transported higher above the Ilorin location but deposited at Ile-Ife. Perhaps, the composition of the Ilorin and Ile-Ife harmattan dust could have been different due to different sources.

Both results however indicate that the harmattan dust is quartz abundant. Quartz abundance can be associated with loose sandy sedimentary rock whose topsoil is subjected to continuous wind action and consequent erosion.

# CONCLUSION

Harmattan dust lifting, transportation and deposition, occur naturally. Studies have identified two key sources, the region around the Mauritania, Algeria and Morocco and the Bodele Depressions in the Chad Basin, which is mainly responsible for the harmattan-dust deposited across Nigeria (Balogun, 1974).

In this study, mineralogical constituent of harmattan-dust deposited in Ilorin is investigated, and minerals such as quartz, gibbsite, rutile, goethite, halloysite and kaolinite were found to be present in various quantities with quartz the most abundant. The constituents compared with the result of a similar study carried out by Adedokun et al (1989), at Il-Ife, Nigeria, which also showed that quartz is the most abundant constituent. Some minerals such as gibbsite, rutile and geothite found to exist in the harmattan dust deposited at Ilorin are not present in the dust deposited at Ile-Ife, while microcline and mica found at Ile-Ife are not present in the dust deposited at Ilorin. The mineralogical composition of the harmattan dust at a locality is most probably determined by the source and distance from the source of the harmattan dust.

#### REFERENCES

Adedayo, S.I. 1980. Pronounced Dust Haze Spell Over Nigeria. 2-11 March, In Pre-WAMEX Symposium. Adefolalu (ed) Lagos. Nigeria: Leo printers, pp 270-300, 1980.

- Adedokun, J. A. 1978. West African precipitation and dominant atmospheric mechanism. *Arch. Met. and Geophy Biokl.* Series A. 27, 289-310.
- Adedokun, J.A., Adeyefa, Z.D., Okogbue, E., and Holmgren, B. 1988. Measurements of Solar and Longwave Radiation over Ile-Ife, Nigeria. *AIP Conf. Proc.* 320, 179-190.
- Adefolalu, D.O. 1984. On Bioclimatological Aspects of Harmattan Dust Haze in Nigeria. Arch. Met. and Geophy Biokl. Series B. 33, 387-404.
- Adedokun J.A., Emofurieta, W.O., and Adedeji, O.A. 1989. Physical, Mineralogy and Chemical Properties of Harmattan Dust at Ile-Ife, Nigeria. *Journ of Theor and App. Clim.*, 40(3), 161-169.
- Balogun, E.E. 1974. The Phenomenology of the Atmosphere over West African. Proceedings of Ghana Scope's Conference on Environment and Development in West African. *Ghana Academy of Arts and Science* pp19-31.
- Bertrand, J., Cerf, A., and Domergue, J.K. 1979. Repartition in Space and Time of Dust Haze South of the Sahara, *W.M.D.* 538, pp 409-415.
- Brown, G. (ed). 1951. The X-ray Identification and Crystal Structures of Clay Materials. *Mineralogical Society London* pp 489-516.
- Carlson, T.N., and Prospero, J.M. 1972. The largescale Movement of Sahara Air Outbreak over the Northern Equatorial Atlantic, *Journ. of App. Met.*, II, pp 283-297.
- Carrol, D. 1970. Clay Minerals: A guide to their Xray Identification. *Geology Society of America special paper* 126, 75pp.
- deMenocal, P.B., Ortiz, J., Guilderson, T.P., Adkins, J., Sarnthein, M., Baker, L., and Yarusinsky, M. 2000. Abrupt Onset and Termination of the African Humid Period: Rapid climate responses to gradual insolation forcing, *Quat. Sci. Rev.* 19, 347-361.
- Falaiye, O.A. 2008. Seasonal Variability of Aerosol Optical Thickness and Precipitable Water at a Tropical Station (Ilorin, Nigeria). Ph.D Thesis, University of Ilorin, Nigeria, 279pp.
- Falaiye, O.A., Aro, T.O., and Babatunde, E.B.

2003. Inter-annual Variation of Aerosol Optical Depth at Ilorin (8°32?N, 4°34?E), a Central State of Nigeria, *Zuma Journ. of Pure and App. Science* 5/2, 197-204.

- Glaccum, R.A., and Prospero J.M. 1980. Saharan aerosols over the tropical North Atlantic Mineralogy, *Mar. Geol.* 37(34), 295-321.
- Holz, C., Stuut, J.-B.W., and Henrich, R. 2004. Terrigenous Sedimentation processes along the continental margin off NW-Africa: Implications from grain-size analyses of surface sediments. *Sedimentology* 51(5), 1145-1154.
- JCPDS. Mineral Powder Diffraction files Vols. I and II. 1980. Publication International Centre for Diffraction Data. Park lane U.S.A. Vol. I (1168pp.) and Vol. II, 484pp.
- Koopmann, B. 1981. Sedimentation von Saharastaub im subtropischen Nordatlantik wa "hrend der letzten 25.000 Jahre. Meteor Forschungsergeb., Reihe C, 35, 23-59.
- Martin, J.H., and Fitzwater, S.E. 1988. Iron Deficiency Limits Phytoplankton Growth in the Northeast Pacific Subarctic. *Nature*, 331, 341-343.
- McTanish, G.H., Walker, P.H. 1982. Nature and Distribution of Harmattan Dust. *Geomorphology*, 26, 417–435.
- Moreno, A., Targarona, J., Henderiks, J., Canals,
  M., Freudenthal, T., and Meggers, H.
  2001. Orbital forcing of dust supply to
  the North Canary Basin over the last 250
  kyr. *Quat. Sci.* Rev., 20, 1327-1339.
- Microsoft® Encarta® 2009 [2009]. Redmond, WA: Microsoft Corporation 2008.
- Muhs, D.R., Bush, C.A., Stewart, K.C., Rowland, T.R., and Crittenden, R.C. 1990. Geochemical evidence of Saharan dust parent material for soils developed on Quaternary limestones of Caribbean and western Atlantic islands. *Quat. Res.* 33, 157-177.
- Olaniran, O. J. 1991a. Rainfall Anomaly Patterns in Dry and Wet Years over Nigeria. *Int. Journ. of Clim.* 11:177-204.
- Olaniran, O.J. 1991b. Evidence of Climatic Change in Nigeria Based on Annual Series of Rainfall of Different Daily Amounts, 1919-1985. *Climatic Change* 19:319-341.
- Ott, S.-T., Ott, A., Martin, D.W., and Young, J.A.

1991. Analysis of a trans-Atlantic Saharan dust outbreak based on satellite and GATE data. *Mon.Weather Rev.*, 119(8), 18321850.

- Pinker, R.T., Idemudia, G. and Aro, T.O. 1994. Characteristic Aerosol Optical Depths During the Harmattan season in sub-Sahara Africa. *Geoph. Res. Lett.* 24(3), 685-688.
- Prospero, J.M., and Lamb, P.J. 2003. African droughts and dust transport to the Caribbean: Climate change implications. *Science*, 302, 1024-1027.
- Prospero, J.M., Glaccum, R.A., and Nees, R.T. 1981. Atmospheric transport of soil dust from Africa to South America. *Nature*, 289, 570-572.
- Prospero, J.M., Ginoux, P., Torres, O., Nicholson, S.E., and Gill, T.E. 2002. Environmental characterization of global sources of atmospheric soil dust identified with the NIMBUS 7 Total Ozone Mapping Spectrometer (TOMS) absorbing aerosol product. *Rev. Geophys.*, 40(1), 1002. doi:10.1029/2000RG000095.
- Ratmeyer, V., Fischer, G., and Wefer, G. 1999. Lithogenic particle fluxes and grain size distributions in the deep ocean off northwest Africa: Implications for seasonal changes of aeolian dust input and downward transport. *Deep Sea Res.* Part I, 46(8), 1289-1337.
- Read, H.H. 1973. Rutley's Elements of Mineralogy. 26<sup>th</sup> Editon. Jolly and Barber Ltd., Rugby. Great Britain.
- Rognon, P., and Coude'-Gaussen, G. 1996. Paleoclimates off NW Africa (28 35\_N) about 18,000 yr BP based on continental eolian deposits. *Quat. Res.* 46, 118-126.
- Samway, J. 1975. A Synoptic Account of an Occurrence of Dense Harmattan Dust in Kano in February 1974. *Savanna* 4, pp187-190.
- Sarnthein, M., Thiede, J., Pflaumann, U., Erlenkeuser, H., Fu<sup>"</sup> tterer, D.,

Koopmann, B., Lange, H., and Seibold, E. 1982. Atmospheric and oceanic circulation patterns off northwest Africa during the past 25 million years, in Geology of the Northwest African Continental Margin, edited by U. Von Rad, K. Hinz, M. Sarnthein, and E. Seibold. *Springer*, New York, pp545 604.

- Schwanghart, W., and Schutt, B. 2007. Meteorological Cause of Harmattan Dust in West Africa. *Geomorphology* 95, 412-428.
- Shinn, E. A., G. W. Smith, J. M. Prospero, P. Betzer, M. L. Hayes, V. Garrison, and R. T. Barber. 2000. African dust and the demise of Caribbean coral reefs. *Geophys. Res. Lett.* 27(19), 3029-3032.
- Shutz, L. 1980. Long Range Transport of Desert Dust with Special Emphasis on the Sahara. *Annals of the New York Academy of Science* 338, 512-532.
- Shutz, L., Jaemike, R.R., and Pietrek, H. 1981. Sahara Dust Transport over the North Atlantic Ocean. *Geological Society of America, Special paper* 186, 87-100.
- Stuut, J. B., Zabel, M., Ratmeyer, V., Helmke, P., Schefu, E., Lavik, G., and Schneider, R. 2005. Provenance of present-day eolian dust collected off NW Africa. *Journ. Geophys.* Res., 110, D04202, doi:10.1029/2004JD005161.
- Talbot, R.W., Harriss, R.C., Browell, E.V., Gregory, G.L., Sebacher, D.I., and Beck, S.M. 1986. Distribution and geochemistry of aerosols in the tropical North Atlantic troposphere: Relationship to Saharan dust. *Journ. Geophy. Res.* 91(D4), 5173-5182.
- Zabel, M., Bickert, T., Dittert, L., and Ha¨se, R.R. 1999. Significance of the sedimentary Al:Ti ratio as an indicator for variations in the circulation patterns of the equatorial North Atlantic. *Paleoceanography* 14(6), 789-799.