

A Geochemical Approach and Industrial Utilization of Some Marble Bodies from Ubo River Area and Environs, Southwestern Nigeria

*¹ODOKUMA-ALONGE, O; ²CHIBUZOR, NS; ¹OGBAMIKHUMI, A

*1Department of Geology, Faculty of Physical Sciences, University of Benin, Benin City, Edo State, Nigeria
²Department of Geological Sciences, Faculty of Physical Sciences, Nnamdi Azikiwe University, Awka, Anambra State, Nigeria
*1Corresponding Author Email: ovie.odokuma-alonge@uniben.edu

ABSTRACT: Marble bodies occur in Ubo River Area as lenses of rocks. Seven (07) marble samples were obtained, analyzed and subjected to X-Ray Flourescence (XRF) analysis to determine both the major and trace elemental composition of the samples. The analysis revealed high CaO values (52.23-58.10 wt. %) and moderate values for SiO₂ (7.50-10.43wt. %), fairly low values for Al₂O₃ (2.30 - 4.21 wt. %), Fe₂O₃ (2.62 - 5.15 wt. %), MgO (0.42 - 0.7 wt. %), MnO (0.01 - 0.06 wt. %), K₂O (0.32 - 1.55 wt. %) and Na₂O (0.01 - 0.03 wt. %), respectively. Variation plots involving Na₂O/Al₂O₃ vs K₂O/Al₂O₃ reveal sedimentary progenitors for the rocks. The fairly high SiO₂ and low K₂O content is an indication of the system. The relatively high CaO content, moderate SiO₂ content and fairly low Al₂O₃ and Fe₂O₃ values indicates a fair degree of purity of the parent rock, hence its suitability as a raw material in the industrial sector.

DOI: https://dx.doi.org/10.4314/jasem.v24i4.17

Copyright: Copyright © 2020 Odokuma-Alonge *et al.* This is an open access article distributed under the Creative Commons Attribution License (CCL), which permits unrestricted use, distribution, and reproduction in any medium, provided the original work is properly cited.

Dates: Received: 11 February 2020; Revised: 14 March 2020; Accepted: 22 March 2020

Keywords: Clastic, Deposition, Environment, Progenitor, Marble, Chemical

Marble is a metamorphic rock formed when limestone is subjected to changes in heat and pressure. Marble forms under such conditions because the limestone undergoes a recrystallization process in the solid state (Gillen, 1982). Marble is a rock, composed primarily of calcite (CaCO₃) and usually contains other impurities such as muscovite, biotite, pyrite, graphite and chlorite etc. The variety of colours exhibited by marble are a consequence of minor amount of the aforementioned minerals incorporated into the system during metamorphism. Marble fizzes on contact with dilute hydrochloric acid (HCl) (Robert, 1979). Marble bodies generally form at convergent plate boundaries, where large areas of the earth's crust are exposed to regional metamorphism. Some marble bodies form by contact metamorphism when a hot magma body heats adjacent limestone or dolostone (Robert, 1979). Prior to metamorphism, the calcite in the limestone is often in the form of lithified fossils with other biological debris. During metamorphism, calcite recrystallizes and the texture of the rocks becomes massive. Marble subjected to low grade regional metamorphism, possesses fine crystals, but metamorphism progresses the crystals increase in size. Clay minerals within the marble transform to micaceous and more complex silicate mineral as metamorphism progresses (Touret, 1997). The aim of this study is to determine the chemical composition of the marble bodies with a view to bring to the fore the probable origin of the non-calcareous materials.

Geological Setting: The study area lies approximately between longitude E006° 00'26.7" to E006° 26'20.8" and latitude N07°05'26.7" to 7°26'00" on a scale of 1:100,000 on Auchi Sheet 266. The study area forms part of the crystalline basement complex rocks (Figure 1). The Precambrian basement complex of Nigeria is polycyclic in nature (Ajibade and Fitches, 1988) as it has been affected by more than one orogenic event accompanied by deformation and metamorphism. The most prominent of these being the Pan African Orogeny which overprinted and obliterated to a large extent earlier structures of the basement rocks (Fitches et al., 1985). The Precambrian basement rocks include the migmatized gneissic complex of Archean to Early Proterozoic age (Dada, 1999; Dada et al., 1993; Grant et al., 1972), the N-S trending Schist belts of the Upper Proterozoic age (Rahaman, 1988) and the older granitoids of the Pan African age (Fitches et al., 1985). The polycyclic migmatized gneiss complex rocks are the most widespread and occupy about 60% of the total surface area of the basement rocks (Rahaman and Ocan, 1988). The Schist belts occur as synformal troughs infolded into the migmatite-gneiss complexes

and are largely sediment dominated. The most important lithologies are pelites, banded-iron formation, quartzites, marbles and calc-silicate rocks (Turner, 1983).

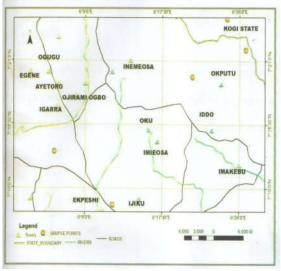


Fig 1: The location map of the study area (modified after GSN, 1974)

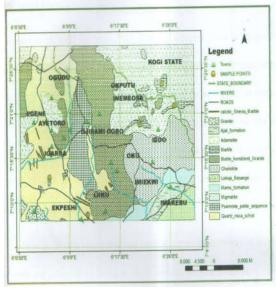


Fig 2: The geological map of the study area (modified after GSN, 1974)

The contact between the migmatite- gneiss complex rocks and the metasediments are fault bound in most cases (Odeyemi, 1988). The Older Granites represents a diverse magmatic cycle (750 ± 450 Ma) associated with the Pan African Orogeny (Woakes *et al.*, 1987). Rocks belonging to this suite vary in composition from tonalites-granodiorites-granites. Syenitic and granodiorite rocks appear to be most common (Rahaman, 1988). The marble bodies studied for this

paper are emplaced within the quartz mica schists near Ikpeshi area and the migmatites towards the north eastern axis of the area near Ubo River Area (Figure 2), respectively. A number of authors have worked on marble bodies within the basement complex such as Emofurieta and Aganbi, 2008; Obasi et al., 2015; Ogungbuyi et al., 2013; Onimisi et al., 2013; Bassey and Obasi, 2012 to mention a few.

MATERIALS AND METHODS

A number of geological tools were employed for this study and they include the Global Positioning System (GPS), compass clinometer, the sledge hammer, sampling bag, field note books, writing material and dilute hydrochloric acid (HCl). Seven (7) rock samples (fresh) were collected using the sledge hammer from different locations of the marble bodies in the study area. The GPS was used to determine the coordinates where the samples were collected. The rock samples were labeled and kept in the sampling bag. The attitudinal measurements were determined using the compass clinometer. A drop of dilute HCl was placed on the sample and effervescence was observed. The samples were sent for geochemical analysis at National Steel Raw Material Exploration Agency (NSRMEA), Kaduna.

Pulverization of the Rock Sample: The X-ray Fluorescence technique was employed. In other to determine the chemical composition of the samples, the samples were first oven-dried at a temperature of 60°C, crushed using a disc mill to about 0.5mm grain size. They were then subjected to vibrating cup miller (Herzog model) by setting the equipment at 6-8rpm. Having obtained the powdered sample of particle size 100 mesh (0.15micron), the sample is ready for the XRF machine.

Pelletization of the sample: The powdered sample is mixed with a binder, usually sodium/lithium tetraborate (Borax). The ratio of the binder to the sample to be analyzed is about 4:1 grams. This ratio of binder to sample is evenly mixed using Herzog vibrating cup miller at 8rpm. The mixture is loaded onto a cup of size 22mm by 40mm made of aluminum material. The pelletizing machine is operated and the pressing force is set at 240Newtons and the movement stroke is set at 6rp. The pellet is formed ready for the XRF analysis.

Analyzing the sample using XRF: Pressure values are set at 16Pa (Paschal), the recommended voltage level is 45V and the current level is 40A. The equipment is allowed to run for 4-5 hours to enable the standards

ODOKUMA-ALONGE, O; CHIBUZOR, NS; OGBAMIKHUMI, A

and other features responsible for analysis to stabilize (Fitton, 1997).

RESULTS AND DISCUSSION

The results from the XRF analysis is shown on Table 1. CaO ranges from 52.23 - 58.10wt%, MgO ranges from 0.42 - 0.74 wt%, but was not detected in sample G, SiO₂ ranges from 7.50 - 10.43wt%, Fe₂O₃ ranges from 2.62 - 5.15wt%, Al₂O₃ from 2.30 - 3.40wt%,

MnO, from 0.01 - 0.09wt%, K₂O from 0.32 - 1.55wt% and Na₂O from 0.01 - 0.03wt%. The low MnO values indicates warm and humid climate during deposition of the carbonate sediments (Kotoky and Kataky, 1993). Table 2 shows the Silica Ratio (SR), Alumina Ratio (AR) and Lime Saturation Factor (LSF) of the results. The importance of this table is to determine the industrial use of the rock for the production Portland cement.

Elemental	Sample	Sample	Sample	Sample	Sample		Sample	(i	ii	iii
Oxides	A	B	с	D	E	F	G				
CaO	55.27	58.10	54.77	54.33	56.08	52.23	55.10	5.87	52.46	49.80	51.55
SiO ₂	9.36	9.20	10.43	10.00	7.50	8.06	10.43	2.93	3.76	6.75	4.91
Fe ₂ O ₃	3.23	2.70	4.35	3.33	2.62	5.15	4.56	2.53	0.66	1.47	0.66
Al ₂ O ₃	3.20	2.36	3.40	2.50	2.30	4.21	2.45	1.91	1.10	0.71	1.28
MnO	0.06	ND	0.09	ND	0.01	ND	ND	0.08			
K ₂ O	0.34	0.50	1.05	0.41	0.32	1.55	0.45	1.23	0.18	Tr	Tr
Na ₂ O	0.02	0.01	0.02	0.01	0.01	0.03	0.01	0.02	0.22	Tr	Tr
MgO	0.42	0.61	0.74	0.51	0.43	0.67	ND	0.32	1.23	1.48	0.63
SO ₃	0.13	0.18	0.53	0.30	0.21	0.40	0.41	0.40			
BaO	0.08	0.14	0.23	ND	0.12	0.35	0.30	0.27			
TiO ₂	1.72	1.43	1.30	0.45	0.16	0.30	ND	1.56			
Ta ₂ O ₅	0.04	ND	0.80	0.02	ND	0.10	0.03	0.78			
Eu ₂ O ₃	ND	0.01	0.05	ND	ND	ND	ND	0.04			
V_2O_5	0.01	0.01	0.03	ND	0.03	0.02	ND	0.02			
HgO	ND	0.45	0.70	0.33	ND	0.30	ND	0.40			
CuO	ND	0.01	0.02	ND	0.04	ND	0.01	0.03			
Cr ₂ O ₃	0.02	ND	0.02	0.01	0.04	0.01	0.03	0.03			
Ag ₂ O	ND	0.04	0.02	ND	0.07	ND	0.03	0.05			
In ₂ O ₃	ND	0.01	0.02	0.01	0.04	ND	ND	0.03			
NiO	0.01	ND	0.01	ND	ND	0.01	ND	0.01			
LOI	27.20	24.20	23.13	27.80	30.01	26.78	25.93	5.81	40.38	39.65	40.76

Table 1: Chemical Composition of Major Oxides from the study area (wt. %)

 Fe_2O_3 as Total Fe; ND = not detected; Reference Limestone Samples (i) – (iii) are from Cement Technology Course Volume (JAO-Geotect, 1987)

Table 2: Comparison of the industrial utilization of samples										
Sample	Α	В	С	D	Е	F	G	i	ii	iii
SR	2.93	3.90	3.07	4.00	3.26	1.91	4.26	2.53	2.01	1.90-2.51
AR	0.99	0.87	0.78	0.75	0.88	0.82	0.54	1.94	5.56	1.50 - 2.50
LSF%	852	710	910	724	739	1106	753	320	307	242 - 417
CaO/MgO	131.59	95.25	74.01	106.53	130.42	77.96	-	81.88	171.00	

Sample $A-\overline{G} =$ Samples from study area; Reference limestone samples (i) & (ii) are from Cement Technology Course Volume (JAO-Geotect, 1987). Standard values (iii) from Cement Course Volume (JAO-Geotect, 1987)).

The SR values for the studied samples are higher than the reference samples (i) & (ii) but the AR of the studied samples are less than those of the reference samples (Table 2). The LSF values for the studied samples are higher than those of the reference samples. This is probably due to the high Al₂O₃ content of the reference samples. The very high values of LSF of the studied samples may also be due to the fair values of Fe₂O₃ and SiO₂ in the samples. The high values of Al_2O_3 , Fe_2O_3 and SiO_2 content in the study area may be connected to the associated rocks namely, migmatites, in the area. The general standard values for SR, AR and LSF are 2.51, 2.31 and 242 - 417, respectively (JAO-Geotect, 1987). In other to achieve the above values, appropriate portions of raw materials rich in shale, laterite and silica-rich materials must be

added to the mix to boost the AR and SR values in other to meet the requirement for the production of Portland cement. The high CaO/MgO ratio is an indication of the low salinity condition during the formation of carbonate rocks (Marshner, 1968) prior to metamorphism. It is also an indication of the closeness to the shoreline during the period of deposition (Bora et al., 2013). The high CaO/MgO values (74.01 - 131.59) is an indication that the marble in the study area are calcite dominated, hence the marble can be characterized as pure marble or high quality marble (Todd, 1966). The CaO/MgO values are high and comparable to those of Mfamosing limestone, Jakura and Akure marble, Southwestern Nigeria (Ekwueme, 1995; Ofulume, 1993; Emofurieta Ekuajemi, 1995). The metasedimentary and

succession of the non-carbonate sediments indicates that the sediment possess sedimentary progenitors. This is revealed by the plot of Na_2O/Al_2O_3 versus K_2O/Al_2O_3 (Figure 3) according to Garrel and Mackenzie, (1971).

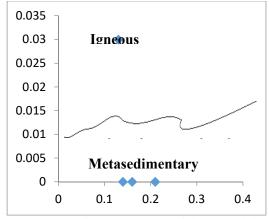
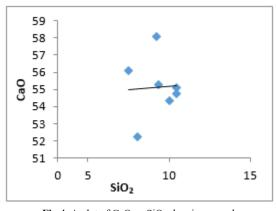
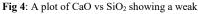


Fig 3: The metasedimentary plot of Na₂O/Al₂O₃ vs K₂O/Al₂O₃ (modified after Garrel and Mackenzie, 1971)

Figures 4 to 7 shows the relationship between CaO and SiO₂, Fe₂O₃, Al₂O₃ and MgO. In Figure 4, the plot shows a very weak positive relationship between CaO and SiO₂. This is a reflection of the presence of siliceous materials probably from the incursion of remains of lower plants and animals during deposition (Baishya and Mahanta, 1994). The relationship between CaO and Fe₂O₃, Al₂O₃ and MgO as shown in Figure 5, 6 and 7 is a strong but negative one which reveals that as CaO increases, Fe^{2+,} Al³⁺ and Mg²⁺ decreases (Bora, 2013). The bivariant plot between CaO and Fe₂O₃ indicates a slightly reducing environment (Wolf et al., 1967). It probably also depends on the availability of the materials in the basin, the chemistry of the ions and the effect of the environmental conditions that played out during deposition (Bora et al., 2013; Odokuma-Alonge and Amadin, 2018).





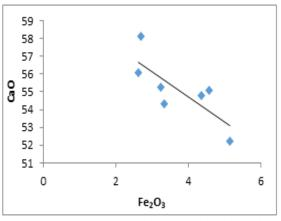


Fig 5: A plot of CaO vs Fe₂O₃ showing a positive relationship. Strong negative relationship

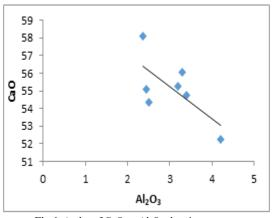


Fig 6: A plot of CaO vs Al₂O₃ showing a strong

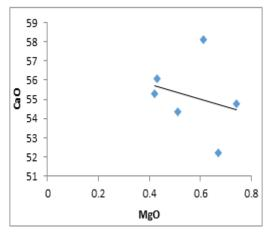


Fig 7: A plot of CaO vs MgO showing a negative relationship fairly strong negative relationship

Conclusion: The study area reveals that the marble bodies are emplaced within the schists in the western axis (Ikpeshi) and the migmatites towards the northeastern axis (Ubo River Area). Determination of the major oxides in the samples shows a high content of lime in the area. The metasedimentary succession agrees with the assertion that the non-calcareous

ODOKUMA-ALONGE, O; CHIBUZOR, NS; OGBAMIKHUMI, A

A Geochemical Approach and Industrial Utilization.....

sediments have sedimentary progenitors. The very high CaO/MgO ratios and the high content of CaO in the rocks makes these marble to be considered as very good raw materials for the industrial sector.

REFERENCES

- Ajibade, AC; Fitches, WR (1988). The Nigerian Precambrian and the Pan African Orogen. In: Precambrian Geology of Nigeria (Edited by Okezie C. N.) GSN, Kaduna pp. 45 – 53.
- Baishya, DK; Mahanta, SK (1994). A geochemical study of Sylhet Limestone around Umrangchu Area, North Cachar Hills District, Assam. Bull. Ind. Geol. Assoc. 27 (1) 63-67
- Bassey, EE (2011). Compositional appraisal and quality implications of a metacarbonate deposit occurring in parts of Southwestern Nigeria, RMZ - Mat. Geo-environ. 58(4). 405 – 420.
- Bora, M; Das KP; Bhajabarty, B; Borah, MA (2013). Geochemical study of limestones of Shella Formation occurring in and around Shella-Ishamati area, East Khasi Hill District, Meghalaya, India. *Inter. J. Appl. Nat. Sci.* 2 (5), 46-64
- Boynton, RS (1980). Chemistry & Technology of Lime and Limestone, John Wiley and Sons Limited, London.
- Dada, SS; Tubosun, IA; Lancelot, JR (1993). Late Archean U-Pb age for the reactivated basement of northeastern Nigeria. Pg. 405 – 412.
- Ekwueme, BN (1995). The Precambrian geology of Oban Massifi Southeastern Nigeria. In: Ekwueme, B. N., Nyong, E. E. and Peters, S. W. (eds), Geology Excursion guide to Oban Massifi Calabar Flank & Manfe Embayment, Southeastern Nigeria. Dec-Ford Publishers Ltd., Calabar, pp. 1 – 13.
- Emofurieta, WO; Aganbi, EG (2008). The geology mineralogy and geochemistry of the Ikpeshi and Okpella marble deposits in Etsako & Akoko-Edo districts of Edo State. *Nig. J. Appl. Sci.* 26. 165 180.
- Emofurieta, WO; Ekuajemi, VO (1995). Lime products and economic aspects of Igbet, Ososo & Jakura marble deposits in SW – Nigeria, *J. Min. Geol.* 31, (1). 79- 89.
- Fitches, WR; Ajibade, AC; Egbuniwe, IG; Holt, RW; Wright, JB (1985). Late Proterozoic Schist belts

and Plutonism in Southwestern Nigeria. Geol. Soc. Of London. Pg. 319 – 337.

- Fitton, V (1997). Practical X-ray Spectrometry. Pg. 54 67.
- Garrel RM; Mackenzie, MI (1971). Evolution of Sedimentary Rocks, W.W. Worton and Co. Inc. New York.
- GSN, (1974). Geological Survey of Nigeria, Auchi Sheet 266
- Gillen, C (1982). Metamorphic geology: An introduction to tectonic & metamorphic processes. George Allen & Unwin Publishers Ltd, London, UK Pgs. 1 and 31
- Grant, NK; Hickman, M; Burkhotder, FF; Powell, JL (1972). Kibaran Metamorphic Belt in Pan African domain of West Africa. Nature Physical Science Pg. 90 – 99.
- JAO-GEOTECT, (1987). Survey of Okpella marble deposit. Unpubl. Consultancy Report, Bendel Cement Company Limited, Bendel State, Nigeria.
- Kotoky, P; Kataky, T (1993). Geochemistry of Siju Limestone, West Garo Hills, Meghalaya, *Ind. J. Geochem.* 8 (1 and 2). 25-36
- Marshner, H (1968). Ca/Mg distribution in carbonate rocks from the Lower Keuper in NW Germany (Development in carbonate sedimentology in Central Europe), Ed. Pp. 127-135
- Obasi, RA (2012). Geochemistry and appraisal of the economic potential of calc-gneiss and marble from Igarra, Edo State, Southwest, Nigeria. ARPN J. Sci. Technol. 2(10). 1018 – 1021.
- Obasi, RA; Anike, OL; Ogunbiyi, PI (2015). Trace and rare earth elements geochemistry of marble from Ikpeshi, its provenance and paleoredox conditions. *Inter. J. Sci. Technol.* 4, (1). 14 – 25.
- Obasi, RA and Ogungbuyi, PI (2013). Petrogenetic and distribution of trace and rare earth elements in the marble from Igarra area, Southwest, Nigeria. *J. Environ. Earth Sci.* 3, 13. 66 – 76.
- Odeyemi, IB (1988). Lithostratigraphy and structural relationship of the Upper Precambrian metasediments in Igarra Area, Southwestern Nigeria. In: The Precambrian Geology of Nigeria

ODOKUMA-ALONGE, O; CHIBUZOR, NS; OGBAMIKHUMI, A

A Geochemical Approach and Industrial Utilization.....

(Geological Survey of Nigerian Publication), Esho Publisher, Kaduna, Nigeria pp. 111 – 128.

- Odokuma-Alonge, O; Amadin, J (2018). Geochemical and statistical analysis of limestone from Ewekoro and Sagamu, southwestern Nigeria. *Nig. J. Appl. Sci.* 36, 160-169
- Ofulume, AB (1993). An assessment of the suitability of the Jakura marble for use as a flux in steel making. *Nig. J. Min. Geol.* 17. 1 – 8.
- Onimisi, M; Obaje, NG; Daniel, A (2013). Geochemical and Petrogenetic characteristics of the marble deposit in Itobe Area Kogi State, Central Nigeria. Adv. Appl. Sci. Res. 4, 44 – 57.
- Rahaman, MA (1988). Recent advances in the study of the basement complex of Nigeria. In: The Precambrian Geology of Nigeria (Geological Survey of Nigeria Publication), pp. 11 – 41.
- Rahaman, MA; Ocan, O (1978). On relationship in the Precambrian migmatitic gneisses of Nigeria. J. Min. Geol. 15. 23 – 32.

- Robert, SB (1979). Chemistry and Technology of Lime and Limestone. A Wiley – Interscience Publication. 2nd Edition pg. 95 – 158.
- Todd, TW (1966). Petrographic Classification of Carbonate Rocks. J. Sedi. Petro. 36(2), 317 – 340.
- Touret, J (1997). The significance of fluid inclusions in metamorphic rocks. In: Thermodynamics in Geology (edited by Fraser, D. G.) Pg. 243 – 256.
- Turner, DC (1983). Upper Proterozoic Schist Belts in the Nigerian sector of the Pan African province of West Africa Precambrian Resources 21. 55 – 79.
- Woakes, M; Ajibade, CA; Rahaman, MA (1987). Some metallogenetic features of the Nigerian basement. Pg. 655 – 664.
- Wolf, KH; Easton, AJ; Warne, S (1967). Development in Sedimentology Techniques of Examining and Analyzing Carbonate Skeletons Minerals in Rocks, pp. 253-341.