

DIVERSITY AND DISTRIBUTION PATTERN OF FERNS AT BUKIT LARUT, TAIPING, MALAYSIA

^{1,2*}Akomolafe, G. F. ¹Rahmad, Z., ³Oloyede, F. A., and ¹Yong, W. C.

¹School of Biological Sciences, Universiti Sains Malaysia, 11800, Gelugor, Pulau Pinang, Malaysia.
 ²Department of Botany, Federal University of Lafia, PMB 146, Lafia, Nigeria
 ³Department of Botany, Obafemi Awolowo University, Ile-Ife, Nigeria
 *Correspondence Author: gbenga.akomolafe@science.fulafia.edu.ng; +234 806 899 7606

ABSTRACT

In this preliminary study, the ferns diversity and richness were assessed at Bukit Larut, Taiping, Malaysia. This was done to understand the pattern of distribution of the ferns and their conservation statuses. Plots of size 10×10 m were established at different elevations along the hill using a preferential Random Sampling method and ensuring a minimum distance of 20 m between each plot. Although there were variations in the ferns diversity and richness with regards to the different elevations studied, the base of the hill was still more diverse in ferns (Shannon index = 1.28 and Margelef index = 1.27). Fifteen ferns belonging to 10 families were identified in all the sampled plots. Dicranopteris linearis was observed to be weedy and more abundant. Terrestrial ferns were reported to be the most common and abundant in this hill forest. This is an indication of less-disturbed nature of the forest.

Keywords: Dicranopteris linearis, elevation, Peninsular Malaysia, Taiping

INTRODUCTION

Ferns are regarded as the second largest group of vascular plants having more than 11,000 species globally (PPG and Shmakov, 2016). They are important components of tropical ecosystems where they occupy more than 20 % of the entire plant cover (Linares-Palomino et al., 2008; Salazar et al., 2015). A lot of studies have reported the correlations between ferns diversity and some environmental factors such as water. light intensity. and topography in tropical forests. The results have revealed that ferns richness is higher at mid-elevations where there is usually moderate temperature and highest amount of humidity (Hemp, 2001; Kessler, 2000; Kessler et al., 2011; Krömer et al., 2013). However, the underlying mechanisms of this fern-environment relationship are still known to be complex (Kessler et al., 2014).

The differentiation in the habits of ferns (i.e. terrestrial and epiphytic) has also been regarded as very important in considering the diversity of ferns along elevation gradients in tropical forest ecosystems. Studies have shown that ferns are more diverse at mid-elevations (Kessler et al., 2011; Kluge and Kessler, 2006). Similarly, epiphytic ferns are more abundant at midelevations than at higher elevations (Kessler. 2000). This differentiation pattern is dependent on a number of factors such as the moisture availability and some features of the host plants which all constitute the niche complexity of the hosts (Krömer et al., 2007). Although there are many studies on ferns diversity, there are still lots of gaps in understanding along the ferns diversity elevation gradients in some tropical montane forests Malaysia. This study thereby in

investigates the diversity pattern of ferns at Bukit Larut, Taiping, Malaysia.

MATERIALS AND METHODS Study Area

This study was carried out at the Bukit Larut (Maxwell hill), Taiping, Malaysia (Figure 1). It is located at the northwestern part of the Peninsular Malaysia. Bukit Larut which was founded in 1870 is regarded as the first and oldest hill resort in Peninsular Malaysia. It was named after George Maxwell who was the first British resident assistant in Perak State. This hill is known to be very rich in biodiversity as it houses about 621 plants, and 319 animals. Taiping is a city that receives the highest annual rainfall of about 5800 mm in Malaysia. The daily temperature in Taiping ranges between 10 - 25 °C.

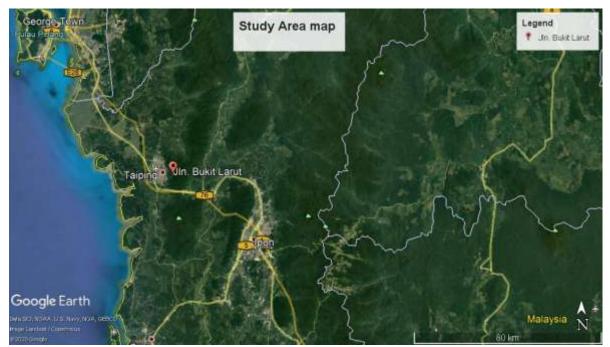


Figure 1: Google earth image showing Bukit Larut, Taiping, Malaysia

Sampling Method and Analysis

A simple preferential Random Sampling was adopted for the study. The diversity and abundance of ferns found along the elevation of the hill were accounted for by laying a 10 m x 10 m plot at any spot where ferns were found along the hill. Each plot was separated from each other by a minimum distance of 20 m. A total of 15 plots were laid along the hill. The geographical coordinates and the elevation of each plot were recorded using a Global Positioning System (GPS) device (Table 1).

The identity of each fern was confirmed using the International Plant Names Index (IPNI) and a flora (Piggott, 1988). The conservation status of each fern was also confirmed using the International Union for Conservation of Nature and Natural Resources (IUCN) redlist assessment and Malaysia biodiversity information system (MyBIS). The differences in the ferns diversity indices between the plots were estimated using pairwise permutation test with 1000 bootstrap replicates in PAST 3 software. A rarefaction analysis was done to estimate the species richness of the ferns in all the sites using a Biodiversity Pro software (McAleece et al., 1997). Also, the similarity between the study plots in terms of the ferns species was established using a single linkage Bray-Curtis cluster analysis in Biodiversity Pro software.

Table 1: Geographical coordinates and elevations of the sampling plots											
Plot Number	Latitude (N)	Longitude (E)	Elevation (m)								
1	4° 51 [′] 33 [″]	$100^{\circ} 45^{'} 28^{''}$	73								
2	4° 51 [′] 36 ^{″′}	$100^{\circ} 45^{'} 42^{''}$	79								
3	4° 51 [′] 36 [″]	$100^{\rm o} 45^{'} 43^{''}$	85								
4	4° 51 [′] 35 [″]	$100^{\rm o} \ 45^{'} \ 44^{''}$	87								
5	4° 51 [′] 34 [″]	$100^{\rm o}45^{'}47^{''}$	102								
6	4° 51 [′] 34 [″]	$100^{\circ} \ 45^{'} 51^{''}$	136								
7	4° 51 [′] 35 ^{″′}	$100^{\rm o} 45^{\rm \prime} 51^{\rm \prime\prime}$	147								
8	4° 51 [′] 34 [″]	$100^{\rm o} \ 45^{'} \ 54^{''}$	160								
9	4° 51 [′] 35 ^{″′}	$100^{\rm o} \ 45^{'} \ 54^{''}$	174								
10	4° 51 [′] 31 [″]	$100^{\rm o} \ 45^{'} \ 58^{''}$	179								
11	4° 51 [′] 34 [″]	$100^{\rm o} \ 45^{'} \ 58^{''}$	199								
12	4° 51 [′] 33 ^{″′}	$100^{\rm o} \ 45^{\rm '} \ 59^{\rm ''}$	201								
13	4° 51 [′] 37 [″]	$100^{\rm o} \ 45^{'} \ 55^{''}$	207								
14	4° 51 [′] 36 [″]	$100^{\rm o} \ 45^{'} \ 57^{''}$	212								
15	4° 51 [′] 37 [″]	$100^{\rm o} \ 45^{'} \ 56^{''}$	219								

 Table 1: Geographical coordinates and elevations of the sampling plots

RESULTS

Fifteen (15) fern species belonging to ten (10) families were identified in all the sampling plots along the elevation gradient at this Bukit Larut. Eleven of these ferns are terrestrial while there are two epiphytes and two lithophytes. The families Asplenaceae, Dryopteridaceae, Gleicheniaceae Pteridaceae. and Hymenophyllaceae are represented by two species each while the remaining families are represented by only one species each. The conservation status of the ferns in Peninsular Malaysia revealed that only Angiopteris evecta, Asplenium nidus, Asplenium scortechinii and Nephrolepis biserrata are categorized as least concern (i.e. stable), while the remaining ones have not been evaluated (NE). These four stable ferns represent only 26.67% of the total ferns observed at this hill.

Although there were variations in the number of individuals of ferns species at each plot as the elevation increased, plot 11, 12 and 15 had the highest number of individuals (i.e. 660, 892, and 1133 respectively) (Table 3). These high numbers of individual ferns at these plots were mostly dominated by the monospecific populations of *Dicranopteris linearis*. Furthermore, the most common fern species found in almost all the plots as

elevation increased include *Dicranopteris linearis*, *Angiopteris evecta*, and *Trichomanes bilabiatum*. It is also worthy to note that the lowest elevation (plot 1) at this hill had the highest Shannon index and Margalef index (Table 3).

The rarefaction analysis revealed that plots 1 and 10 have the highest species richness while plots 6, 7 and 14 have the lowest (Figure 2). The Bray-Curtis cluster analysis revealed the highest similarity (80%) between plot 15 and 12 while plot 13 has the lowest similarity (12%) with the other plots in terms of the fern species (Figure 3).

S/No	Name	Family	Habit	IUCN	Malaysia	Native or
				Status	Status	non-native
1	Angiopteris evecta (G. Forst.) Hoffm.	Marattiaceae	Terrestrial	NE	LC	Native
2	Asplenium nidus L.	Aspleniaceae	Epiphyte	NE	LC	Native
3	Asplenium scortechinii Bedd.	Aspleniaceae	Epiphyte	NE	LC	Native
4	Blechnum orientale L.	Blechnaceae	Terrestrial	NE	NE	Native
5	Cyclosorus megaphyllus (Mett.) Ching	Thelypteridaceae	Terrestrial	NE	NE	Non-native
6	Dicranopteris linearis (Burm.) Underwood	Gleicheniaceae	Terrestrial	LC	NE	Native
7	Dryopteris sparsa (Don) O. Kunze	Dryopteridaceae	Terrestrial	NE	NE	Native
8	Sticherus truncatus (Willd.) Nakai.	Gleicheniaceae	Terrestrial	NE	NE	Native
9	Lindsaea cultrata (Willd) Sw.	Dennstaedtiaceae	Terrestrial	NE	NE	Native
10	Nephrolepis biserrata (Sw.) Schott	Nephrolepidaceae	Terrestrial	NE	LC	Native
11	Polystichopsis hasseltii (Bl.) Holtt.	Dryopteridaceae	Terrestrial	NE	NE	Non-native
12	Pteris semipinnata L.	Pteridaceae	Terrestrial	NE	NE	Native
13	Pteris vittata L.	Pteridaceae	Terrestrial	LC	NE	Native
14	Trichomanes bilabiatum Nees & Bl.	Hymenophyllaceae	Lithophyte	NE	NE	Non-native
15	Trichomanes bipunctatum Poir.	Hymenophyllaceae	Lithophyte	NE	NE	Native

Table 2: Checklist of the ferns identified at the Bukit Larut, Taiping, Malaysia.

LC: Least Concern, NE: Not Evaluated

Table 3: Ferns diversity indices of the study plots

Diversity Indices	Plot														
	1	2	3	4	5	6	7	8	9	10	11	12	13	14	15
Number of species	7	3	5	4	3	2	2	5	5	7	5	3	5	2	3
Number of Individuals	112	35	71	175	25	94	187	509	85	382	660	892	84	328	1133
Simpson index	0.579	0.532	0.496	0.443	0.627	0.119	0.317	0.438	0.489	0.537	0.256	0.247	0.513	0.205	0.233
Shannon index	1.28	0.91	1.02	0.83	1.04	0.24	0.49	0.75	0.96	0.99	0.59	0.49	1.07	0.36	0.47
Species Evenness	0.514	0.826	0.556	0.575	0.942	0.634	0.822	0.425	0.52	0.387	0.361	0.545	0.582	0.716	0.535
Margalef index	1.27	0.56	0.94	0.58	0.62	0.22	0.19	0.64	0.90	1.01	0.62	0.29	0.90	0.17	0.28

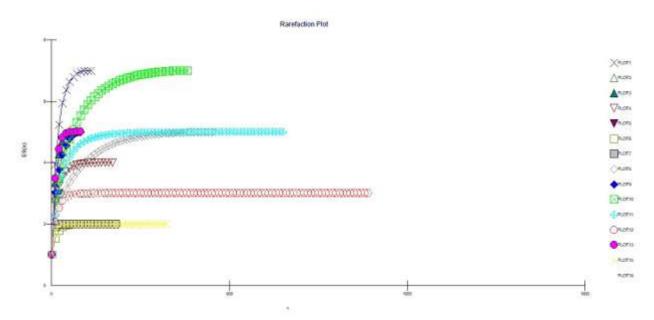
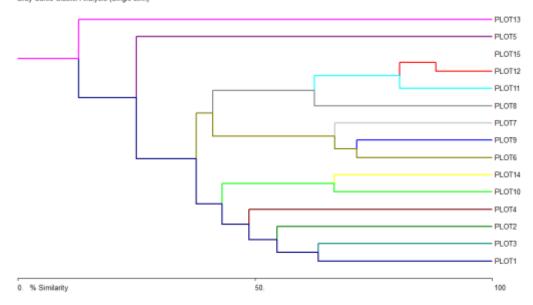
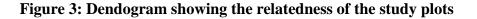


Figure 2: Rarefaction curves for the species richness of all the sample plots.



Bray-Curtis Cluster Analysis (Single Link)



DISCUSSION

The higher proportion of the terrestrial ferns in this forest could indicate that the forest is less disturbed, despite being a recreational hill forest. This is because terrestrial ferns are known to be more common in less disturbed forests (Rahmad and Akomolafe, 2018; Sathapattayanon and Boonkerd, 2006). According to the Malaysian biodiversity information system, only *Cyclosorus* megaphyllus, Polystichopsis hasseltii, and Trichomanes bilabiatum have not been naturalized to Malaysia, the others were identified as natives. The paucity of information on the conservation status of the identified ferns in this study further confirms previous researches that there are lots of gaps in the assessment of the conservation statuses of ferns in Malaysia by both IUCN and MyBIS (Akomolafe and Rahmad, 2019; Rahmad and Akomolafe, 2018).

The higher number of individuals of *Dicranopteris linearis* observed in this forest shows that the fern has the tendency to be an aggressive invasive fern in Malaysia in the future. A few studies have reported it to be a weedy native fern in forest floors and disturbed sites in Malaysia and Indonesia (Ooi, 1992; Wahyuni and Sulistijorini, 2015; Wong *et al.*, 2010). The higher diversity indices observed at the base of the hill indicated that it is more

REFERENCES

- Akomolafe, G. F., and Rahmad, Z. (2019). Taxonomic Diversity of Ferns of Two Recreational Forests in Kedah, Malaysia. *Malaysian Journal of Science*, 38(3): 1-11.
- Hemp, A. (2001). Ecology of the pteridophytes on the southern slopes of Mt. Kilimanjaro. Part II: Habitat selection. *Plant Biology*, 3(5): 493-523.
- Kessler, M. (2000). Elevational gradients in species richness and endemism of selected plant groups in the central Bolivian Andes. *Plant Ecology*, 149(2): 181-193.
- Kessler, M., Kluge, J., Hemp, A., and Ohlemüller, R. (2011). A global comparative analysis of elevational species richness patterns of ferns. *Global Ecology and Biogeography*, 20(6): 868-880.
- Kessler, M., Salazar, L., Homeier, J., and Kluge, J. (2014). Species richness– productivity relationships of tropical terrestrial ferns at regional and local scales. *Journal of Ecology*, 102(6): 1623-1633.

diverse and richer as compared with the other plots. Our preliminary survey did not reach the topmost elevation of the hill, perhaps there might be a different trend in the diversity and richness of the ferns.

CONCLUSION

This preliminary study has revealed that the ferns diversity and richness vary with respect to the different elevations. The base of the Bukit Larut hill was found to be diverse and richer in ferns species. The conservation statuses of a higher percentage of the identified ferns have not been assessed in this region and worldwide. This is a call to the conservation experts and ecologists to focus on documenting the conservation statuses of these ferns in Malaysia and the entire world. *Dicranopteris linearis* has also been observed as a potential weedy fern in this hill forest.

- Kluge, J., and Kessler, M. (2006). Fern endemism and its correlates: contribution from an elevational transect in Costa Rica. Diversity & Distribution, 12(5): 535-545.
- Krömer, T., Acebey, A., Kluge, J., and Kessler, M. (2013). Effects of altitude and climate in determining elevational plant species richness patterns: a case study from Los Tuxtlas, Mexico. Flora-Morph., Distri., Func. *Ecological Plants*, 208(3): 197-210.
- Krömer, T., Kessler, M., and Gradstein, S. R. (2007). Vertical stratification of vascular epiphytes in submontane and montane forest of the Bolivian Andes: the importance of the understory. *Plant Ecology*, 189(2): 261-278.
- Linares-Palomino, R., Cardona, V., Hennig, E.
 I., Hensen, I., Hoffmann, D., Lendzion,
 J. and Kessler, M. (2008). Non-woody
 life-form contribution to vascular plant
 species richness in a tropical American
 forest. In *Forest Ecology*, 87-99:
 Springer.
- Mcaleece, N., Gage, J. D. G., Lambshead, P. J. D., and Paterson, G. L. J. (1997).

BioDiversity Professional statistics analysis software.

- Ooi, P. A. (1992). Biological control of weeds in Malaysian plantations. Paper presented at the Proceedings of the 1st international weed control congress. Weed Science Society of Victoria, Melbourne, Australia.
- Piggott, A.G. (1988). Ferns of Malaysia in colour. Tropical Press SDN. BHD, Kuala Lumpur.
- Ppg, I., and Shmakov, A. (2016). A community-based classification for extant ferns and lycophytes. Journal of Systematics & Evolution, 54(6): 563-603.
- Rahmad, Z. B., and Akomolafe, G. F. (2018). Distribution, Diversity and Abundance of Ferns in a Tropical University Campus. Pertanika Journal of Tropical Agricultural Science, 41(4): 1875-1887.
- Salazar, L., Homeier, J., Kessler, M., Abrahamczyk, S., Lehnert, M., Krömer, T., and Kluge, J. (2015). Diversity

patterns of ferns along elevational gradients in Andean tropical forests. Plant Ecology & Diversity, 8(1): 13-24.

- Sathapattayanon, A., and Boonkerd, T. (2006). Pteridophyte diversity along a gradient of disturbance within mines in Thong Pha Phum District, Kanchanaburi province. BRT Research Reports, 2549: 1-11.
- Wahyuni, I., and Sulistijorini, S. T. (2015). Inventory of Invasive Plant Species at Bukit Duabelas National Park and the Vicinity, Jambi, Sumatra. Paper presented at the Proceedings of International Conference on Biosciences (ICoBio). Bogor Agricultural University, Bogor.
- Wong, K., Sugumaran, M., Lee, D., and Zahid, M. (2010). Ecological aspects of endemic plant populations on Klang Gates quartz ridge, a habitat island in Peninsular Malaysia. *Biodiversity and Conservation*, 19(2): 435-447.