EVIDENCE OF TERRESTRIAL ORGANIC CARBON INPUTS ON NIGER DELTA SEA SHELF.

Uzoegbu M.U.

Department of Geology, University of Port Harcourt, Port Harcourt, Nigeria. E-mail: uche.uzoegbu@uniport.edu.ng GSM: 08030715958

Received: 18-09-2020 *Accepted:* 24-09-2020

ABSTRACT

The objective of this research is to determine the actual source of organic matter in the Niger Delta Sea Shelf (NDSS). Organic carbon (OC) and n-alkanes were investigated in the suspended matter (SM) and surfcial sediments of the Niger and Imo Rivers and the opposite Niger Delta Sea Shelf. Organic nitrogen and carbon isotope (δ^{13} C) values were determined as additional parameters in the sediments. OC and n-alkane concentrations were highly variable. This variability was interpreted as the result of sources of materials from the inland basins and a complex sedimentation pattern involving the discharges of these two rivers. Using the constant ratio of high molecular weight odd n-alkanes to OC in both rivers, the estimated value of more than 70% of the OC preserved in shelf sediments were terrestrially-derived. This result was substantiated by the overall dominance of land-derived n-alkanes. A second approach using δ^{13} C values and assuming binary dilution of riverine and marine OC led to the determined source of organic matter.

Keywords: Organic carbon; δ^{13} C; n-Alkanes; Niger River; Imo River; Niger Delta Sea Shelf.

INTRODUCTION

The Niger Delta is situated in the Gulf of Guinea (Fig. 1) and formed the Niger Delta Basin as defined by Klett et al. (1997). From the Eocene to the present, the delta has prograded southwestward, forming depobelts that represent the most active portion of the delta at each stage of its development (Doust & Omatsola, 1990). These depobelts form one of the largest regressive deltas in the world with an area of some 300,000 km² (Kulke, 1995); a sediment volume of 500,000 km³ (Hospers, 1965); and a sediment thickness of over 10 km in the basin depocenter (Kaplan et al., 1994).

Rivers are the prime sources of fresh water and sediments to the ocean, representing 70% of the world's solid inputs to the realm (Milliman, marine 1991: Szczepanska et al., 2012; Kandasamy & Nath, 2016; Wu et al., 2019). However, river discharges can vary substantially with changes in climate and human land-use. In the twentieth century, the worldwide development of industrial and urban centers has motivated the construction of dams for hydroelectric plants and irrigation conduits inducing major alterations of river flow and discharge of suspended solids reaching coastal margins (e.g. River Nile).

It is estimated that 90% of riverine particulate inputs remain trapped in coastal

areas (Mantoura *et al.*, 1991). The extent to which these areas can retain or export fluvial material can affect the global carbon mass balance. The understanding of the transfer of fluvial organic carbon (OC) to the marine environment on a global scale requires an extended geochemical database. Comparing with other regions in the World such as rivers discharging into temperate North-American, European and Eurasian shelves of the Arctic Ocean, the Niger-Delta shelf are poorly documented (e.g. Dmitriev & Pivovarov, 1983; Fernandes, 1996; Yunker *et al.*, 1996; Broyelle, 1997; Fernandes & Sicre, 2000; Zaghden *et al.*, 2017).

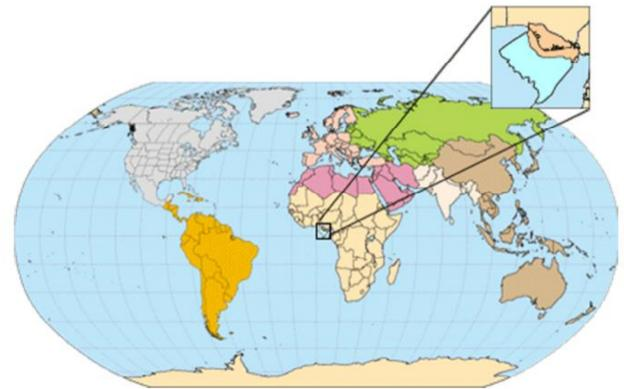


Figure 1: Niger delta in the Gulf of Guinea West Africa (modified after Michele et al., 1999).

The present study aims to partly to determine and to document the source of organic matter in the Niger Delta Sea Shelf (NDSS).

SYNOPSIS OF THE GEOLOGY

The onshore portion of the Niger Delta Basin is delineated by the geology of southern Nigeria and southwestern Cameroon (Fig. 1). The northern boundary is the Benin flank--an east-northeast trending hinge line south of the West Africa basement massif. The northeastern boundary is defined by outcrops of the Cretaceous on the Abakaliki High and further east-south-east by the Calabar flank a hinge line bordering the adjacent Precambrian Basement. The offshore boundary of the province is defined by the Cameroon volcanic line to the east, the eastern boundary of the Dahomey basin (the eastern-most West African transform-fault passive margin) to the west. The basin covers 300,000 km² and includes the stratigraphic extent of the Tertiary Niger Delta (Akata-Agbada) Petroleum System.

Several workers (Short & Stauble, 1967; Weber, 1971; Weber & Daukoru, 1975; Weber et al., 1978; Evamy et al., 1978; Doust & Omatsola, 1990) have given detailed reports on the geology of this province. The Niger delta is composed of regressive sequence of clastic sediments developed in a series of offlap cycles demonstrating a tripartite lithostratigraphic succession (Fig. 2) of a massive marine shale monotonous (Akata Formation) below a paralic sequence of alternation of sand and shale in the middle

© Faculty of Science, University of Port Harcourt, Printed in Nigeria

(Agbada Formation) and capped by thick sequence of fresh water sand (Benin formation).

The Akata Formation likely extends to the basement rock. These three sedimentary formations are typical of most deltaic environments, extend across the whole delta and ranges in age from early Tertiary to Recent.

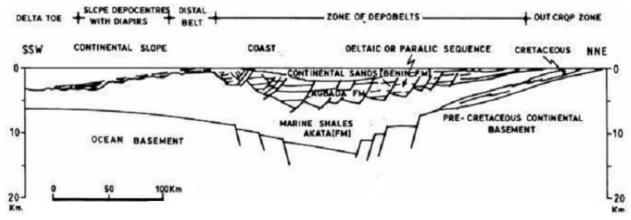


Figure 2: Schematic section through the axial portion of the Niger Delta showing the relationships of the tripartite division of the tertiary sequence to basement (Doust & Omatsola, 1990).

Petroleum in the Niger Delta is produced from sandstone and unconsolidated sands predominantly in the Agbada Formation. The most striking structural features of the Cenozoic Niger Delta complex are the synsedimentary structures which deform the delta largely beneath the Benin Formation. These structures, regarded as the product of gravity sliding during the course of deltaic sedimentation, are polygenic in origin and their complexity increases generally in down delta direction (Merki, 1972). The synsedimentary structures, called growth faults, are predominantly trending northeast to southwest and northwest to southeast (Hosper, 1971). Associated with these growth faults are

rollover anticlines, shale ridges and shale diapers which are caused by shale upheaval ridges. Mud diapers are the most common and occur on the landward side of the growth faults restricting sedimentation on the up-thrown side of the faults and enhancing sedimentation on the downthrown side. Oil and gas are predominantly trapped by roll over anticlines and fault closures. Stratigraphic traps of paleochannel fills, regional sand pinch-outs and truncations, crestal accumulations below unconformity surfaces. canyon-fill accumulations above unconformity surfaces, incised valley and low-stand fans have been recognized (Orife & Avbovbo, 1982; Kruise & Idiagbor, 1994).

MATERIALS AND METHODS

Samples were collected between February and April 2018 during the time water level has reduced. The representative samples subjected further to organic were geochemical analyses. Elemental organic carbon and nitrogen (OC and N), carbon stable isotope (δ^{13} C), and n-alkanes (ALKs) were determined in the suspended matter (SM) and surface sediments of the Niger (NGR) and Imo (IMR) estuaries and Niger Delta Sea Shelf (NDSS) to estimate the amount of terrestrially-derived OC buried in shelf sediments.

The area of investigation covers between latitude 4°20' and 5°59'N and longitude 6°42' and 7°35'E, along the Niger and Imo rivers and in the opposite NDSS. Three longitudinal sections of the estuary (riverine zone, mixing zone and marine zone) were distinguished based on the locations and salt content (Fernandes & Sicre, 1999). Salinity values ranged from 0 to 32 throughout the study area.

Surface water samples were collected above the halocline, between 2 and 7 m. 3 to 5 litres (L) of water were pumped into glass containers and then filtered on-board boat on pre-extracted Whatman GF/F glass fiber filters (147 or 290 mm diameter, 0.7μ m porosity). The fiber filters and surficial sediments (0 - 3 cm) were wrapped in aluminum foil and kept frozen at -18°C before extraction from the samples. All surfaces in contact with the samples were of Teflon or stainless steel.

Filtrates for hydrocarbon analysis were extracted three times from the fiber filters by ultrasonication in 200 mL of a mixture of $CH_3OH:CH_2Cl_2$ (1:3 v/v) for 15 min. The three extracts (600 mL) were combined in a

round bottom flask and dried with MgSO₄ overnight. The total lipid extract was filtered through glass wool, concentrated by rotary evaporation and then transferred to a 4 mL vial. Sediments were freeze-dried and homogenized. An aliquot was extracted in a reflux system with 200 mL of a mixture of CH₃OH: CH₂Cl₂ (1:3 v/v) for 2 hours followed by ultrasonication for 15 min. The total lipid extract was filtered, concentrated by rotary evaporation and dried with MgSO₄ overnight. These extracts were then treated in the same way as those of the phase. Particulate particulate and sedimentary non-aromatic hydrocarbons were isolated from the lipid mixture by elution with hexane through a pipette filled with silica gel (Fernandes et al., 1997).

Quantification of individual n-alkanes was based on comparison of peak areas with those of perdeuterated tetracosane added prior to extraction. The quantification limit for individual compounds was estimated at around 1-3 ng (signal/noise ≥ 10) and the reproducibility of the method was estimated at $\pm 10\%$. Blanks showed no detectable contamination. Hydrocarbons were analyzed using a CP-Sil-8 CB Chrompack capillary column (50 m x 0.32 mm i.d. x 0.25 µm film thickness) mounted in a Girdel 3000 gas chromatograph (GC) equipped with a glass needle injector heated at 250°C and a Flame Ionization Detector (FID). The GC oven was programmed from 80 to 300 °C at 2 C/min. Helium was used as carrier gas. Data acquisition and processing was performed on a Varian Vista CDS 402 integrator.

The identification of individual n-alkanes was performed by comparison of their retention times with those of authentic standards. Structural assignment was confirmed by gas chromatography/mass spectrometry (GC/MS) on selected samples. GC/MS analyses were carried out on a Varian 3400 GC coupled to an Ion Trap Varian Saturn mass spectrometer. Samples were injected using an on-column, Septum, Programmable Injector (SPI) on a DB5 J & W Scientific capillary column (30 m x 0.25 mm i.d. x 0.25 μ m film thickness) programmed from 80 to 300 °C at 3 °C/min. Operating conditions were: ion source temperature 140 °C, electron energy 70 eV, scanning from 40 to 600 amu, 0.6 scan/s.

Particulate organic carbon (POC) and SM data were obtained by Dai (1995) during the same cruise. The analytical reproducibility of POC measurements was estimated at \pm 2%. Sedimentary organic carbon (OC), organic nitrogen (N) and δ^{13} C were analyzed following the experimental procedure by Girardin and Mariotti (1991). Briefly, samples were decarbonated in 25

mL of HCl (0.001 M), followed by the addition of HCl (0.5 M) till a constant pH of 3 was reached. They were centrifuged, washed with deionized water and dried for 12 hours at 50 °C. After being homogenized and weighed, aliquots were combusted in an elemental analyzer (Carlo Erba, NA 1500 NC, Fisons). The CO₂ and N₂ produced were chromatographically separated. OC and N were then measured by thermal conductivity. The analytical reproducibility of these measurements was estimated at ±3%. Combustion gases were then cryogenically purified through several temperature traps and introduced into the isotopic ratio mass spectrometer fitted for rapid switching (VG Sira 10 Spectrometer). Samples were compared to Pee Dee Belemnite (PDB) as reference to determine their δ^{13} C values. The experimental error was estimated to be better than $\pm 0.1\%$ o based on successive injections of the tyrosine standard.

Two different methods were employed (Prahl *et al.*, 1994; Mayer *et al.*, 2007; Zaghden *et al.*, 2017; Wu *et al.*, 2019). The first method is based on the correlation earlier evidenced between sedimentary n-alkanes and OC. Accordingly, the %TERR coastal sediment of the NDSS can be estimated by the following proportion:

$$\% \text{TERR} = \frac{(\Sigma \text{ALK}_{25-31}/\text{OC})_{\text{sample}}}{\text{Slope}} \times 100$$

The second approach uses δ^{13} C values and assumes that OM in coastal sediments derives from the binary mixing of riverine and marine OC. The %TERR in this case is calculated by the following equation:

%TERR =
$$\frac{(\delta^{13}C)_{\text{sample}} - (\delta^{13}C)_{\text{marine}}}{(\delta^{13}C)_{\text{riverine}} - (\delta^{13}C)_{\text{marine}}} \times 100$$

RESULTS

Suspended matter (SM) concentrations range from 4 to 143 mg/L (average of 30 mg/L, n=7) in the Niger River, and from 1 to 23 mg/L (average of 5 mg/L, n=11) in the Imo River, while < 1

mg/L in the NDSS. OC percentages vary from 4 to 11% in the Niger River (average of 4%, n=7), and from 3 to 5% in the Imo (average of 7%, n=11). They are higher in the NDSS, ranging from 3 to 19% (average of 12%, n=5) as shown in Table 1.

Total n-alkane concentrations are on the average ~11 μ g/g in both Niger and Imo sediments. The value in the NDSS is 4 μ g/g (Table 2). The ratios of δ^{13} C (from - 29.0 to - 24.4) and C/N (from 7 to 13) cover the same ranges as those found for sediments in the same area (δ^{13} C from - 28.5 to - 24.4, C/N from 5 to 14), Table 3.

DISCUSSION

Suspended matter

Suspended matter (SM) concentrations (Dai, 1995) are in the lower range as reported for World Rivers (Meybeck, 1982; Ittekkott, 1988). Total particulate odd carbon number n-alkanes from C_{25} to C_{31} (Σ ALK₂₅₋₃₁) and OC concentrations (in ng/L and mg/L, respectively) are higher in the

Table 1: C₂₅, C₂₇, C₂₉ and C₃₁ individual and total n-alkane concentrations (in μ g/g and ng/L) in the suspended matter along the Niger and Imo estuaries and Niger Delta Sea shelf; CPI₂₄₋₃₂ values inclusive.

Sample	c C ₂₅	C ₂₇	C29	C ₃₁	Total	Total	CPI24-32	Sample	C ₂₅	C ₂₇	C29	C ₃₁	Total	Total	PI24-32
N0.	(µg/g)	(µg/g)	(µg/g)	μg/g	(µg/g)	(ng/L)		N0.	(µg/g)	(µg/g)	(µg/g)	µg/g	(µg/g)	(ng/L)	
							Marine Zone	(Niger Delta	Sea Shelf)						
NDSS 1	2.10	3.60	2.40	2.30	10.40	9.40	3.00	NDSS 4	6.00	11.60	7.00	6.00	30.50	13.70	3.30
NDSS 2	5.90	12.00	7.20	7.40	32.50	18.20	4.20	NDSS 5	4.20	8.30	4.80	4.30	21.60	12.50	3.90
NDSS 3	3 2.40	4.70	3.40	3.10	13.60	7.40	2.50	NDSS 6	nd	nd	nd	nd	nd	nd	nd
Niger	mixing zone							Imo	mixing zone						
NGR 1	1.10	1.70	1.20	1.10	5.20	20.70	3.70	IMR 1	2.70	4.60	3.10	2.80	13.30	14.10	3.70
NGR 2	1.30	1.60	1.30	1.10	5.30	31.10	3.20	IMR 2	2.30	4.00	2.80	2.60	11.60	11.90	3.60
NGR 3	3.60	4.60	3.40	2.90	14.40	128.50	4.00	IMR 3	3.30	6.20	4.90	4.60	18.80	23.20	4.00
NGR 4	2.40	3.40	2.20	1.90	9.80	92.40	4.20	IMR 4	7.80	13.70	9.70	9.30	40.50	86.70	5.40
NGR 5	3.00	4.10	2.60	2.30	12.00	191.70	4.30								
Niger	riverine zone							Imo	riverine zone						
NGR 6	3.10	4.40	2.90	2.50	12.90	259.10	4.40	IMR 5	2.10	3.20	2.70	2.30	10.30	51.30	3.80
NGR 7	2.00	2.90	2.00	1.70	8.50	1220.40	4.50	IMR 6	nd	nd	nd	nd	nd	37.30	3.20
								IMR 7	3.20	4.90	3.80	3.10	15.00	49.50	3.70
								IMR 8	2.10	3.60	2.70	2.60	11.00	76.80	5.60
								IMR 9	2.60	4.20	3.50	2.80	13.00	59.20	4.40
								IMR 10	2.50	4.10	3.00	2.80	12.30	278.30	5.50
								IMR 11	nd	nd	nd	nd	nd	nd	nd
								IMR 12	1.90	3.30	2.90	2.40	10.50	56.40	4.80
								IMR 13	2.00	3.40	2.80	2.50	10.70	61.60	5.10
nd =	Not determin	ed													

Table 2: C₂₅, C₂₇, C₂₉ and C₃₁ individual and total n-alkane concentrations (in $\mu g/g$ dry weight and $\mu g/g$ OC), CPI₂₄₋₃₂ values, OC concentrations (in mg/g) and δ^{13} C values (in ‰ PDB) in sediments along the Niger and Imo estuaries and Niger Delta Sea shelf.

Scientia Africana, Vol. 19 (No. 3), December, 2020. Pp 83-100 © Faculty of Science, University of Port Harcourt, Printed in Nigeria

Sample	C25	C27	C29	C ₃₁	Total	Total	CPI24-32	OC	δ13c	Sample	C25	C27	C29	C ₃₁	Total	Total	CPI24-32	OC	δ13c
N0.	(μg/g)) (ng/L)		(mg/g)	(‰)	N0.		(µg/g)	(µg/g)		(µg/g)	(ng/L)	1.01	(mg/g)	(‰)
								Marine Z	one (Nig	ger Delta Se	a Shelf)								
NDSS 1	0.80	1.20	1.20	1.20	4.50	375.00	4.90	11.90	-24.40	NDSS 4	0.30	0.50	0.50	0.50	1.90	305.00	5.00	6.10	-24.40
NDSS 2	0.30	0.50	0.40	0.40	1.70	385.00	4.80	4.30	-25.20	NDSS 5	0.70	1.00	0.90	0.90	3.50	296.00	5.30	11.90	-24.60
NDSS 3	0.20	0.40	0.30	0.30	1.20	400.00	4.90	3.10	-25.40	NDSS 6	0.3	0.50	0.40	0.40	1.80	367.00	5.00	4.80	-25.40
Niger	mixing zone									Imo	mixing zone								
NGR 1	2.00	2.80	2.20	2.20	9.30	490.00	5.10	19.00	-26.80	IMR 1	1.40	23.00	20.00	2.00	7.70	473.00	5.40	16.20	-25.90
NGR 2	1.40	2.00	1.50	1.40	6.20	509.00	4.90	12.20	-27.50	IMR 2	1.40	25.00	21.00	23.00	8.40	545.00	5.90	15.40	-26.50
NGR 3	nd	nd	nd	nd	nd	nd	nd	nd	nd	IMR 3	1.50	2.70	23.00	23.00	8.70	431.00	6.30	20.30	-26.70
NGR 4	2.20	3.10	2.20	1.90	9.40	478.00	4.80	19.60	-29.00	IMR 4	1.90	3.50	27.00	2.60	10.70	456.00	6.10	23.40	-27.00
NGR 5	nd	nd	nđ	nd	nd	nd	nd	nd	nd										
Niger	riverine zone									Imo	riverine zone								
NGR 6	0.50	0.70	0.50	0.50	2.30	357.00	4.60	6.40	-28.40	IMR 5	1.10	25.00	20.00	2.00	7.60	486.00	8.00	15.60	-26.80
NGR 7	1.60	2.40	1.70	1.40	7.10	470.00	5.20	15.20	-28.70	IMR 6	1.10	24.00	1.70	1.60	6.80	403.00	7.60	16.90	-27.00
										IMR 7	0.00	0.50	0.40	0.40	1.60	399.00	6.50	4.00	-26.50
										IMR 8	1.40	3.00	22.00	2.10	8.70	504.00	7.20	17.20	-27.20
										IMR 9	0.90	22.00	1.60	1.50	6.30	340.00	8.10	18.40	-26.80
										IMR 10	0.70	1.40	1.00	0.90	4.00	510.00	7.40	7.80	-27.20
										IMR 11	1.20	28.00	20.00	2.00	8.00	440.00	8.20	18.10	-27.40
										IMR 12	nd	nd	nd	nd	nd	nd	nd	nd	nd
										IMR 13	0.70	1.70	1.30	1.30	5.00	465.00	7.70	10.70	-26.50
																		_	
nd =	Not determ	ined																	

Table 3: The terrestrial contribution to organic carbon (%TERR) in sediments of the Atlantic Sea using two different approaches: n-alkanes x OC, and n-alkanes/OC x δ^{13} C (with two different marine END-MEMBERS).

Niger Delta	%TERR					
Sea Shelf	n-alkanes x OC	n-alkanes/OC x δ ¹³ C	n-alkanes/OC x δ ¹³ C			
Samples		$\delta^{13}C_{\text{marine}} = -19.1\%)$	$\delta^{13}C_{marine} = -26.0\%$)			
NDSS 1	83.00	61.00	71.00			
NDSS 2	68.00	61.00	71.00			
NDSS 3	85.00	70.00	78.00			
NDSS 4	66.00	63.00	73.00			
NDSS 5	89.00	73.00	80.00			
NDSS 6	81.00	72.00	79.00			

Niger River than in the Imo River. Total nalkanes (in mg/L) decrease seawards in both estuaries (Fig. 3). Except for some stations of the eastern NDSS toward the Imo River, n-alkane particle loads (in mg/g) are relatively constant, generally around 10 mg/g (Fig. 3), indicating the rather homogeneous composition of riverine SM. This translates into a high correlation between n-alkane concentrations and OC or SM values (r>0.95, P<0.001, for both transects) and suggests that soil erosion and riverine hydrodynamics are the major factors controlling the aquatic distribution of n-alkanes. Enhanced concentrations (in mg/g) are found in the eastern NDSS toward the Imo River, mainly at stations NDSS 2, NDSS 4 and NDSS 5 (> 20mg/g). Prevailing odd and high molecular weight $(\geq C_{25})$ n-alkanes indicate major vascular plant wax inputs. n-C₂₇ is dominant and carbon preference index values (CPI₂₄₋₃₂) are generally > 3 (Table 1). The occurrence alkylated of polycyclic aromatic hydrocarbons, such as octahydrochrysenes and tetrahydropicenes, generated from the aromatization of 3-hydroxy triterpenoids and other constituents of higher plants, further supports the hypothesis of a dominant terrestrial origin (Fernandes, 1996; Chairi, 2018). Ekweozor & Telnés (1990) also reported presence of oleananes on sediments from Niger delta indicating that OM is terrestrially derived. Omontese et al. (2019) used Odd- Over- Even preference (0.23 -2.10), CPI values (1.09 -1.61) Oxygen and index (53.33mgHC/gTOC) to designate the contribution of organic matter is terrestrially derived. The identification polyaromatic hydrocarbon on terrestrial organic matter and its absence in marine is an indication that most of the organic matters on the shelf are controlled by land derived source (Uzoegbu et al., 2018).

Sediments

Only a small portion of the OC transported by the Niger and Imo rivers SM were preserved in the sediments. OC percentages

in both rivers are relatively constant at around 1.5% (n=17) (Fig. 4). OC percentages in sediments of the NDSS are significantly lower (average of 0.7%, n=6), but close to the average OC concentrations of fine-grained shelf and delta sediments (0.75%) calculated for world rivers by Berner (1982). Besides direct inputs from soil erosion, the OC content of shelf may also reflect sediments better preservation of OM in fine fluvial particles which bear the highest mineral surface areas (Prahl & Carpenter, 1983; Prahl, 1985; Mayer, 1994a, 1994b; Keil et al., 1998; Kandasamy & Nath, 2016).

 δ^{13} C values determined from sediments of both rivers (Table 3) are close to the isotopic signature of continental C₃ vegetation (e.g. GonÄ i et al., 1997, 1998; Ruttenberg and GonÄ i, 1997). High C/N ratios suggest that the contribution of plankton (C/N<6; McConnaughey & McRoy, 1979a: Meybeck, 1982; Wu et al., 2019) is minor (Fig. 4). The results of these ratios δ^{13} C (from - 29.0 to - 24.4) and C/N (from 7 to 13) values for sediments in the same area $(\delta^{13}C \text{ from - } 28.5 \text{ to - } 24.4, C/N \text{ from 5 to})$ 14) suggest that a major portion of the OC preserved in the sediments is of terrestrial origin.

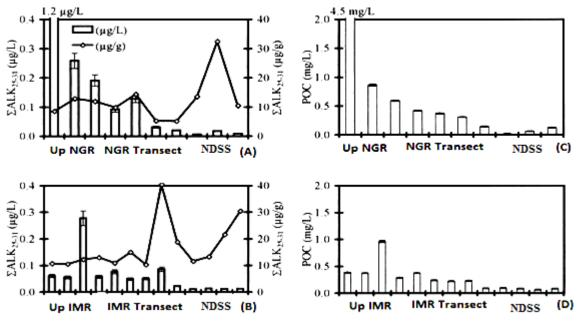


Figure 3: Total particulate concentrations of odd n-alkanes from C_{25} to C_{31} (Σ ALK₂₅₋₃₁ in mg/L and mg/g) along the Niger (a) and Imo (b) transects. POC data (in mg/L) also showed from upriver the Niger (c) and Imo (d) rivers to the Niger Delta Sea Shelf.

Values in the NDSS is around 4 μ g/g, i.e. lower than those recorded in the Canadian Mackenzie Shelf and in the Eurasian Lena Delta, but higher than in Alaskan Arctic shelves where river inputs are smaller (Fernandes and Sicre, 2000). As for SM, the ratio of odd n-alkanes from C₂₅ to C₃₁ to OC is relatively constant in the estuary.

However, concentrations are quite variable in space (Fig. 4). High values, mainly in the mixing zone, indicate an area of preferential deposition (Fig. 4). River runoff and estuarine mixing are, in general, the dominant factors controlling particle deposition/resuspension episodes (Fernandes & Sicre, 2000; Szczepanska *et al.*, 2012).

n- C_{27} is the dominant sedimentary n-alkane, as also observed in other Eurasian shelves such as the Barents Sea (Yunker *et al.*, 1996) and the Laptev Sea (Broyelle, 1997). At the easternmost marine stations (NDSS 1 and NDSS 4), n- C_{31} prevails. Yunker *et al.* (1991, 1993) reported the dominance of n- C_{31} in peat samples of the Mackenzie Basin and explained the shift from n- C_{27} to n- C_{29}/n - C_{31} in the outer estuarine sediments of the Mackenzie River by selective deposition of peat particles towards the outer shelf. Transport by nepheloid brines (Pfirman *et al.*, 1995; Bao et al., 2018) could also account for the presence of fine low density peat inputs offshore.

Total n-alkane particle content in the eastern Eurasian Lena Delta and Laptev Sea are substantially higher than values found in this work (Table 2).

Compositional features indicate significant planktonic inputs (Broyelle, 1997) that are not observed in the NDSS, at least not during this cruise. Such inputs may account partially for the observed differences in concentrations with respect to our data. At the freshet of the Mackenzie River, with a similar basin cover (vegetation and soil), values are lower than ours (Table 2), but n-

91

alkane and SM levels are also significantly correlated (Yunker *et al.*, 1991; Mayer *et al.*, 2007; Chairi, 2018).

The dominance of $n-C_{31}$ in sediments of the Arctic Ocean has been attributed to similar mechanisms by Schubert & Stein (1996). According to Yunker *et al.* (1991, 1993) peat inputs would be a seasonal phenomena thus, more easily observed in the sediments than in the SM.

Sedimentary CPI₂₄₋₃₂ and δ^{13} C values (Fig. 5) clearly discriminate the OM in both rivers. Sediments from the mixing zone have CPI₂₄₋₃₂ values intermediate between those of the Niger and Imo while the δ^{13} C

values tend to be heavier than they should be by mixing only. Further offshore, OC is even more enriched in ¹³C (Table 2). Admixtures of marine constituents likely account for the carbon isotope composition changes, as also indicated by decreasing C/N ratios seawards (Fig. 4).

These features suggest the production and settling of OM enriched with N-containing compounds and in ¹³C, most probably autochthonous. However, the CPI₂₄₋₃₂ and δ^{13} C values indicate that the OM deposited in shelf sediments mainly originates from land erosion (Chairi, 2018).

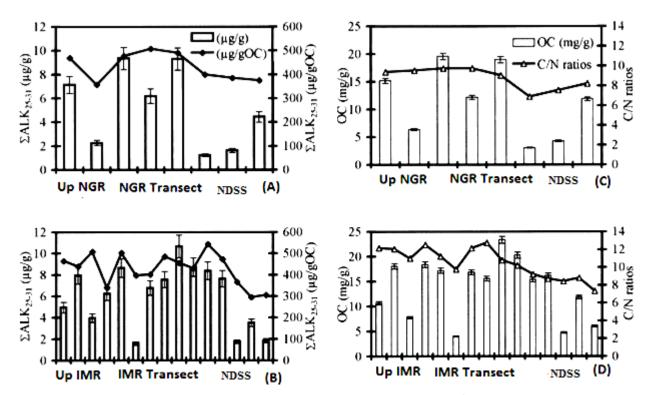
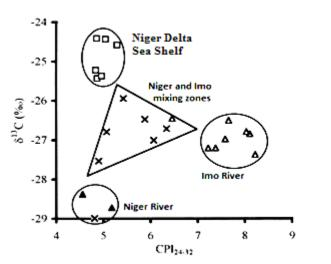


Figure 4: Total sedimentary levels of odd n-alkanes from C_{25} to C_{31} (Σ ALK₂₅₋₃₁ in mg/g and mg/gOC) along the Niger (a) and Imo (b) transects. OC levels (in mg/g) and C/N ratios in sediments collected along the estuaries of the Niger (c) and Imo (d) rivers are also plotted from upriver to the Niger Delta Sea Shelf.





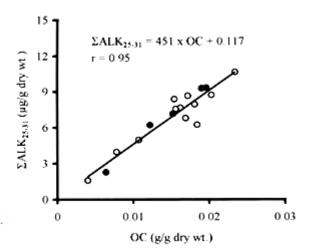


Figure 5: δ^{13} C vs. CPI₂₄₋₃₂ values in sediments along the Niger and Imo transects into the Niger Delta Sea Shelf.

Figure 6: Terrigenous odd n-alkanes from C_{25} to C_{31} (ΣALK_{25-31}) vs. OC in Niger (black circles) and Imo (white circles) river sediments.

Terrestrial deposition

All the parameters used for this study emphasize the accumulation of continentally-derived material over the NDSS. In order to quantify the percentage of terrestrial OC sequestered in the sediments of the Atlantic Sea (%TERR). The equations of the linear fit between OC (in g/g dry wt) and terrigenous odd n-alkanes from C₂₅ to C₃₁ (Σ ALK₂₅₋₃₁ in mg/g dry wt) for both rivers is given below and shown in Fig. 6:

$$\Sigma ALK_{25-31} = 451 \text{ x OC} + 0.117 (r = 0.95, P < 0.001)$$

This equation indicates that in the absence of terrigenous n-alkanes, OC concentrations tend to zero in the river, which implies that sedimentary fluvial OC is almost entirely terrigenous (Fig. 6). It also suggests that plant wax n-alkanes and terrestrial OC are exported from the mouth of both rivers in a fixed ratio, which equals the slope of this linear regression. The change of this ratio in shelf sediments would then reflect the dilution with marine OC that does not contain plant wax n-alkanes.

The slope defined by the Niger and Imo dataset (~450) is steeper than for the temperate Columbia River discharging along the Washington coast, around 280 (Prahl *et al.*, 1994; Mayer et al., 2017). %TERR in the NDSS calculated from this method are comprised in the range 65-90% (Table 3).

The δ^{13} C riverine END-MEMBER is estimated taking into consideration the solid discharges of each river, 130 kg/s for the Imo and 504 kg/s for the Niger (Dai, 1995; Chairi, 2018):

$$\delta^{13}C_{\text{riverine}} = \frac{130}{(130 + 504)} \times \delta^{13}C_{\text{Imo}} + \frac{504}{(130 + 504)} \times \delta^{13}C_{\text{Niger}}$$

where $\delta^{13}C_{Imo}$ is the mean value for Imo sediments from stations IMR 13 to IMR 1 (-26.8‰) and $\delta^{13}C_{Niger}$ is the mean value for Niger sediments from stations NGR 7 to NGR 1 (-28.1‰). The riverine end-member calculated from this equation is -27.8‰. The drawback of this

estimation is the lack of knowledge on the isotopic composition of the river-borne suspended particles that are actually being deposited on the shelf on a year-round basis. The absence of odd high molecular weight n-alkanes from C₂₅ to C₃₁ in the marine OM is a crucial assumption in the estimation of δ^{13} C_{marine}. The absence of OC terrestrial origin for these compounds in the NDSS is supported by sedimentary alkane, alkanol and fatty acid fingerprints reported by Belyaeva *et al.* (1995) & Uzoegbu et al. (2019). The marine δ^{13} C END-MEMBER can be tentatively predicted from the x-intercept (for y = 0) of the linear regression of Σ ALK₂₅₋₃₁/OC vs. δ^{13} C values in the marine sediments (Fig. 6). The equation obtained from the linear fit of the six Atlantic Sea sediments is:

 $\Sigma ALK_{25-31}/OC = -61:4 \times \delta^{13}C - 1175 (r = -0.68, P < 0.5)$

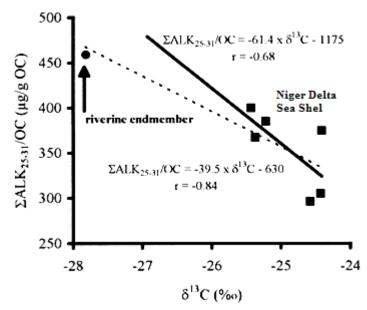


Figure 6: Terrigenous odd n-alkanes from C_{25} to C_{31} (_ALK₂₅₋₃₁/ OC) vs. δ^{13} C values in Niger Delta Sea sediments. The bold line indicates the linear regression obtained from the six Niger Delta Sea Shelf sediments. The dashed line indicates the linear regression obtained from the six Niger Delta Sea Shelf sediments and the mean riverine END-MEMBER (after Fernandes and Sicre, 2000).

The marine δ^{13} C END-MEMBER derived from this equation is -19.1% o. However, this regression line passes well over the riverine END-MEMBER (Fig. 7) and the correlation is poor. If we include the mean riverine END-MEMBER in the data set (δ^{13} C = -27.8‰), the correlation coefficient rises to -0.84 (*P*<0.05), but the regression line (SALK₂₅₋₃₁/OC= -39.5 x δ^{13} C - 630) leads to a heavier marine END-MEMBER (-16.0‰).

For comparison, average values previously reported for Bering Sea are -24.4%o for phytoplankton, -22.1‰ for zooplankton and ~-22‰ in sediments (McConnaughey & McRoy, 1979a, 1979b). However, planktonic δ^{13} C values are known to span a wide range (-10 to -31‰) depending on species and environmental conditions (Wong & Sackett, 1978; Showers & Angle, 1986; Zhange *et al.*, 2017). At high latitudes the δ^{13} C of phytoplankton is expected to be more depleted in ¹³C than found from our calculations due to a higher solubility of dissolved CO₂ in cold waters and thus enhanced isotopic fractionation (Sackett *et al.*, 1965; Fontugne & Duplessy, 1981; Bao *et al.*, 2018; Wu *et al.*, 2019). However, in coastal environments temperature may not be the only or dominant factor affecting the carbon isotopic ratio of autochthonous matter.

The isotopic composition of dissolved inorganic carbon (DIC) may also play a part. Cifuentes *et al.* (1988) reported values as high as -16.6‰ in the SM of the lower Delaware estuary in spring, where biomass and primary production rates were high. This result was attributed in part to the δ^{13} C value of the DIC, but mostly to decreasing isotopic fractionation as diffusion of CO₂ across the cell becomes the rate-limiting step of photosynthesis. These factors possibly explain the heavy δ^{13} C values of the marine END-MEMBER calculated here.

However, inventories of δ^{13} C signatures of autochthonous organisms growing in coastal environments would be necessary to better constrain binary dilution models.

Being aware of the difficulties associated with accurate definition of END-MEMBERS, we calculated the %TERR in coastal sediments using the estimated riverine END-MEMBER (-27.8‰) and the two marine end-members (-19.1 and -16.0%o) derived from our calculations (Table 3). Estimates of the %TERR are only about 10% different depending on the marine END-MEMBER used. Those derived from $\delta^{13}C_{\text{marine}} = -16.0\%$ fall in the same range as the values calculated by the first method. They indicate that

approximately 70-80% of the OC present in NDSS sediments is of terrestrial origin. Fernandes and Sicre (2000) calculated %TERR >50 for the Kara Sea based on sedimentary isotopic signatures. Recent work has also shown that OM accumulating in other Eurasian shelves (e.g. Kuptsov and Lisitsin, 1996; Yunker et al., 1996; Broyelle, 1997; Fahl and Stein, 1997; Zhange et al., 2017) and on the west Beaufort Sea (Shaw et al., 1979; Steinhauer and Boehm, 1992) is mainly terrigenous although this has not been quantified. The %TERR values calculated for the Columbia shelf using terrigenous n-alkane and OC data average 59%, while those calculated from δ^{13} C values average 67% (Prahl *et al.*, 1994). On the tropical Amazon shelf, %TERR estimates based on sediment accumulation rates, OC and δ^{13} C values are around 70 % (Showers and Angle, 1986; Mayer et al., 2017).

CONCLUSIONS

Geochemical data provided evidence of the strong influence of the Niger and Imo rivers discharges more than 50km offshore. These rivers supply terrigenous n-alkanes to the NDSS in a relatively constant ratio to OC. n-Alkane/OC values are not statistically different for the Niger and Imo, but values previously reported for the temperate Columbia River are notably lower. These results indicated the geographical specificity of this ratio, which need to be empirically evaluated for each coastal system.

Based on n-alkane, OC and δ^{13} C values, the contribution of terrestrial OC in shelf sediments was estimated to be around 70% or more of the total sedimentary OC. The values from this research fall within the range calculated for other tropical or

temperate continental margins such as River Nile and Bering Sea under the influence of large rivers, despite differences in the composition of river-borne OM (e.g. different n-alkane/OC ratios).

REFERENCES

- Bao, R, van der Voort, TS, Zhao, M, Guo, X, Montluçon, DB, McIntyre, C, and Eglinton, TI (2018). Influence of Hydrodynamic Processes on the Fate of Sedimentary Organic Matter on Continental Margins. Global Biogeochemical Cycles. doi:10.1029/2018GB005921
- Belyaeva, AN, Madureira, LAS, and Eglinton, G, (1995). Assessment of various source lipids in the Kara Sea sediments. In: Grimalt, J.O., Dorronsoro. C. (Eds.), Organic Geochemistry: Developments and Applications to Energy, Climate, Environment and Human History. AIGOA, San Sebastia n, Spain, pp. 670-672.
- Berner, RA (1982). Burial of organic carbon and pyrite sulfur in the modern ocean: its geochemical and environmental significance. American Journal of Science, 282, 451-473.
- Broyelle, I (1997). Contribution aÁ l'eÂtude de la biogeÂochimie de la matieÁre organique en milieu estuarien: cas des deltas du RhoÃne et de la LeÂna. Ph.D. thesis, UniversiteÂ Pierre et Marie Curie (Paris 6), Paris, France.
- Chairi, R (2018). Biomarkers on Sediments in a Highly Saline Aquatic Ecosystem: Case of the Moknine Continental Sebkha (Eastern Tunisia). Journal of Coastal Zone Management. doi: 10.4172/2473-3350.1000463, 21:2

- Cifuentes, LA, Sharp, JH, and Fogel, ML (1988). Stable carbon and nitrogen isotope biogeochemistry in the Delaware estuary. Limnology and Oceanography 33, 1102-1115.
- Dai, M-H, and Martin, J-M (1995). First data on the trace metal level and behaviour in two major Arctic river/estuarine systems (Ob & Yenisey) and in the adjacent Kara Sea. Earth and Planetary Science Letters 131, 127-141.
- Dmitriev, FA, and Pivovarov, SV (1983). Hydrocarbons in snow, ice, and water in the northern part of the Kara Sea. Soviet Meteorology and Hydrology 5, 67-71.
- Doust, H, and Omatsola, E (1990). Niger Delta, in, Edwards, J. D., and Santogrossi, P.A., eds., Divergent/passive Margin Basins, AAPG Memoir 48: Tulsa, American Association of Petroleum Geologists, p. 239-248.
- Ekweozor, CM, and Telnáes, N (1990). Oleanane parameters: verification by quantitative study of the biomarker occurrence in sediments of the Niger Delta.*Organic Geochemistry* 16:401-413.
- Evamy, BD, Haremboure, J, Kamerling, P, Knaap, WA, Molloy, FA, and Rowlands, PH (1978). Hydrocarbon habitat of Tertiary Niger Delta: American Association of Petroleum Geologists Bulletin, 62, 277- 298.
- Fahl, K, and Stein, R (1997). Modern organic carbon deposition in the Laptev Sea and the adjacent continental slope: surface water productivity vs. terrigenous input. Organic Geochemistry 26, 379-390.
- Fernandes, MB (1996). Contribution aÁ l'eÂtude du comportement des hydrocarbures non aromatiques et

https://dx.doi.org/10.4314/sa.v19i3.7 ISSN 1118 - 1931

aromatiques en milieu estuarien. Ph.D. thesis, Universite Pierre et Marie Curie (Paris 6), Paris, France.

- Fernandes, MB, and Sicre, M-A (1999). Polycyclic aromatic hydrocarbons in the Arctic: Ob and Yenisei Estuaries and Kara Sea Shelf. Estuarine, Coastal and Shelf Science 48, 725-737.
- Fernandes, MB, and Sicre, M-A (2000). The importance of terrestrial organic carbon inputs on Kara Sea shelves as revealed by n-alkanes, OC and δ^{13} C values. Organic Geochemistry 31, 363-374.
- Fernandes, MB, Sicre, M-A, Boireau, A, and Tronczynski, J (1997). Polyaromatic hydrocarbon (PAH) distributions in the Seine River and its estuary. Marine Pollution Bulletin 34, 857-867.
- Fontugne, MR, and Duplessy, J-C (1981). Organic carbon isotopic fractionation by marine plankton in the temperature range ÿ1 to 31_C. Oceanologica Acta 4, 85-90.
- Girardin, C, and Mariotti, A (1991). Analyse isotopique du ¹³C en abondance naturelle dans le carbone organique: un systeÁme automatique avec robot preÂparateur. Cahiers Orstom Se rie PeÂdologie 26, 371-380.
- GonÄ i, MA, Ruttenberg, KC, and Eglinton, TI (1997). Sources and contribution of terrigenous organic carbon to surface sediments in the Gulf of Mexico. Nature, 389, 275-278.
- GonÄ i, MA, Ruttenberg, KC, and Eglinton, TI (1998). A reassessment of the sources and importance of landderived organic matter in surface sediments from the Gulf of Mexico. Geochimica et Cosmochimica Acta 62, 3055-3075.
- Hospers, J (1965). Gravity field and

structure of the Niger Delta, Nigeria, West Africa: Geological Society of American Bulletin, v. 76, p. 407-422.

- Hosper, J (1971). The geology of the Niger Delta area, in the Geology of the East Atlantic continental margin, Great Britain, Institute of Geological Science, Report, 70(16), 121-141
- Ittekkot, V (1988). Global trends in the nature of organic matter in river suspensions. Nature, 332, 436-438.
- Kandasamy, S, and Nath, BN (2016). Perspectiveson the Terrestrial Organic Matter Transport and Burial along the Land-Deep Sea Continuum: Caveats in Our Understanding of Biogeochemical Processes and Future Needs, *marine Science*. doi: 10.3389/fmars.2016.00259
- Kaplan, A, Lusser, CU, and Norton, IO (1994). Tectonic map of the world, panel 10: Tulsa, American Association of Petroleum Geologists, scale 1:10,000,000.
- Keil, RG, Tsamakis, E, Giddings, JC, and Hedges, JI (1998). Biochemical distributions (amino acids, neutral sugars, and lignin phenols) among sizeclasses of modern marine sediments from the Washington coast. Geochimica et Cosmochimica Acta 62, 1347-1364.
- Klett, TR, Ahlbrandt, TS, Schmoker, JW, and Dolton, JL (1997). Ranking of the world's oil and gas provinces by known petroleum volumes: U.S. Geological Survey Open-file Report-97-463, CD-ROM.
- Kruise, HR, and Idiagbor, A (1994).Stratigraphic traps in the Eastern NigerDelta: Innovatory and concepts. Nig.Assoc. Petrol. Explo. Bull., 9, 76-85.
- Kulke, H (1995). Nigeria, in, Kulke, H., ed., Regional Petroleum Geology of the World. Part II: Africa, America,

Uzoegbu, M.U.: Evidence of Terrestrial Organic Carbon Inputs on Niger Delta Sea Shelf

Australia and Antarctica: Berlin, Gebrüder Borntraeger, p. 143-172.

- Kuptsov, VM, and Lisitsin, AP (1996). Radiocarbon of Quaternary along shore and bottom deposits of the Lena and the Laptev Sea sediments. Marine Chemistry 53, 301-311.
- Mantoura, RFC, Martin, J-M, and Wollast, R (1991). Introduction. In: Mantoura, R.F.C., Martin, J.-M., Wollast, R. (Eds.), Ocean Margin Processes in Global Change. John Wiley & Sons, Chichester, England, pp. 1-3.
- Mayer, LM (1994a). Surface area control of organic carbon accumulation in continental shelf sediments. Geochimica et Cosmochimica Acta 58, 1271-1284.
- Mayer, LM (1994b). Relationships between mineral surfaces and organic carbon concentrations in soils and sediments. Chemical Geology, 114, 347-363.
- Mayer, LM, Schick, LL, Allison, MA, Ruttenberg, KC, and Bentley, BJ (2007). Marine vs. terrigenous organic matter in Louisiana coastal sediments: The uses of bromine:organic carbon ratios, Marine Chemistry 107 244–254.
- McConnaughey, T, and McRoy, CP (1979a). Food-web structure and the fractionation of carbon isotopes in the Bering Sea. Marine Biology 53, 257-262.
- McConnaughey, T, and McRoy, CP (1979b). ¹³C label identifies eelgrass (Zostera marina) carbon in an Alaskan estuarine food web. Marine Biology 53, 263-269.
- Meybeck, M (1982). Carbon, nitrogen, and phosphorus transport by world rivers. American Journal of Science 282, 401-450.
- Merki, PJ (1972). Structural geology of the Cenozoic Niger Delta: 1st Conference

on African Geology Proceedings, Ibadan University Press, 635-646.

- Michele, LWT, Ronald, RC, and Michael, EB (1999). The Niger Delta Petroleum System: Niger Delta Province, Nigeria, Cameroon, and Equatorial Guinea, Africa. USGS Open file report., 5.
- Milliman, JD (1991). Flux and fate of fluvial sediment and water in coastal seas. In: Mantoura, R.F.C., Martin, J.-M., Wollast, R. (Eds.), Ocean Margin Processes in Global Change. John Wiley & Sons, Chichester, England, pp. 69-89.
- Omontese, OS, Imasuen, IO, Uzoegbu, MU, Lucas, FD, and Omorogieva, MO (2019). Biomarker Geochemistry of Nkporo Shale from Ndi-Owerre in the Afikpo Basin, Southeast Nigeria. International Journal of Geology and Mining, 2019, Vol. 5(2), pp. 281-286.
- Petroconsultants (1996). Petroleum exploration and production database: Houston, Texas, Petroconsultants, Inc., [database available from Petroconsultants, Inc., P.O. Box 740619, Houston, TX 77274-0619].
- Pfirman, SL, KoÈ geler, J, and Anselme, B (1995). Coastal environments of the western Kara and eastern Barents Seas. Deep-Sea Research II 42, 1391-1412.
- Prahl, FG (1985). Chemical evidence of differential particle dispersal in the southern Washington coastal environment. Geochimica et Cosmochimica Acta 49, 2533-2539.
- Prahl, FG, and Carpenter, R (1983). Polycyclic aromatic hydrocarbon (PAH)-phase associations in Washington coastal sediment. Geochimica et Cosmochimica Acta 47, 1013-1023.
- Prahl, FG, Ertel, JR, GonÄ i, MA, Sparrow, MA, and Eversmeyer, B (1994). Terrestrial organic carbon

contributions to sediments on the Washington margin. Geochimica et Cosmochimica Acta 58, 3035-3048.

- Orife, JM, and Avbovbo, A (1982). Stratigraphic and unconformity traps in the Niger Delta, *in* T. Halbouty, ed., the deliberate search for subtle trap: Am. Assoc. Petrol. Geol. Memoir, 32, 251-265.
- Ruttenberg, KC, and GonÄ i, MA (1997). Phosphorous distribution, C:N:P ratios, and d13Coc in arctic, temperate, and tropical coastal sediments: tools for characterizing bulk sedimentary organic matter. Marine Geology 139, 123-145
- Sackett, WM, Eckelmann, WR, Bender, ML, and Be, AWH (1965). Temperature dependence of carbon isotope composition in marine plankton and sediments. Science 148, 235-237.
- Schubert, CJ, and Stein, R (1996). Deposition of organic carbon in Arctic Ocean sediments: terrigenous supply vs marine productivity. Organic Geochemistry 24, 421-436.
- Shaw, DG, McIntosh, DJ, and Smith, ER (1979). Arene and alkane hydrocarbons in nearshore Beaufort Sea sediments. Estuarine and Coastal Marine Science 9, 435-449.
- Short, KC, and Stauble, AJ (1967). Outline of Geology of the Niger delta. Am. Assoc. Petrol. Geol. Bull., 51, 761-779.
- Showers, WJ, and Angle, DG (1986). Stable isotopic characterization of organic carbon accumulation on the Amazon continental shelf. Continental Shelf Research 6, 227-244.
- Steinhauer, MS, and Boehm, PD (1992). The composition and distribution of saturated and aromatic hydrocarbons in nearshore sediments, river sediments, and coastal peat of the Alaskan

- Beaufort Sea: implications for detecting anthropogenic hydrocarbon inputs. Marine Environmental Research 33, 223-253.
- Szczepańska, A, Zaborska1, A, Maciejewska, A, Kuliński, K, and Pempkowiak, J (2012). Distribution and Origin of Organic Matter in the Baltic Sea Sediments dated with 210Pb and 137Cs, Geochronometria 39(1) 2012: 1-9. doi: 10.2478/s13386-011-0058-x
- Uzoegbu MU, Oghonyon R, and Ugwueze CU (2019). Distribution of Possible Fatty Acids and Alkanones in some Thermally Immature Nigerian Coals. International Research Journal of Chemistry and Chemical Sciences, Vol. 6(1), pp. 103-110.
- Uzoegbu, MU, Ikwuagwu, CS, Agbo, CC, and Amoke, AI (2018). Determination of Source and Depositional Environment of Organic Matter on Coals from the Anambra Basin through Biomarker Polycyclic Aromatic Hydrocarbons. International Journal of Research Publication, 2018, Vol.5(2), http://ijrp.org/paper_detail/169, DOI: 1005252018168.
- Weber, KJ (1971). Sedimentological aspect of oil fielding the Niger Delta. Geol. Minjbouw, 50, 559-576.
- Weber, KJ, and Daukoru, ED (1975). Petroleum Geology of the Niger Delta. *Tokyo*, 9th World Petroleum Congress Proceedings, 2, 209-221.
- Weber, KJ, Mandi, J, Pilaar, WF, Lehner, E, and Precious, RG (1978). The role of faults in hydrocarbon migration and trapping in Nigeria growth fault structures. 10th Annual Offshore Technology Conference Proceedings, 4, 2643-2653.
- Wong, WW, and Sackett, WM (1978). Fractionation of stable carbon isotopes

Uzoegbu, M.U.: Evidence of Terrestrial Organic Carbon Inputs on Niger Delta Sea Shelf

by marine phytoplankton. Geochimica et Cosmochimica Acta 42, 1809-1815.

- Wu, Y, Zhu, K, Zhang, J, Müller, M, Jiang, S. Mujahid, A. Fakharuddin, M. Muhamad, E, and Sia, AS (2019). Distribution and degradation of terrestrial organic matter in the sediments of peat-draining rivers, Sarawak, Malaysian Borneo, review for journal Biogeosciences, https://doi.org/10.5194/bg-2019-94
- Yunker, MB, Macdonald, RW, Fowler, BR, Cretney, WJ, and Dallimore, SR, McLaughlin, FA (1991). Geochemistry and fluxes of hydrocarbons to the Beaufort Sea shelf: a multivariate comparison of ⁻uvial inputs and coastal erosion of peat using principal component analysis. Geochimica et Cosmochimica Acta 55, 255-273.
- Yunker, MB, Macdonald, RW, Cretney, WJ, Fowler, BR, and McLaughlin, FA (1993). Alkane, terpene, and polycyclic aromatic hydrocarbon geochemistry of the Mackenzie River and Mackenzie shelf: riverine contributions to Beaufort Sea coastal

sediment. Geochimica et Cosmochimica Acta 57, 3041-3061.

- Yunker, MB, Snowdon, LR, Macdonald, RW, Smith, JN, Fowler, MG, Skibo, DN, McLaughlin, FA. Danyushevskaya, AI, Petrova, VI, and Ivanov, GI (1996). Polycyclic aromatic hydrocarbon composition and potential sources for sediment samples from the Beaufort and **Barents** Seas. Environmental Science and Technology 30, 1310-1320.
- Zaghden, H, Tedetti, M, Sayadi, S, Serbaji, MM, and Elleuch, B (2017). Origin and distribution of hydrocarbons and organic matter in the surficial sediments of the Sfax-Kerkennah channel (Tunisia. Southern Mediterranean Sea). Marine Pollution Bulletin, Elsevier, 117 (1-2), pp. 414 -428. .10.1016/j.marpolbul. 2017.02.007. hal-01622004.
- Zhang, H, Xing L, and Zhao M, (2017).
 Origins of Terrestrial Organic Matter in Surface Sediments of the East China Sea Shelf. J. Ocean Univ. China, 16 (5): 793-802, DOI 10.1007/s11802-017-3216-9