# Environmental variables and benthic macroinvertebrates of Temidire Stream associated with an oil depot, Ibadan, southwest Nigeria

## Ayoade, A. A.<sup>1</sup>\* and Adoh, D. S.<sup>2</sup>

<sup>1</sup>Hydrobiology and Fisheries Unit, Department of Zoology, University of Ibadan, Oyo State Nigeria <sup>2</sup>Ecology and Environmental Biology Unit, Department of Zoology, University of Ibadan, Oyo State, Nigeria \*Corresponding Author's email: kenpeadobece@gmail.com

## Abstract

Streams are often recipients of pollution from agricultural, domestic and industrial sources though they are important sources of water supply and habitats of several aquatic species. Regular monitoring is required to protect this fragile but important ecosystem. Therefore, some physico-chemical parameters and macroinvertebrate assemblages of Temidire Stream, a perennial stream that flows through the Nigeria National Petroleum Corporation (NNPC) depot and Temidire community in Apata, Ibadan metropolis were investigated in order to determine the pollution status of the water and sediment and its impact on the biological community. Water and sediment samples were collected from five stations in the stream and from an adjacent stream monthly between August, 2019 and January, 2020 for physico-chemical parameter and benthic macroinvertebrate analyses. Dissolved oxygen, conductivity and total dissolved solids (TDS), and pH were determined in situ using EXTECH EC400 and C933 pH meters, respectively. Heavy metals were determined by atomic absorption spectrophotometry. Benthic macroinvertebrates were collected by kick sampling method. The results showed that TDS and conductivity of station 1 differed significantly from the other stations (p < 0.05). The concentrations of Pb, Ni and Cd exceeded the recommended levels for surface water and Pb and Cd in water and sediment correlated mostly with PC 1. The average Igeo class for the heavy metals in all the stations was >2 indicating uncontaminated to moderately/heavily contaminated sediment. Ninety-six (96) individuals of macroinvertebrates from seven families and six orders were encountered and aquatic insects were dominant (75%). Taxa richness (0-0.82) and diversity (0-0.59) were lower in all the stations compared to the control site. Exceedance of WHO limits by some heavy metals and paucity of macroinvertebrates, especially pollution-sensitive species in the stream suggests that it is polluted. Regular monitoring of the stream is advocated to minimize pollution.

Keywords: Benthic macroinvertebrates, heavy metals, petroleum products depot, sediment, surface water.

Received: 6 April, 2022 Revised: 9 August, 2022 Accepted: 30 August, 2022

## Introduction

Oil is known as "the blood of industry" and is the world's most important power fuel and chemical raw material (Zhou et al 2006). Because petroleum products are flammable, there is need of extreme attention in their storage and transportation (Zhou et al 2006). Oil transfer depot is an important node for loading, unloading, transporting and temporary storage of petroleum products, which plays a connecting role between different modes of transportation (Shen and Mu 2018). Oil and petroleum product storage facilities are direct sources of environmental pollution (Gayrabekov et al 2020). In the process of "large" and "small" tank breathing and vapor evaporation, atmospheric air pollution occurs (Gayrabekov et al 2020). Pollution of soil, ground, surface and groundwater is mainly associated with sewage, storm and meltwater containing petroleum products formed by leaks from processing facilities (Gayrabekov et al 2020). Leaks of petroleum products

lead to large losses, therefore, oil depots that store petroleum products, based on the sanitary standards of industrial process engineering, can be attributed to the first harm class to the environment (Yakovlev 1987).

Nigeria has been exploring and exploiting crude oil for decades and the consequences of the oil- producing and processing have become highly problematic in the onshore and offshore installations (Uzoekwe and Ogbosanine 2011). The Nigeria National Petroleum Corporation (NNPC) is vested with the exclusive responsibility for upstream and downstream development, which entails exploiting, refining, and marketing Nigeria's crude oil.

The NNPC has evolved different strategies for effective distribution of refined products to different parts of the country. Nigeria has 5000 kilometres of pipeline network, twenty-one (21) storage depots and nine LPG depots (NNPC 2020). The NNPC depot that is located in Apata, Ido Local government area of Oyo State supplies refined petroleum products to consumers in Oyo State



http://dx.doi.org/10.4314/tzool.v20i1.8

© *The Zoologist*, 20. 61-71 October 2022, ISSN 1596 972X. Zoological Society of Nigeria (ZSN) and some other southwestern states in Nigeria (Adewuyi and Olowu 2012). This depot located in the outskirt of Ibadan is now surrounded by residential estates due to increase in population and urbanization. (Adewuyi and Olowu 2012) showed that the level of total petroleum hydrocarbon, oil, grease, Pb, Cr, Ni, Cu, Cd and Zn in surface and ground water around the NNPC depot were above the World Health Organization (WHO) and National Environmental Standards and Regulations Enforcement Agency (NESREA) recommended This permissible limits. could pose serious, environmental and health hazard.

The proper balance of physical, chemical, and biological properties of water in streams, ponds, lakes and reservoirs is an essential ingredient for successful production of all forms of aquatic life (Mustapha 2005; Ayoade *et al* 2006; Idowu *et al* 2013; Abednego and Ayoade 2016). However, declining water quality due to environmental perturbations threatens the stability of the biotic integrity and therefore hinders the ecosystem services and functions of aquatic ecosystems (Anene 2005; Olanrewaju *et al* 2017).

Heavy metals are toxic, carcinogenic, and could be bioaccumulated in tissues of aquatic organisms and at toxic levels could damage cells and organs (Erasmus *et al* 2020). Furthermore, these metals could be transferred and biomagnified through the food chain to higher trophic levels (Erasmus *et al* 2020). Mercury, Pb, and Cd are comparatively the most toxic heavy metals and are non-degradable naturally (Dewi *et al* 2015).

Benthic macroinvertebrates are potential bioindicators of water quality as they provide the clear picture of past and present health conditions of aquatic bodies (Mir et al 2021). The ubiquitous distribution, life cycle of considerable duration, high accumulating capacity and sedentary nature of benthic macroinvertebrates make them a great tool in assessing the health condition of aquatic ecosystems (Mir et al 2021). The aim of this study is to examine the effect of the effluents from the NNPC oil depot in Apata on the physico-chemical parameters and benthic macroinvertebrates of Temidire Stream.

#### Materials and methods

#### Study area

Temidire Stream is a perennial stream, which flows through the NNPC oil depot (latitude 07°23'26.9' N and longitude 03°49'02.3' E) located at Apata, Ido Local Government Area of Ibadan, Oyo State, southwestern Nigeria (Figure 1). The stream flows through the depot and then through the Temidire community (which is a residential area) to join the Odo Ona stream. Temidire stream also receives water from other tributary streams within the community. The climate of the area is characterized by rainy (April-October) and dry (November-March) seasons (Odekunle 2004). For this research, five sampling stations (Figure 1) were selected along the stream outside the depot.

#### Sampling stations

Station 1 is along the tributary stream, which is adjacent to the Temidire stream. The station's grid coordinates are latitude 007°23'26.05812"N and longitude 03°49'52.1238"E. This point station serves as a putative reference point to all the other sampling points because effluents from the depot does not flow there. It is a shallow stream used as a dumping ground for wastes coming from residential homes. Station 2 is along the Temidire stream (latitude 007°23'43.45692"N and longitude 03 °49'27.99552"E). The location is surrounded with vegetation and there is a nearby solid waste dumping ground. Station 3 (007°23'42.33012"N and longitude 03°49 25'.536"E is about 1km upstream of station 2 immediately after the wooden non-motorable bridge. The location is surrounded by trees at the bank and substratum is sandy. Station 4 (latitude 007°23' 40.98588 "N and longitude 03°49' 20.02188"'E) is about 1km upstream of station 3. The sampling area is surrounded by trees with clear water, poultry cages are located close to this station. Station 5 is located upstream at the point of discharge from the depot just behind the fence of the NNPC depot. The station's grid coordinates are latitude 007°23'39.01812"N and longitude 03 °49'15.7788" E.

#### Water sampling and analysis

Water samples were collected and analysed monthly from August, 2019 to January, 2020 at each station. *Insitu* measurements of the surface water temperature with mercury-in-glass thermometer, pH with portable pH meter (Consort C933), and dissolved oxygen (DO), conductivity, and total dissolved solids (TDS) with electrochemical meter (EXTECH EC400) were done at the study stations.

Water samples were collected in three replicates from each site in 200ml sterilised plastic bottles. These bottles were taken to the laboratory in an ice-packed cooler box for further analyses. Surface water samples were analysed for heavy metals (Pb, Ni, Mn, Cd, and Cu) following the methods of APHA (2012). The heavy metals in water were quantified using atomic absorption spectrometry after sample acid digestion.

#### Sediment analysis

Three replicates of sediment samples were collected monthly from each sampling station using the sediment hand sampler (0.1m diameter). These samples were thoroughly mixed to form integrated samples. The integrated samples were placed in sterilized polyethylene bags and transported to the laboratory. At the laboratory, sediment samples were air-dried at room temperature and brought to a relatively homogenous state by thorough mixing. The samples were then passed through a 0.5mm

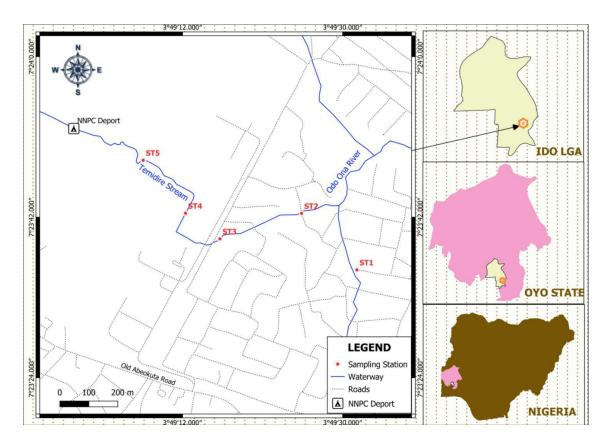


Figure 1. Map showing Temidire Stream and the sampled stations with insert of maps of Ido LGA, Oyo State and Nigeria

sieve to extract fine particles (Salomons and Forstner 1980; Herr and Gray 1997). The samples were oven-dried at 65°C for 48 hours, digested and the heavy metals (Pb, Ni, Mn, Cd, and Cu) concentrations were analysed using atomic absorption spectrometry (APHA 2012).

Geoaccumulation index was calculated using the formula proposed by Müller (1969) as follows:

Igeo =  $\log 2 Cn/1.5Bn$ 

Where, Cn = measured concentration of heavy metal in sediments, Bn = geochemical background concentration of the metal (n) in the Earth's crust.

According to Turekian and Wedepohl (1961), 1.5 = background matrix correction due to terrigenous effect. There are seven classes of geo-accumulation index ranging from 0-6 (background concentration to extremely contaminated): less than zero, < 0 (Class 0) is background concentration, 0-1 (Class 1) is uncontaminated to moderately contaminated , 1-2 (Class 2) is moderately contaminated, 2-3 (Class 3) is moderately to heavily contaminated, 3-4 (Class 4) is heavily contaminated, 4-5 (Class 5) is heavily to extremely contaminated, 5-6 (Class 6) is extremely contaminated reported by Shafie *et al* (2013).

Benthic macroinvertebrate sampling and identification Benthic macroinvertebrates were collected along with benthic samples from the five sample stations with the use of a standard dip-net of mesh size  $500\mu$ m, using a kick sampling method (Victor and Onomivbori 1996). The sampling time was for 10 minutes at each station per sampling visit. Samples were washed in a 500mm mesh sieve and benthic macroinvertebrates were sorted and fixed in 70% ethanol. In the laboratory, macroinvertebrates were identified using various taxonomic keys (Pennak 1978; Egborge 1995) and enumerated.

#### Statistical analysis

The results of the analysis were summarized using descriptive statistics and presented as means and standard deviations. Duncan multiple comparison of means was used to measure similarities of physicochemical parameters between sampling stations after analysis of variance (ANOVA). Principal component analysis (PCA) was applied to normalized data to assess associations between variables. Analysis of variance and PCA were performed using statistical package for Social Sciences (SPSS) version 20 and R-statistics (R core Team, 2017). Taxa richness (Margalef 1949), diversity (Shannon and Weaver 1949) and evenness (Pielou 1966) indices were calculated using the computer BASIC program SP DIVERS (Ludwig and Reynolds 1988).

## Results

#### Physicochemical parameters of water

Total dissolved solids and conductivity were significantly higher at station 1 than the other stations (p<0.05). The pH of the stream was acidic to neutral and highest at

stations 5 and 4 (Table 1). The other variables (DO and temperature) did not vary significantly between stations (p>0.05).

Heavy metals in the surface water and sediment Surface Water

The mean concentration of Pb was highest in station  $1(0.56\pm0.16\text{mg/l})$  and least in station 2  $(0.14\pm0.02)$  as shown in Table 2. Nickel concentration was highest in station 4  $(0.22\pm0.01\text{mg/l})$  and least in station 2  $(0.13\pm0.04)$ . Cadmium had the lowest mean value in station 1  $(0.22\pm0.02\text{mg/l})$  and the highest value in station 5  $(0.43\pm0.39)$ . Wide variation occurred in the Mn concentration in the study area. The least mean value of Mn was detected in station 1  $(0.372\pm0.16\text{mg/l})$  and the highest in station 5  $(1.678\pm0.58 \text{ mg/l})$ . Station 5 had the highest mean value  $(0.292\pm0.176 \text{ mg/l})$  for Cu, while station 1 recorded the least value  $(0.102\pm0.09\text{mg/l})$ 

(Table 2). Lead, nickel and cadmium exceeded the WHO and NESEREA permissible limits in all the stations.

#### Sediments

The highest mean concentration (mg/g) of Pb in the sediment was in station 1 (24.98±7.74) and the lowest in station 4 (14.68±3.54). Station 3 had the highest Ni concentration (14.32±5.82). The highest concentration (mg/g) of Cd, Mn and Cu occurred in stations 4 (1.52±0.67), 2 (427.12±158.11) and 5 (15.82±15.94), respectively. Copper concentration in station 5 differed from other stations (p<0.05).

The geoaccumulation index showed that with respect to most metals analysed except Cd, the stations were moderately polluted (Table 4). However, Cd Igeo values showed that station 4 was moderately/heavily contaminated.

	Table 1: Spatial Varia	ation in the mean physicochemical	l parameters (range) of	Temidire Stream, Ibadan, Nigeria
--	------------------------	-----------------------------------	-------------------------	----------------------------------

Parameters	Station 1	Station 2	Station 3	Station 4	Station 5	NESREA (2011)
Total	592.20±12.36 <sup>b</sup>	368.00±50.75 <sup>a</sup>	377.00±64.13 <sup>a</sup>	$367.60 \pm 73.63^{a}$	396.20±88.99 <sup>a</sup>	<1000
Dissolved Solids (mg/l)	(56–630)	(240–495)	(242–560)	(212–609)	(221–667)	
рН	6.65±0.08 <sup>a</sup> (6.3–6.8)	5.98±0.55 <sup>a</sup> (3.8–6.8)	6.68±0.17 <sup>a</sup> (6.3–7.3)	6.74±0.13 <sup>a</sup> (6.4–7.2)	6.74±0.18 <sup>a</sup> (6.4–7.4)	6.5-8.5
Dissolved Oxygen (mg/l)	$4.40\pm0.39^{a}$ (3.3 - 5.5)	4.26±0.62 <sup>a</sup> (3.0–6.1)	4.26±0.92 <sup>a</sup> (2.5–6.6)	4.16±1.12 <sup>a</sup> (2.2–7.0)	4.30±1.11 <sup>a</sup> (2.4–7.4)	≥5
Temperature (°C)	26.10±0.58 <sup>a</sup> (24–27.3)	26.46±0.72 <sup>a</sup> (24–28.4)	26.88±0.72 <sup>a</sup> (24.4–28.4)	26.78±0.656 <sup>a</sup> (24. 6–27.7)	27.22±0.80 <sup>a</sup> (24.5–29.2)	20-30
Conductivity (µS/cm)	813.00±24.18 <sup>b</sup> (760–883)	495.20±58.53ª (347–657)	540.4±92.43 <sup>a</sup> (345–805)	526.80±102.45 <sup>a</sup> (346–866)	556.00±124.98 <sup>ab</sup> (310–940)	≤1000

Means with the same superscripts across rows are not significantly different (p<0.05); NESREA: National Environmental Standards and Regulatory Enforcement Agency

Table 2: Spatial variation in the heavy metals of surface water of Temidire Stream, Ibadan, Nigeria

Metals (mg/l)	Station 1	Station 2	Station 3	Station 4	Station 5	WHO (2011)
						Limit (mg/l)
Lead	$0.59 \pm 0.16^{b}$	$0.14 \pm 0.02^{a}$	$0.36 \pm 0.15^{ab}$	$0.34 \pm 0.09^{ab}$	0.35±0.11 <sup>ab</sup>	0.01
Nickel	$0.14{\pm}0.05^{a}$	$0.13 \pm 0.04^{a}$	$0.15{\pm}0.03^{a}$	0.22±0.05 <sup>a</sup>	0.23±0.05 <sup>a</sup>	0.02
Cadmium	$0.22\pm0.01^{a}$	0.42±0.38 <sup>a</sup>	0.35±0.31 <sup>a</sup>	0.23±0.19 <sup>a</sup>	0.43±0.39 <sup>a</sup>	0.003
Manganese	$0.37{\pm}0.16^{a}$	$0.65 \pm 0.06$ a	0.91±0.26 ª	1.42±0.55 <sup>a</sup>	$1.68{\pm}0.58^{a}$	-
Copper	$0.10{\pm}0.08^{a}$	0.13±0.10 <sup>a</sup>	0.15±0.11 <sup>a</sup>	0.12±0.12 <sup>a</sup>	0.29±0.18 <sup>a</sup>	2.00

Means with the same superscripts are not significantly different across rows (p<0.05); WHO - World Health Organization.

Table 3: Spatial variation of heavy metals in sediment of Temidire Stream, Ibadan, Nigeria

parameters (mg/g)	station 1	station 2	station 3	station 4	station 5
lead	24.98±7.74 <sup>a</sup>	$16.98 \pm 4.16^{a}$	22.11±8.42 <sup>a</sup>	14.68±3.54 <sup>a</sup>	17.83±5.90 <sup>a</sup>
nickel	8.11±2.26 <sup>a</sup>	$10.32 \pm 3.69^{a}$	14.32±5.82 <sup>a</sup>	10.20± 0.79 <sup>a</sup>	3.44±1.57 <sup>a</sup>
cadmium	1.27±0.57 <sup>a</sup>	1.42±0.66 <sup>a</sup>	1.43±0.59 <sup>a</sup>	1.52±0.67 <sup>a</sup>	1.16±1.44 <sup>a</sup>
manganese	226.06±45.95 <sup>a</sup>	427.12±158.11 <sup>a</sup>	314.30±189.16 <sup>a</sup>	342.50±15 <sup>a</sup>	399.48±265 <sup>a</sup>
copper	3.17±1.09 <sup>a</sup>	4.77±2.89 <sup>a</sup>	4.59±3.45 <sup>a</sup>	5.65±2.53 <sup>a</sup>	15.82±15.94 <sup>b</sup>

Means with the same superscripts are not significantly different across rows (p<0.05)

-					-	
Station	Pb	Ni	Cd	Mn	Cu	Igeo
						Class
1	0.16	0.30	1.15	0.01	0.0	0-2
2	0.14	0.03	1.69	0.01	0.03	0-2
3	0.15	0.04	1.72	0.01	0.03	0-2
4	0.13	0.03	2.01	0.01	0.04	0->2
5	0.14	0.02	0.7	0.00	0.06	0-2
Mean	0.14	0.09	1.46	0.01	0.04	0-2
Bn	20	68	0.30	850	45	
Bn=Average	Shale,	Worle	d Geo	chemical	Back	ground

**Table 4:** Index of geoaccumulation (Igeo) values ofheavy metals in Temidire Stream, Ibadan, Nigeria

Bn=Average Shale, World Geochemical Background Concentration (Turekian and Wedepohl 1961)

#### Principal component analysis (PCA)

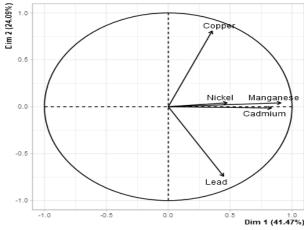
Principal components 1 and 2 accounted for 65.65% of heavy metals variation in the stream water (Table 5). Manganese and Cd were the main contributory metals to PC 1, while Cu and Pb were dominant contributors to PC 2 (Figure 2). The heavy metals varied spatially and temporally (Figure 3). An overlap in September, October and November among the sites indicated no significant difference in the heavy metals concentration in these months. The concentration of heavy metals across sites in January was different from other months (Figure 3). Principal components 1 and 2 accounted for 66.18% of the variation (Table 6) in macroinvertebrate-sediment relationship. Manganese and Pb were the main drivers of heavy metal contamination in sediment in PC 1.

Composition and distribution of benthic macroinvertebrates

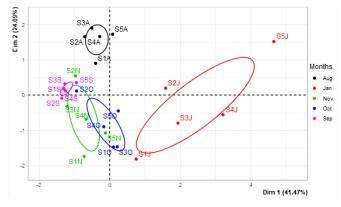
A total of 96 individuals distributed among seven taxa in seven families from six orders were observed (Table 6). Members of the Class Insecta constituted 71.4% of the taxa and 75% of the total individuals encountered in the study. Molluscans and crustaceans made up the rest of the fauna. The Order Odonata accounted for 5.2% (two individuals) of the macroinvertebrates collected and was encountered in Station 1 only. Hemiptera was represented by one family, Naucoridae and one taxon that constituted 13.5% of the macroinvertebrates population. Coleoptera was represented by two families, Dysticidae and Gyrinidae, represented by one taxon each. It was the order with the highest abundance as it contributed 53.1%

 Table 5:
 Eigenvalues, percentage variance and cumulative percentage variance explained by each principal components (PC) for surface water

P C	Eigenvalue	Percentage	Cumulative
		variance	percentage
			variance
1	2.07	41.47	41.47
2	1.20	24.09	65.56
3	0.89	17.80	83.36
4	0.57	11.36	94.72
5	0.26	5.28	100.00



**Figure 2.** The ordination diagram of principal components for heavy metals in surface water of Temidire Stream, Ibadan



**Figure 3.** The ordination diagram of principal components for spatial and temporal variations in heavy metals in surface water of Temidire Stream, Ibadan, Sampling locations: S1, S2, S3, S4 and S5, A, S, O, N and J: August, September, October, November and January, respectively

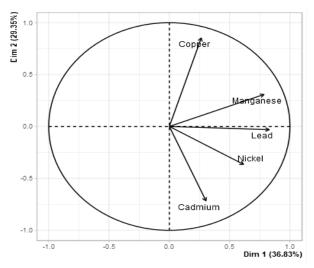
 
 Table 6:
 Eigenvalues, percentage variance and cumulative percentage variance explained by each principal component (PC) for sediment

PC	Eigenvalue	% variance	Cumulative % variance
1	1.84	36.83	36.83
2	1.47	29.35	66.18
3	0.83	16.50	82.69
4	0.56	11.23	93.92
5	0.30	6.08	100.00

(51 individuals) of the sampled macroinvertebrates (Figure 6). The two Coleopteran taxa were collected in Stations 1-3, while one taxon each was represented in Station 4 (*Gyrinus* sp.) and Station 5 (*Dystiscus dauricus*). *Gyrinus* sp. was the dominant taxon and it represented by 39.6% of the invertebrates collected. The Order Trichoptera had only one representative taxon, *Rhyacophilia* sp. in station 1. Molluscan was encountered only in Stations 1 and 2.

Abundance and diversity indices of benthic macroinvertebrates

The highest species abundance and richness was recorded in station 1 (78 and 7, respectively) and the least in Station 5. Station 1 had the highest taxa richness ((1.66) and Station 5 (0) the least, Shannon-Weiner's index and evenness followed similar trend (Table 7).



**Figure 4**. The ordination diagram of principal components for heavy metals in sediment of Temidire Stream

#### Discussion

This study showed that the water quality of Timidire Stream was poor, with low dissolved oxygen level and high levels of heavy metals (Pb, Ni and Cd). This is probably due to influx of petroleum and domestic wastes from the NNPC depot and the surrounding residences. The surface water temperature of Temidire stream was within the range obtained in previous studies for African lotic systems and fell within the permissible limit of NESREA standard (Ayoade and Olusegun, 2012; Ogbuagu *et al* 2012). Dissolved oxygen, which is necessary for respiration was low in all stations being less than 3.5mg/l in some instances although the mean DO across the stations was within the permissible limit of NESREA (2011).

Lead, Cd and Ni concentrations in the water across all stations exceeded the WHO (2011) recommended limits for surface water. The source of the heavy metals in the stream may be attributed to the nature of catchment areas, petroleum effluents from the NNPC, municipal wastes from surrounding residential homes, and agricultural runoffs as previously suggested by Adewuyi and Olowu (2012). Lead and Cd are among the priority metals that are of great public health significance because of their high degree of toxicity. They are systemic toxicants that are known to induce multiple organ damage, even at lower levels of exposure (Muhammad *et al* 2020). Manganese was also identified as a priority contaminant in the stream, exposure to elevated Mn levels through drinking water may lead to numerous adverse health effects (Frisbie *et al* 2012; Oulhote 2014; Schaefer *et al* 2020).

High values of heavy metals observed in the sediments could be due to deposition from surface water. These could have accumulated over time via complex physical and chemical absorption and dissolution pathway depending on the physico-chemical state of the surface water (Huang *et al* 2014; Bing *et al* 2016). The heavy metals in the sediment however, could be resuspended in surface water during turbulence or enter the food chain via feeding pathway by benthic organism or benthic feeding pelagic organisms (Davutluoglu *et al* 2011).

The average Igeo class for the sediments in all the stations was 0->2 indicating uncontaminated to moderately/heavily contaminated levels (Müller 1969). The Igeo values give the advantage of not aggregating all the pollutants into one value and therefore treating each heavy metal independently, giving a good picture of the extent of individual heavy metal pollution (Shafie *et al* 2013). Thus, heavy metal contamination of the Temidire stream during this study was mostly due to Cd and Pb.

In running waters, most macroinvertebrate taxa are benthic and spend their entire life on the sediment, making them potential bioindicators of sediment quality where heavy-metal pollutions are identified or suspected (Santoro *et al* 2009; Pallottini *et al* 2015). The seven benthic macroinvertebrates taxa encountered in Temidire stream were relatively low compared to those that have been reported in some polluted tropical streams in different parts of Nigeria (Adakole and Annune 2003; Arimoro and Keke 2016). The paucity of species and the dominance by few species in our study could due to poor water quality leading to the survival of few tolerant species. We also observed that the abundance of macroinvertebrates increased spatially from station 5 to station 1.

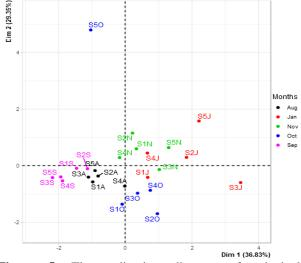


Figure 5. The ordination diagram of principal components for spatial and temporal variations in heavy metals in sediment of Temidire Stream (Sampling locations: S1, S2, S3, S4 and S5; A, S, O, N and J: August, September, October, November and January, respectively)

Taxa/Station	1	2	3	4	5	Total
ARTHROPODA	55	10	4	2	1	72
Class Insecta						
Order Odonata						
Family Aeshnidae						
Anax junius	5 -	-	-	-		
Order Hemiptera						
Family Naucoridae						
Pelocoris femoratus	13 -	-	-	-		
Order Coleoptera						
Family Dysticidae						
Dystiscus dauricus	8	3	1 -		1	
Family Gyrinidae						
<i>Gyrinus</i> sp.	26	7	3	2 -		
Order Trichoptera						
Family Rhyacophilidae						
Rhyacophilia sp.	3 -	-	-	-		
MOLLUSCA	9	1 -	-	-		10
Class Gastropoda						
Order Hygrophila						
Family Physidae						
Aplexa waterloti	9	1 -	-	-		
ANNELIDA	14	-	-	-		14
Class Clitellata						
Order Haplotaxida						
Family Haplotaxidae						
Haplotaxis sp.	14 -	-	-	-		
Total no. of taxa/species	7	3	2	1	1	
Total no of Individuals	78	11	4	2	1	96

Table 6: Composition, abundance and distribution of macroinvertebrates in Temidire Stream, Ibadan

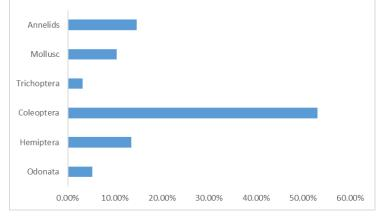


Figure 6. Percentage Abundance of major groups of macroinvertebrates in Temidire Stream

Table 7: Spatial variation in diversity indices of benthic macroinvertebrates of Temidire Stream

Diversity Indices	Station 1	Station 2	Station 3	Station 4	Station 5
No. of taxa/species (S)	7.00	3.00	2.00	1.00	1.00
No. of individuals (N)	78.00	11.00	4.00	2.00	1.00
Taxa richness (d) (Margalef's Index)	1.66	0.52	0.29	0.82	0.00
Shannon diversity (H)	1.44	0.33	0.01	0.59	0.00
Evenness index (E)	0.93	0.37	0.02	0	0.00

This is similar to the findings of Vinson *et al* (2008) that reported that the abundance of living aquatic macroinvertebrates increased along the gradient from a site of severe oil deposit to a site to low oil deposition in Gabon. Land use influences water quality along a river and often the distribution of macroinvertebrate communities (Sponseller *et al* 2001; Moore *et al* 2005).

Arthropoda, especially Dystiscus dauricus and Gyrinus sp. were the dominant macroinvertebrate group in Temidire stream. Similarly, Chukwu and Nwachukwu (2005) also reported their dominance in three first order streams impacted by refined petroleum spills in South West Nigeria. Furthermore, Imoobe (2008) and Arimoro et al (2015) reported the dominance of aquatic insects in Ologe Lagoon and a southern Nigeria stream. The dominance could be attributed to the capacity of these species of beetle to renew their oxygen supply directly from the atmosphere, so they can survive in water with poor oxygen (Merrit and Cummins 1996). According to Liao et al (2020), urbanisation does not reduce the capacity of ponds to support dytiscids, as the number of individuals was unchanged although some species respond negatively to urbanisation. Beetles on the whole are not unusually sensitive to water pollution compared to many other aquatic species. Some, however, are found only in clean, well-oxygenated habitats (Thorps and Rogers 2011). Arimoro and Keke (2016) also associated the abundance of these organisms in Gbako River to clean water conditions. The absence/low relative abundance of the Ephemeroptera-Trichoptera-Plecoptera taxa in all the stations suggested stressed environmental condition of the Temidire stream during the period of study. Generally, the indices and taxon/species richness were low for all the stations compared with Shannon-Wiener diversity (H) values (1.97-2.63), and evenness (E) values (0.357-0.60), obtained in Edion and Omodo Rivers in derived savannah wetlands in southern Nigeria (Olomukoro and Dirisu 2014).

Higher macroinvertebrate richness (4.14-5.85), Shannon-Wiener diversity (2.30-2.88) and evenness (0.50-0.63) were also recorded in Gbako River, Niger State (Arimoro and Keke, 2017). The low Shannon-Wiener, Margalef's and evenness indices recorded in the Temidire stream confirms the poor state of the aquatic health, which may be attributed to contamination by the heavy metals content of the effluents from the NNPC depot.

## Conclusion

The water quality and macroinvertebrate assemblage of Temidire Stream have been impacted by the effluents from the Oil depot. Therefore, there should be enforcement of standard environmental management regulations within the depot to protect the aquatic health and surrounding community.

## References

- Adakole, J. A. and Annue P. A. 2003. Benthic macroinvertebrates as indicators of environmental quality of an urban stream, Zaria, Northern Nigeria. *J. Aqua. Sci. 18*(2): 85-92.
- Ayoade, A. A. and Olusegun, O. A. 2012. Impacts of effluents on the limnology of a tropical river, Southwestern Nigeria. J. Appli. Sci. Environ. Manag. 16(2): 201-207.
- Adeniyi, A. A. and Afolabi, J. A. 2002. Determination of total petroleum hydrocarbons and heavy metals in the soil within the vicinity of facilities handling refined products in Lagos Metropolis. *Environ. Int.* 28: 79-82.
- Adewuyi, G. O. and Etchie, O. T. and Ademulegun, O. T. 2011. Determination of total petroleum hydrocarbons and heavy metals in surface water and sediment of Ubeji River, Warri, Nigeria. *Bioremed. Biodiver. Bioavai.* 5(1): 46-51.
- Adewuyi, G. O. and Olowu, R. A. 2012. Assessment of oil and grease, total petroleum hydrocarbons and some heavy metals in surface and groundwater within the vicinity of NNPC Oil Depot in Apata, Ibadan metropolis, Nigeria. *Int. J. Rec. Res. Asp.* 13(1): 166-174.
- Agbenin, J. O., Danko, M. and Welp, G. 2009. Soil and vegetable compositional relationships of eight potentially toxic metals in urban garden fields from northern Nigeria. J. Sci. Food. Agr. 89(1): 49-54.
- American Public Health Association (APHA). 2005. Standard methods for the examination of water and Wastewater Analysis, 21st Edition, American Water Works Association/Water Environment Federation, Washington D.C., 1220pp.
- Anene, A .2005. Condition factor of four cichlid species of a man-made lake in Imo State, South Eastern Nigeria. *Turk. J. Aqua. Sci.* 5: 43-47.
- Arimoro, F.O. Odume, N.O. Uhunoma, S. I. and Edegbene, A.O. 2015. Anthropogenic impact on water chemistry and benthic macroinvertebrate associated changes in a southern Nigeria stream. *Environ. Monit. Assess.* 187:1–14.
- Arimoro, F.O. and Keke, U.N. 2017. The intensity of human-induced impacts on the distribution and diversity of macroinvertebrates and water quality of Gbako River, North Central, Nigeria. *Energ. Ecol. Environ.* 2(2): 143–154.
- Ayoade, A. A., Fagade, S.O and Adebisi, A.A. 2006. Dynamic of limnological features of two man-made lakes relations to fish production. *Afr. J. Biotech. 5*(*10*): 1013-1021.
- Ayoade, A.A; and Olusegun, O.A. 2012. Impacts of effluents on the limnology of a tropical river, southwestern Nigeria. J. Appl. Sci. Env. Manag. 16 (2): 201-207.
- Bauernfeind, E. and Moog, O. 2000. Mayflies (Insecta: Ephemeroptera) and the assessment of

ecological Integrity: A methodological approach. *Hydrobiologia*. 422-423: 71-83.

- Bing, H.J., Zhou, J., Wu, Y.H., Wang, X.X., Sun, H.Y., and Li, R. 2016. Current state, sources, and potential risk of heavy metals in sediments of Three Gorges Reservoir, China. *Environ. Pollut.* 485: 485-496.
- Boyd, C.E. 1978. Water Quality in Ponds for Aquaculture. Auburn University, Agricultural. Experimental Station, Auburn: Alabama, 482pp.
- Cattell, R.B. and Jaspers J. 1967. A general plasmode (No. 30-10-5-2) for factor analytic exercises and research. *Mult. Behav. Res. Monogr.* 67: 1-212.
- Chukwu, L.O and Nwachukwu, S.C.U. 2005. Impact of refined petroleum spills on water quality, macroinvertebrate and microbial communities of a tropical aquatic environment. *J. Environ. Biol.* 26: 449-458.
- Davutluoglu, O.I., Seckin, G., Ersu, C.B., Yilmaz, T. and Sari, B. 2011: Heavy metal content and distribution in surface sediments of the Seyhan River, Turkey. J. Environ. Manag. 92: 2250–2259.
- Dewi, N.K., Purwanto, and Sunoko, H.R. 2015. Metallothionein in the fish liver as biomarker of cadmium (Cd) pollution in Kaligarang River Semarang. J. People Environ. 21(3):304-309.
- Egborge, A. B. M. 1995. Biodiversity of Aquatic Fauna in Nigeria. National Resources Conservation Council, Abuja, 173pp.
- Erasmus, J. H., Malherbe, H. W., Zimmermann, S., Lorenz, A.W., Nachev, M., Wepner, V., Sures, B and Smit, N.J. 2020. Metal accumulation in riverine macroinvertebrates from a platinum mining region. *Sci. Total Environ.* 703: https://doi/10.1016/j.scitotenv.2019.134738.
- Etchie, T. Etchie, A. and Adewuyi, G.O. 2011. Source identification of chemical contaminants in environmental media of a rural settlement. *Res. J. Env. Sci.* 5: 730-740. 10.3923/rjes.2011.730.740.
- Frisbie, S.H., Mitchell, E.J., Dustin H., Maynard, D.M. and Sarkar, B. 2012. World health organization discontinues its drinking-water guideline for Manganese. *Environ. Health Perspect 120*: 775-778.
- Garg, R.K., Saksena, D.N. and Rao, R.J. 2006. Assessment of Physicochemical Water Quality of Harsi Reservoir, District Gwalior, Madhya Pradesh. J. Ecophysio. Occupa. Health 6: 33-40.
- Gayrabekov, U.T., Kerimov, I.A. and Gagaeva, Z. 2020. Geoecological impact assessment of storage facilities of crude oil and refined products on the natural environment components (for example Grozny). *IOP Conf. Ser.: Earth Environ. Sci.* 579: 1-6.
- Hanna 2003: *Hanna General Catalog*. Hanna Instruments Inc. Woonsocket RI, Vol. 28, 788pp.

- Herr, C. and Gray, N.F. 1997. Sampling riverine sediments impacted by acid mine drainage: problems and solutions. *Env. Geol.* 29: 37-45.
- Huang, P., Li, T., Li, A., Yu, X., and Hu, N. 2014. Distribution, enrichment and sources of heavy metals in surface sediments of the North Yellow Sea. *Cont. Shelf Res.* 73: 1-13.
- Idowu, E.O., Ugwumba, A.A.A., and Edward, J. B. and Oso, J.A. 2013. Study of the seasonal variation in the physico-chemical parameters of a tropical reservoir. *Greener J. Physical Sci.* 3: 142-148.
- Imoobe, T.O.T. 2008. Variation in benthic macroinvertebrate assemblages in Ologe Lagoon, Nigeria. *Afr. J. Aquat. Sci.* 33: 45-50.
- Jaji, M.O., Bamgbose, O., Odukoya, O. O. and Arowolo, T. A. 2007. Water quality assessment of Ogun River, South West Nigeria. *Env. Monitor. Assess.* 133: 473-482.
- Kumar, S.P and Edward, J.K. 2009. Assessment of metal concentration in sediment cores of Manakudy estuary, South West of India. *Indian J. Mar. Sci.* 38(2): 235-248.
- Liao, W., Venn, S. and Niemelä, J. 2020. Environmental determinants of diving beetle assemblages (Coleoptera: Dytiscidae) in an urban landscape. *Biodivers. Conserv. 29*: 2343-2359.
- Ludwig, J.A. and Reynolds, J.F. 1988. Statistical ecology: a primer on methods and computing. Wiley/Interscience, New York, 862pp.
- Margalef, D.I. 1949. Diversidad, de species en las comunidales naturals. Publication Institute Biological Application. *Barcelona* 9: 5-27.
- Merritt, R.W. and Cummins, K.W. 1996. An introduction to the aquatic insects of North America (3rd ed.). Dubuque, J.O: Kendall-Hunt, 862pp.
- Moore, A.A. and Palmer, M.A. 2005. Invertebrate biodiversity in agricultural and urban headwater streams: implications for conservation and management. *Ecol. Appl.* 15:1169-117.
- Muhammad, S.A., Abubakar, S.I., Babashani, H., Asagbra, A.E. and Alhassan, A.J. 2020. Assessment of heavy metals concentration in crude oil contaminated water samples of three communities of Ikpokpo, Atanba, and Okpele-ama of Gbaramatu kingdom, along the Escravos River in Warri South West Local Government area of Delta state, Nigeria. Int. J. Environ. Pollut. Res. 8(3): 41-59
- Müller, G. 1969. Index of geoaccumulation in sediments of the Rhine river. J. Geo. 2(3): 108-118.
- Mustapha M.K, Omotosho J.S. 2005. An assessment of the physico-chemical properties of Moro Lake, Ilorin, Nigeria. *Afr. J. Appl. Zool. Environ. Biol.* 7: 73-77.
- Nigeria Environmental Standard and Regulatory Enforcement Agency (NESREA). 2011. Guidelines and standards for Environmental pollution control in Nigeria, Abuja, Nigeria. 12-28.

Nigerian National Petroleum Corporation (NNPC) 2020. Operators in the industry. https://www.nnpcgroup.com/NNPC-Business/Business-Information/Pages/Operators.aspx. Accessed on 24

August 2021. August 2021.

- NNPC 1999. Nigerian National Petroleum Corporation Archived Report. June 14th 1999, 16-18.
- Nubi, O.A. Osibanjo, O. and Nubi, A.T. 2011. Impact assessment of dumpsite leachate on the qualities of surface water and sediment of River Eku, Ona-Ara Local Government, Oyo State, Nigeria. *Sci. World. J.* 3(3):17-20.
- Odekunle, T.O. 2004. Rainfall and the length of growing season in Nigeria. *Inter. J. Climatol.* 24(4): 467-479.
- Ogbonna, D. and Ideriah, T. 2014. Effect of abattoir waste water on physico-chemical characteristics of soil and sediment in Southern Nigeria. *J. Sci. Res. 3*: 1612-1632.
- Ogbuagu, D. H., Ayoade, A. A. and Okoli, C.G 2012: Seasonal Variations in Physico-chemical Regime, Bacterioplankton and Mycoplankton of Imo River in Etche, Nigeria. *J. Micro. Biotech. Res.* 2 (2): 289-297.
- Olanrewaju A.N., Ajani E.K and Kareem O.K. 2017. Physico-Chemical status of Eleyele reservoir, Ibadan, Nigeria. J. Aquat. Res. Dev. 8: 512-520.
- Olomukoro, J.O, Dirisu, A.R. 2014. Macroinvertebrate Community and pollution tolerance index in Edion and Omodo Rivers in derived savannah wetlands in Southern Nigeria. *Jordan J. Biol. Sci.* 7(1): 19-24.
- Oulhote, Y., Mergler, D., Barbeau, B., Bellinger, D.C., Bouffard, T., Brodeur, M-È., Saint-Amour, D., Legrand, M., Sauvé, S., Bouchard, M.F. 2014. Neurobehavioral function in school-age children exposed to manganese in drinking water. *Environ. Health Perspect.* 122: 1343-1350.
- Pallottini, M., Goretti, E., Gaino, E., Selvaggi, R., Cappelletti, D. and Ce're'ghino, R. 2015. Invertebrate diversity in relation to chemical pollution in an Umbrian stream system (Italy). *C. R. Biol.* 338 (7): 511- 520.
- Pennak, R.W. 1978. Freshwater invertebrates of the United States (2nd ed.) John Wiley and Sons, New York, 803p.
- Pielou, E.C. 1966. The Measurement of Diversity in Different Type of Biological Collections. *J. Theor. Biol.* 13: 131-144.
- R Core Team 2017. R: A Language and Environment for Statistical Computing. https://www.R-project.org.
- Saien, J. and Shahrezaei F. 2012. Organic pollutants removal from petroleum refinery wastewater with Nano titania photocatalyst and UV light emission. *Int. J. Photoenergy*: 1-5. http//doi:10.1155/2012/703074.

- Salomons, W. and Forstner, U. 1980. Trace metal analysis in polluted sediments: II. Evaluation of environmental impact. *Environ. Techn. Letters* 1:506-517.
- Santoro, J.A., Blo, G. Mastrolitti, S. and Fagioli, F. 2009. Bioaccumulation of heavy metals by aquatic macroinvertebrates along the Basento River in the south of Italy. *Water Air Soil Pollut.* 201: 19–31.
- Schaefer M.V., Plaganas, M., Abernathy, M.J., Aiken, M.L., Garniwan, A., Lee, I., and Ying, S.C..2020. Manganese, Arsenic, and Carbonate interactions in model oxic groundwater systems. *Environ. Sci. Technol.* 54(17):10621-10629.
- Serjean, A.F. 2013. The ecology of great diving beetles (*Dytiscus* Spp.) in the Somerset Levels and Moors. A University of Sussex Dphil Thesis. http://Sro.Sussex.Ac.Uk/ 412pp. Accessed 5 November, 2020.
- Shafie, N.A., Aris, A.Z., Zakaria, M.P., Haris, H., Lim, W.Y. and Isa, N.M. 2013. Application of geoaccumulation index and enrichment factors on the assessment of heavy metal pollution in the sediments. J. Environ. Sci. Health. A Tox. Hazard Subst. Environ. Eng. 48(2): 182-90.
- Shannon, C E and Weaver, W. 1949. The mathematical theory of communication. University of Illinois, Press-Urbana, 117pp.
- Shen, Y. and Mu, D. 2018. Evaluation and optimazation of operation efficiency of oil transfer depot. AIP Conference Proceedings 2036(1): 1-9.
- Sikder, M.T., Kihara, Y., Yasuda, M., Mihara, Y., Tanaka, S., Odgerel, D., Mijiddorj, B., Syawal, S.M., Hosokawa, T., Saito, T., and Kurasaki, M. 2013. River water pollution in developed and developing countries: Judge and assessment of physicochemical and characteristics and selected dissolved metal concentration. *Clean-Soil Air Water 41(1)*: 60-68.
- Spacil, M., Rodgers, J., Castle, J., Murray-Gulde, C., Myers, J. E. 2011. Treatment of Selenium in simulated refinery effluent using a pilot-scale constructed wetland treatment system. *Water, Air, Soil Pollut. 221(1)*: 301-312.
- Sponseller, R.A., Benfield, E.F. and Valetti, H.M. 2001. Relationships between land use, spatial scale and stream macroinvertebrate communities. *Freshwater Biol.* 46: 1409-1424.
- Thorp, J.H., and Rogers, D.C. 2011. Field guide to freshwater invertebrates of North America Academic Press, New York, 304pp.
- Turekian, K.K and Wedepohl K.H. 1961. Distribution of the elements in some major units of the earth's crust. *Geol. Soc. Am. Bull.* 72(2): 175-192.
- Uzoekwe, S.A. and Oghosanine F.A.2011. The effect of refinery and petrochemical effluent on water quality of Ubeji Creek Waar, Southern Nigeria. *Ethiopian J. Env. Stud. Manag.* 4(2): 107-116.

- Victor R, Ogbeibu A.E. 1985. Macrobenthic invertebrates of a Nigerian stream flowing through farmland in Southern Nigeria. *Env. Pollut. Series A*, *Ecol. Biol.* 139(4): 337-349.
- Victor, R and Onomivbori, O. 1996 The effects of urban perturbations on the benthic macroinvertebrates of a southern Nigerian stream. In: F. Scheimer and K.T. Boland (eds). *Perspectives in Tropical Limnology*, SPB Academic Publishing, Amsterdam, 223-238.
- Vinson, M.R., Dinger, E.C., Kotynek, J. and Dethie, M. 2008. Effects of oil pollution on aquatic macroinvertebrate assemblages in Gabon wetlands. *Afr. J. Aquat. Sci.* 33(3): 261-268.
- World Health Organization (WHO). 2007. "Water for Pharmaceutical Use. In: Quality Assurance of Pharmaceuticals: A Compendium of Guidelines and Related Materials." (2nd ed.). World Health Organization, Geneva, Vol. 2, 170-187

- World Health Organization (WHO) 2011. *Guidelines for drinking-water quality* (4th ed.). Geneva, 541pp.
- Yakovlev, V.S. 1987. Storage of Petroleum Products. The Environmental Protection Problem (in Russian), Khimiya, Moscow, 151pp.
- Yang, S. and Dong M. 2018. Evaluation and optimization of operation efficiency of oil transfer depot. AIP Conference Proceedings 2036, 020009; https://doi.org/10.1063/1.5075649. Accessed 4 August 2020.
- Yared, K.K. and Tesfu, K. 2011: Application of principal component analysis in surface water quality monitoring In: *Principal Component Analysis-Engineering Applications*. P. Sanguansat (ed.) InTech Janeza Trdine, Rijeka, 83-100.
- Zhou, R Y., Zhong-Wen, L. and Hue-Yong P N. 2006. Analysis of Fire and Explosion and Fuzzy Dynamic Safety Assessment for Oil Depot Based on Mutation Theory [J]. *China Saf. Sci. J.* 6:97-11.

Citation: Ayoade, A. A. and Adoh, D. S. 2022. Environmental variables and benthic macroinvertebrates of Temidire stream associate with an oil depot, Ibadan, Southwest Nigeria. http://dx.doi.org/10.4314/tzool.v20i1.8



*The Zoologist, 20.* 61-71 October, 2022, ISSN 1596 972X. Zoological Society of Nigeria